PROPOSED AGGREGATE MINE ON PORTION OF THE REMAINING EXTENT OF PORTION 19 OF THE FARM ECOWA NO 102, ELLIOT, EASTERN CAPE PROVINCE

DRAFT BASIC ASSESSMENT REPORT



JULY 2024

DMRE REFERENCE NUMBER: EC 30/5/1/3/2/10853 MP

PREPARED FOR: Ecowa Quarry (Pty) Ltd Contact Person: Mr J Kaschula Cell: 078 448 9600 Email: umq.jason@mweb.co.za Postal Address: P.O. Box 44 Ugie 5470 PREPARED BY: Greenmined Environmental Auditor: Zoë Norval Tel: 021 851 2673 Cell: 072 759 9059 Fax: 086 546 0579 Postal Address: Suite 62 Private Bag x15 Somerset West 7129



EXECUTIVE SUMMARY

The Applicant, Ecowa Quarry (Pty) Ltd applied for environmental authorisation (EA) and a mining permit to mine stone aggregate/ gravel on the remaining extent of Portion 19 of farm Ecowa 102, Chris Hani District Municipality of the Eastern Cape Province.

The proposed mining footprint will be 4.9 ha and will be extending an existing quarry towards an undisturbed area of the farm. The mining method will make use of blasting in order to loosen the hard rock; the material will then be loaded and hauled to the crushing plant where it will be screened to various sized stockpiles. The aggregate will be stockpiled until it is transported from site using tipper trucks. All mining related activities will be contained within the approved mining permit boundaries.

The proposed project triggers listed activities in terms of the National Environmental Management Act, 1998 (Act 107 of 1998) and the Environmental Impact Assessment Regulations 2014 (as amended 2017) and therefore requires an environmental impact assessment (basic assessment process) that assess project specific environmental impacts and alternatives, consider public input, and propose mitigation measures, to ultimately culminate in an environmental management programme that informs the competent authority (Department of Mineral Resources and Energy) when considering the environmental authorisation. This report, the Draft Basic Assessment Report, forms part of the departmental requirements, and presents the first report of the EIA process.

Site Alternative 1 (Preferred and Only Site Alternative):

Site Alternative 1 (S1) (Preferred Alternative and only site alternative): The Applicant, applied for a 4.9 ha mining permit to mine stone aggregate/ gravel on the remaining extent of Portion 19 of farm Ecowa 102, Chris Hani District Municipality of the Eastern Cape Province. The proposed mining area is over an undisturbed and inactive area of the farm.

The proposed area was deemed as the preferred area due to the location of the mineral reserve which is situated over an undisturbed and inactive area of the farm.

An alternative layout for the quarry, has been assessed in the pre application phase – Site Alternative 2 but not found viable as explained below.

Site Alternative 2:

Site Alternative 2 (S2) was assessed for the proposed mining but found not environmentally and practically suitable. Site alternative 1, was deemed the only viable site alternative as this is the only area that will be viable for the applicant due to the presence of the aggregate reserve. Although the position of Site Alternative 2 will still allow the development of the quarry on the property, it is believed

that the impact associated with this site alternative is of higher significance without the need or motivation justifying it.

No-go Alternative:

The no-go alternative entails no change to the *status quo* and is therefore a real alternative that needs to be considered. The aggregate to be mined will be sold to the building, road rehabilitation/maintenance and associated construction industry, if however, the no-go alternative is implemented the Applicant could not utilise the mineral resource on this property and the construction industry of Elliot/ Khowa will not benefit from diversification of gravel sources which will escalating product costs.

Public Participation Process:

In accordance with the timeframes stipulated in the EIA Regulations, as amended, the Draft Basic Assessment Report was compiled and will be distributed for comment and perusal to the I&AP's and stakeholders. A 30-day commenting period, ending 05 August 2024, will be allowed for perusal of the documentation and submission of comments. The comments received on the DBAR will be incorporated into the Final Basic Assessment Report (FBAR) to be submitted for decision making to DMRE.

During this public participation process the relevant stakeholders and I&AP's were informed of the project by means of an advertisement in Barkley East Report on 28 June 2024 and two on-site notices were placed at visible locations, one on the farm boundary fence at the entrance and another at the Sakhisizwe Local Municipality in Elliot.

Basic Assessment Report:

The basic assessment report identifies the potential positive and negative impacts that the proposed activity will have on the environment and the community as well as the aspects that may impact on the socio-economic conditions of directly affected persons and proposes possible mitigation measure that could be applied to modify / remedy / control / stop the identified impacts.

The site-specific information is based on the Botanical Report by Stellenryck Environmental Solutions, conducted for the existing quarry operation. The new application area directly borders the existing quarry and comprises the same vegetation type and ground cover as described in the report. Consequently, all findings and recommendations from the Botanical Report are applicable to the new application area and should be implemented accordingly.

Specialist Studies:

The key finding of the environmental impact assessment entail the following:

Topography:

 The natural topography of the proposed excavated area can be described as Moderately rolling and mountainous, much incised by river gorges of drier vegetation types and by forest and covered in forb-rich grassland dominated by short bunch grasses including *Themeda triandra and Tristachya leucothrix*. The elevation loss from the proposed mining footprint to the town of Elliot to be 95.7 m over 2.93 km.

Visual Characteristics:

The viewshed analysis showed that the visual impact of the proposed aggregate mining operation will be of low significance. Upon closure, the quarry will be sculpted into gentle undulations, creating a minor landscape feature with a series of slopes and benches. Although the proposed mining area will be visible within a ±10 km radius, the visual impact will decrease as the distance between the development and the observer increases. The small scale of the proposed operation, combined with mining within an existing excavation area, contributes to its low visual significance. If the Applicant successfully rehabilitates the mining area upon closure, no additional residual visual impact is expected. Given the impracticality of importing large volumes of fill material to restore the quarry to its original topography, the rehabilitated to reduce the visual impact on the aesthetic value of the area to the minimum, ensuring that it blends seamlessly with the surrounding landscape.

Air and Noise Quality:

 The proposed activity will contribute the emissions mechanical mining equipment to the receiving environment for the duration of the operational phase. Should the permit holder implement the mitigation measures proposed in this document and the EMPR the impact on the air quality of the surrounding environment is deemed to be of low significance and compatible with the current land use. The potential impact on the noise ambiance of the receiving environment is expected to be of low significance and representative of the traffic of the surrounding area.

Geology and Soil:

 Geology is dominated by mudstones and sandstones of the Tarkastad Subgroup and the Molteno Formation (Karoo Supergroup) as well as intrusive dolerites of Jurassic age. The dominant soils on the sedimentary parent material are well drained, with a depth of more than 800 mm and clay content from 15–55%, representing soil forms such as Hutton, Clovelly, Griffin and Oatsdale. On the volcanic parent material (dolerite) the soils are represented by forms such as Balmoral, Shortlands and Vimy. Most common land types Ac and Fa.

 As per the geological study done on the adjacent mining permit by Stellenryck Environmental Solutions (Appendix M), a definite dolerite deposit is present in the area, although the exact depth thereof is unknown. From all the geological, topographical and environmental data available, the likelihood that the dolerite intrusion present is in the form of sill or a saucer shaped sheet, is high. This is supported by the topographical factors, dip of the dolerite, lateral extent (present, although limited) of the intrusion and by the 3126 Queenstown Geological Survey Sheet. Two distinctive sets of joints were observed in the study area, striking northwest-southeast and northeast-southwest respectively, with constant dihedral angles of approximately 90°, resulting in an orthogonal joint system.

<u>Hydrology:</u>

 The proposed mining area falls within the upper reaches of the Mbashe Sub Water Management Area that is situated in the Mzimvubu to Kieskamma Water Management Area which is managed by the Department of Water and Sanitation (DWS). Should the permit holder implement the mitigation measures proposed in this document and the EMPR the impact on the hydrology of the surrounding environment is deemed to be of low significance and compatible with the current land use.

Mining, Biodiversity and Groundcover:

- The Mining and Biodiversity Guideline, compiled by the South African Mining and Biodiversity Forum (SAMBF) provides the mining sector with a practical, user-friendly manual for integrating biodiversity considerations into planning processes and managing biodiversity during the developmental and operational phases of a mine, from exploration through to closure.
- When the mining footprint is layered over the Mining and Biodiversity Map, as shown in the figure below, the area falls over an area of high risk for mining therefore the risk is seen to be significant. The Mining and Biodiversity Guideline's describes areas of high-risk biodiversity importance as: "Critically endangered and endangered ecosystems." The guideline notes that environmental screening, the EIA and specialists should focus on confirming the presence and significance of biodiversity features and provide a site-specific basis on which to apply the mitigation hierarchy to inform regulatory decision-making.

<u>Fauna</u>

• According to Zoological Report (Appendix M1) done on the adjacent quarry, two endangered bird species, the Cape vulture (*Gyps coprotheres*) and the Grey crowned crane (*Balearica regulorum*),

inhabit the area. According to Zoological Report (Appendix M1) done on the adjacent quarry, two endangered bird species, the Cape vulture (*Gyps coprotheres*) and the Grey crowned crane (*Balearica regulorum*), inhabit the area. The Cape vulture, classified as Endangered by the IUCN Red Data List and NEMBA (TOPS), faces threats from food supply shortages, contamination (poisoning), electrocution on power lines, habitat loss, and unsustainable harvesting for traditional and medicinal uses.

• Various small mammals and reptiles occur are likely to on the property. The fauna at the site will not be impacted by the proposed mining activities as they will be able to move away or through the site, without being harmed. Workers should be educated and managed to ensure that no fauna at the site is harmed. If the mining permission is approved, the farm owner will be contacted before the start of any activities to ensure the safety of the workers and the animals on the site. Workers will be informed and managed to ensure that no fauna at the site is harmed. No poaching or hunting of animals will be allowed. All construction vehicles must adhere to a low-speed limit (<40km/h) to avoid collisions with susceptible species such as snakes and tortoises. Trenches and deep excavations should not be left open for extended periods of time as fauna may fall in and become trapped in them. Trenches which are exposed should contain soil ramps allowing fauna to escape the trench.</p>

Cultural and Heritage Environment:

- According to the Archaeological Desktop study conducted on the adjacent mining permit by Stellenryck Environmental Solutions (Pty) Ltd (Appendix M3), little systematic archaeological research has been conducted within the immediate area of the proposed development. According to the Archaeological Desktop study conducted on the adjacent mining permit by Stellenryck Environmental Solutions (Pty) Ltd (Appendix M3), little systematic archaeological research has been conducted within the immediate area of the proposed development. Most previous archaeological research has focused on the wider regions of the north-eastern Cape, to the west of the proposed development.
- Several relevant archaeological and heritage impact assessments have been conducted in the broader region, identifying numerous Middle and Later Stone Age artifact scatters and sites. These assessments have also found evidence of Iron Age agropastoralist occupation and interaction, indicated by the presence of broken earthenware, potsherds, and associated cultural materials and settlement patterns.

Site Specific Infrastructure:

• The following is located within proximity:

- An existing quarry is located south east of the site.
- Farm house approximately 500 m away
- Andrew's abattoir is located approximately 800m from the proposed quarry
- The R410 \pm 1.2km towards the west side of the site.

Environmental Management Programme (EMPR)

The EMPR provides a description of the impact management outcomes and closure objectives. It presents the impacts to be mitigated in their respective phases as well as stipulates the mitigation measures to be applied on site.

The financial provision amount that will be necessary for the rehabilitation of damages caused by the operation, both sudden closures during the normal operation of the project and at final, planned closure gives a sum of R 373,613.58.

LIST OF ABBREVIATIONS

BGIS	Biodiversity GIS
ABSA	Aquatic Biodiversity Specialist Assessment
CARA	Conservation of Agricultural Resources Act, 1983 (Act No. 43 of 1983)
СВА	Critical Biodiversity Area
DBAR	Draft Basic Assessment Report
DEDEAT	Department of Economic Development, Environmental Affairs and Tourism
DMRE	Department of Mineral and Resources and Energy
DoT	Department of Transport
DWAF	Department of Water Affairs and Forestry
DWS	Department of Water and Sanitation
EA	Environmental Authorisation
EAP	Environmental Assessment Practitioner
ECP	Eastern Cape Province
ECBCP	Eastern Cape Biodiversity Conservation Plan
ECO	Environmental Control Officer
EIA	Environmental Impact Assessment
EIA Regulations	Environmental Impact Assessment Regulations, 2014 (as amended 2017)
EMPR	Environmental Management Programme
FBAR	Final Basic Assessment Report
FEL	Front-end-loader
GDP	Gross Domestic Product
GNR	Government Notice
I&AP's	Interested and Affected Parties
MHSA	Mine Health and Safety Act, 1996 (Act No. 29 of 1996)
MP	Mining Permit
MPRDA	Minerals and Petroleum Resources Development Act, 2002 (Act No. 28 of
	2002)
NEMA	National Environmental Management Act, 1998 (Act No. 107 of 1998)
NEM:AQA	National Environmental Management: Air Quality Control Act, 2004 (Act No.
	39 of 2004)
NEM:BA	National Environmental Management: Biodiversity Act, 2004 (Act No. 10 of
	2004)
NEM:WA	National Environmental Management: Waste Act, 2008 (Act No. 59 of 2008)
NFEPA	National Freshwater Ecosystem Priority Areas
NHRA	National Heritage Resources Act, 1999 (Act No 25 of 1999)

NRTA	National Road Traffic Act, 1996 (Act No. 93 of 1996)
NWA	National Water Act, 1998 (Act No. 36 of 1998)
PCB's	Polychlorinated Biphenyl
PCO	Pest Control Officer
PAOI	Project Area of Influence
PPE	Personal Protective Equipment
PSM	Palaeontological Sensitivity Map
RA	Risk Assessment
REC	Recommended Ecological Category
S1	Site Alternative 1
SAIIAE	South African Inventory of Inland Aquatic Ecosystems
SAHRA	South African Heritage Resources Agency
SAHRIS	South African Heritage Resources Information System
SAMBF	South African Mining and Biodiversity Forum
USBM	US Bureau of Mines
WMA	Water Management Area
WULA	Water Use Licence Application

TABLE OF CONTENTS

PART	ГА	19
SCO	PE OF ASSESSMENT AND BASIC ASSESSMENT REPORT	19
1.	CONTACT PERSON AND CORRESPONDENCE ADDRESS	19
a)	Details of: Greenmined Environmental	19
i)	Details of the EAP	19
ii)	Expertise of the EAP.	19
(1)	The qualifications of the EAP	19
(2)	Summary of the EAP's past experience.	20
b)	Location of the overall Activity.	20
c)	Locality map	20
d)	Description of the scope of the proposed overall activity	22
i)	Listed and specified activities	24
ii)	Description of the activities to be undertaken	26
e)	Policy and Legislative Context	36
f)	Need and desirability of the proposed activities.	38
g)	Motivation for the overall preferred site, activities and technology alternative.	50
h) the si	Full description of the process followed to reach the proposed preferred alternatives vite. 50	/ithin
i)	Details of the development footprint alternatives considered	50
ii)	Details of the Public Participation Process Followed	52
iii)	Summary of issues raised by I&APs	55
iv)	The Environmental attributes associated with the alternatives.	59
(1)	Baseline Environment	59
(a)	Type of environment affected by the proposed activity	59
(b)	Description of the current land uses	74
(c)	Description of specific environmental features and infrastructure on the site	75
(d)	Environmental and current land use map.	85
v) durati	Impacts and risks identified including the nature, significance, consequence, extent, ion and probability of the impacts, including the degree to which these impacts	85
vi) exten	Methodology used in determining and ranking the nature, significance, consequer t, duration and probability of potential environmental impacts and risks;	
vii) Iayou	The positive and negative impacts that the proposed activity (in terms of the initial t) and alternatives will have on the environment and the community that may be affected.	
viii)	The possible mitigation measures that could be applied and the level of risk	. 101
ix)	Motivation where no alternative sites were considered.	. 115
x)	Statement motivating the alternative development location within the overall site	. 115

	Full description of the process undertaken to identify, assess and rank the impacts and risks stivity will impose on the preferred site (In respect of the final site layout plan) through the life o stivity	of
j)	Assessment of each identified potentially significant impact and risk	7
k)	Summary of specialist reports132	2
I)	Environmental impact statement137	7
i)	Summary of the key findings of the environmental impact assessment;	7
ii)	Final Site Map14	1
iii) identil	Summary of the positive and negative impacts and risks of the proposed activity and ied alternatives;	1
m) inclus	Proposed impact management objectives and the impact management outcomes fo ion in the EMPr;	
n)	Aspects for inclusion as conditions of Authorisation173	
o)	Description of any assumptions, uncertainties and gaps in knowledge	
p)	Reasoned opinion as to whether the proposed activity should or should not be authorised 173	
i)	Reasons why the activity should be authorised or not	3
ii)	Conditions that must be included in the authorisation	3
q)	Period for which the Environmental Authorisation is required	3
r)	Undertaking	3
s)	Financial Provision174	4
i)	Explain how the aforesaid amount was derived174	4
ii)	Confirm that this amount can be provided from operating expenditure	4
t)	Specific Information required by the competent Authority	4
i) and (7 includ	Compliance with the provisions of sections 24(4)(a) and (b) read with section 24 (3)(a) 7) of the National Environmental Management Act (Act 107 of 1998). The EIA report must e the:	4
(1)	Impact on the socio-economic conditions of any directly affected person	4
(2) Resou	Impact on any national estate referred to in section 3(2) of the National Heritage urces Act. 177	
u)	Other matters required in terms of section 24(4)(a) and (b) of the Act	7
PART	B175	Э
ENVI	RONMENTAL MANAGEMENT PROGRAMME REPORT175	9
1.	DRAFT ENVIRONMENTAL MANAGEMENT PROGRAMME	9
a)	Details of the EAP,179	9
b)	Description of the Aspects of the Activity179	9
c)	Composite Map179	9
d)	Description of impact management objectives including management statements 179	9
i)	Determination of closure objectives179	Э

ii)	Volume and rate of water use required for the operation	183
iii)	Has a water use licence has been applied for?	183
v)	Impacts to be mitigated in their respective phases	184
e)	Impact Management Outcomes	206
f)	Impact Management Actions	211
i)	Financial Provision	230
(1)	Determination of the amount of Financial Provision	230
(a) the ba	Describe the closure objectives and the extent to which they have been align aseline environment described under the Regulation	
(b) been	Confirm specifically that the environmental objectives in relation to closure h consulted with landowner and interested and affected parties	
(c) the m	Provide a rehabilitation plan that describes and shows the scale and aerial enamining activities, including the anticipated mining area at the time of closure	
(d) closur	Explain why it can be confirmed that the rehabilitation plan is compatible with re objectives.	
(e) rehab	Calculate and state the quantum of the financial provision required to manage initiate the environment in accordance with the applicable guideline	
(f)	Confirm that the financial provision will be provided as determined	238
	anisms for monitoring compliance with and performance assessment against the environ gement programme and reporting thereon, including	
g)	Monitoring of Impact Management Actions	239
h)	Monitoring and reporting frequency	239
i)	Responsible persons	239
j)	Time period for implementing impact management actions	
k)	Mechanisms for monitoring compliance	
l) audit	Indicate the frequency of the submission of the performance assessment/environ report.	
m)	Environmental Awareness Plan	250
i) enviro	Manner in which the applicant intends to inform his or her employees of any onmental risk which may result from their work.	250
ii) envirc	Manner in which risk will be dealt with in order to avoid pollution or the degradation	
n)	Specific information required by the Competent Authority	252
2.	UNDERTAKING	253

LIST OF FIGURES

Figure 1: Directions from Elliot/ Khowa to the proposed mining permit area (pink polygon)	of Ecowa
Quarry (Pty) Ltd (image obtained from Google Earth).	21
Figure 2: Satellite view of the proposed mining permit area (pink polygon) of Ecowa Quarry	(Pty) Ltd
(image obtained from Google Earth).	21

Figure 3: Site Layout Plan of the proposed Quarry
Figure 4: Operation Plan of the proposed Quarry
Figure 5: Satellite view showing the direction (purple line) to the proposed mining area (pink
polygon) and stockpile area (green polygon)29
Figure 6: Satellite view showing the direction (purple line) to the proposed mining area (pink
polygon) and proposed stockpile area (green polygon)51
Figure 7: Statistical representation of the temperatures for the Elliot region (Chart obtained from
https://www.worldweatheronline.com/elliot-weather-averages/eastern-cape/za.aspx)
Figure 8: Statistical representation of the precipitation for the Elliot region (Chart obtained from
https://www.worldweatheronline.com/elliot-weather-averages/eastern-cape/za.aspx)60
Figure 9: Statistical representation of the wind speed for the Elliot region (Chart obtained from
https://www.worldweatheronline.com/elliot-weather-averages/eastern-cape/za.aspx)60
Figure 10: Image showing the dominant wind direction (first panel) and average wind speed over a
12 month period for the Elliot area (image obtained from
https://www.meteoblue.com/en/weather/historyclimate/climatemodelled/khowa_south-
africa 1005781)
Figure 11: Elevation profile showing the topography between the proposed mining footprint (white
line) and the town of Elliot (Image obtained from Google Earth)
Figure 12: Indication of the simplified geology of the study area, where green represents the
MOLTENO Formation. The proposed mining area is indicated by the purple polygon. (Image
obtained from the Council for Geoscience)
Figure 13: Map showing the proposed mining footprint (blue polygon) and surrounding wetlands
(Image obtained from BGIS map viewer)
Figure 14: The Mining and Biodiversity importance map with the proposed mining footprint (green
polygon). Dark brown – high biodiversity importance, high risk for mining, light brown – moderate
biodiversity Importance, moderate risk for mining (image obtained from the BGIS Map Viewer –
Figure 15: National vegetation cover map showing the mining area within the Gs 10 Drakensberg
Foothill Moist Grassland (Image obtained from BGIS Map Viewer – National Vegetation Map)66
Figure 16: Screenshot from the SAHRIS palaeo-sensitivity map showing the location of the
proposed mining area (yellow star) straddling an area of insignificant/zero (blue) palaeontological
sensitivity (Source: https://sahris.sahra.org.za/map/palaeo)
Figure 17: Total Population - Sakhisizwe and the rest of Chris Hani District Municipality, 2021
(Percentage)
Figure 18: Elevation profile of the proposed mining footprint (Image obtained from Google Earth). 75
Figure 19: Viewshed of the proposed mining footprint where the green shaded areas shows the
positions from where the mining area (Proposed mining area) will be visible. (Image obtained from
Google Earth)
Figure 20: Map showing the proposed mining footprint (red polygon) and the surrounding artificial
wetlands. (Image obtained from BGIS map viewer)
Figure 21: The Mining and Biodiversity importance map with the proposed mining footprint (green
polygon). Dark brown – high biodiversity importance, high risk for mining, light brown – moderate
biodiversity Importance, moderate risk for mining (image obtained from the BGIS Map Viewer -
Mining Guidelines
Figure 22: Identification photos of Boophone disticha (left photo) and Aloe maculate (right photo)
(images obtained from google images)81

LIST OF TABLES

Table 1: Location of the proposed project	20
Table 2: Listed and specified activities triggered by the associated mining activities	
Table 3: GPS Coordinates of the proposed mining footprint	26
Table 4: Policy and Legislative Context	
Table 5: Need and desirability determination	

Table 6: GPS Coordinates of Site Alternative 1 (preferred and only site alternative)	51
Table 7: List of the I&AP's and stakeholders that were notified of the proposed aggregate mine	-
Table 8: Summary of issues raised by IAPs	
Table 9: Aquatic characteristics of the greater study area	
Table 10: Total Population - Sakhisizwe, Chris Hani, Eastern Cape and National Total, 201	
(Numbers Percentage) Table 11: Population by Gender – Sakhisizwe and the rest of Chris Hani District Municipality	
Table 11: Population by Gender – Sakhisizwe and the rest of Chris Hani District Municipality	y, 2021
(Number)	
Table 12: Population by Population Group, Gender and Age - Sakhisizwe Local Municipality	y, 2021
(Number)	70
Table 13: Gross Domestic Product(GDP) - Sakhisizwe, Chris Hani, Eastern Cape and Nationa	
2011-2021 (R Billions, Current prices)	71
Table 14: Gross Domestic Product (GDP) - Sakhisizwe, Chris Hani, Eastern Cape and Nationa	
2011-2021 (Annual Percentage Change, Constant 2010 Prices)	
Table 15: Highest level of education: Age 15+ - Sakhisizwe Local Municipality, 201	1-2021 72
(Percentage) Table 16: Land uses and/or prominent features that occur within 500 m radius of S1	73 74
Table 17: Table to be used to obtain an overall rating of severity, taking into consideration the	
criteria	
Table 18: Criteria for the rating of duration	
Table 19: Criteria for the rating of extent / spatial scale	
Table 20: Example of calculating overall consequence	
Table 21: Criteria for the rating of frequency.	
Table 22: Criteria for the rating of probability	
Table 23: Example of calculating overall likelihood.	
Table 24: Determination of overall environmental significance.	
Table 25: Description of environmental significance and related action required	
Table 26: Assessment of each identified potentially significant impact and risk	
Table 27: Summary of specialist reports Table 28:Potential negative impacts with a low-medium or higher significance/risk.	
Table 29: Proposed impact management objectives and the impact management outcom	
inclusion in the EMPR	
Table 30: Impact to be mitigated in their respective phases	
Table 31: Impact Management Outcomes	
Table 32: Impact Management Actions	
Table 33: Calculation of closure cost	236
Table 34: Mechanisms for monitoring compliance with and performance assessment agai	
EMPR and reporting thereon.	239

LIST OF APPENDICES

Appendix A	Regulation 2.2 Mine Plan
Appendix B	Locality Map
Appendix C	Site Activities Map
Appendix D	Surrounding Land Use Map
Appendix E	Rehabilitation Plan
Appendix F	Proof of Public Participation
Appendix G	Supporting Impact Assessment
Appendix H	Financial and Technical Ability
Appendix I	Invasive Plant Species Management Plan
Appendix J	Photographs of the site

- Appendix K CV and Experience Record of EAP
- Appendix L Closure / Rehabilitation Plan
- Appendix M Geological Report
- Appendix M1 Botanical Report
- Appendix M2 Zoological Report
- Appendix M3 Archaeological Desktop Study
- Appendix N Screening Report
- Appendix O Site Sensitivity Report



BASIC ASSESSMENT REPORT

And

ENVIRONMENTAL MANAGEMENT PROGRAMME REPORT

SUBMITTED FOR ENVIRONMENTAL AUTHORIZATION IN TERMS OF THE NATIONAL ENVIRONMENTAL ACT, 1998 AND THE NATIONAL ENVIRONMENTAL MANAGEMENT WASTE ACT, 2008 IN RESPECT OF LISTED ACTIVITIES THAT HAVE BEEN TRIGGERED BY APPLICATIONS IN TERMS OF THE MINERAL AND PETROLEUM RESOURCES DEVELOPMENT ACT, 2002 (MPRDA) (AS AMENDED).

NAME OF APPLICANT:	Ecowa Quarry (Pty) Ltd
TEL NO:	Tel: 083 625 2910 / 076816 7841
FAX NO:	N/A
POSTAL ADDRESS:	Po Box 44, Ugie, 5470
PHYSICAL ADDRESS:	No 2 Boom straat, Ugie, Eastern Cape Province.
FILE REFERENCE NUMBER SAMRAD:	EC 30/5/1/3/2/10853 MP

IMPORTANT NOTICE

In terms of the Mineral and Petroleum Resources Development Act (Act 29 of 2002) as amended), the Minister must grant a prospecting or mining right if among others the mining "will not result in unacceptable pollution, ecological degradation or damage to the environment".

Unless an Environmental Authorisation can be granted following the evaluation of an Environmental Impact Assessment and an Environmental Management Programme report in terms of the National Environmental Management Act (Act 107 of 1998) (NEMA), it can be concluded that the said activities will not result in unacceptable pollution, ecological degradation or damage to the environment.

In terms of section 16(3)(b) of the EIA Regulations, 2014, any report submitted as part of an application must be prepared in a format that may be determined by the Competent Authority and in terms of section 17(1)(c) the competent Authority must check whether the application has taken into account any minimum requirements applicable, or instructions or guidance provided by the competent authority to the submission of applications.

It is therefore an instruction that the prescribed reports required in respect of applications for an environmental authorisation for listed activities triggered by an application for a right or a permit are submitted in the exact format of, and provide all the information required in terms of, this template. Furthermore, please be advised that failure to submit the information required in the format provided in this template will be regarded as a failure to meet the requirements of the Regulation and will lead to the Environmental Authorisation being refused.

It is furthermore an instruction that the Environmental Assessment Practitioner must process and interpret his/her research and analysis and use the findings thereof to compile the information required herein. (Unprocessed supporting information may be attached as appendices). The EAP must ensure that the information required is placed correctly in the relevant sections of the Report, in the order, and under the provided headings as set out below, and ensure that the report is not cluttered with un-interpreted information and that it unambiguously represents the interpretation of the applicant.

OBJECTIVE OF THE BASIC ASSESSMENT PROCESS

The objective of the basic assessment process is to, through a consultative process-

- (a) determine the policy and legislative context within which the proposed activity is located and how the activity complies with and responds to the policy and legislative context;
- (b) identify the alternatives considered, including the activity, location, and technology alternatives;
- (c) describe the need and desirability of the proposed alternatives,
- (d) through the undertaking of an impact and risk assessment process inclusive of cumulative impacts which focused on determining the geographical, physical, biological, social, economic, heritage, and cultural sensitivity of the sites and locations within sites and the risk of impact of the proposed activity and technology alternatives on these aspects to determine:
 - (i) the nature, signification, consequence, extent, duration, and probability of the impacts occurring to; and
 - (ii) the degree to which these impacts -
 - (aa) can be reversed;
 - (bb) may cause irreplaceable loss of resources; and
 - (cc) can be managed, avoided or mitigated;
- (e) through a ranking of the site sensitivities and possible impacts the activity and technology alternatives will impose on the sites and location identified through the life of the activity to –
 - (i) identify and motivate a preferred site, activity and technology alternative;
 - (ii) identify suitable measures to manage, avoid or mitigate identified impacts; and
 - (iii) identify residual risks that need to be managed and monitored.

PART A

SCOPE OF ASSESSMENT AND BASIC ASSESSMENT REPORT

1. CONTACT PERSON AND CORRESPONDENCE ADDRESS

a) Details of: Greenmined Environmental

In terms of the National Environmental Management Act, 1998 (Act No. 107 of 1998) (NEMA) the proponent must appoint an independent Environmental Assessment Practitioner (EAP) to undertake the Environmental Impact Assessment (EIA) of any activities regulated in terms of the Act. Ecowa Quarry (Pty) Ltd appointed Greenmined Environmental to undertake the study needed. Greenmined Environmental has no vested interest in Ecowa Quarry (Pty) Ltd or the proposed project and declares its independence as required by the Environmental Impact Assessment Regulations, 2014 (as amended) (EIA Regulations).

i) Details of the EAP

Prepared by:

Name of the Practitioner:	Ms Zoë Norval (Junior Environmental Specialist)
Tel No.:	021 851 2673
Fax No.:	086 546 0579
E-mail address:	zoe@greenmined.co.za
Reviewed by:	
Name of the Practitioner:	Mrs Sonette Smit (Senior Environmental Specialist)

Name of the Practitioner:	Mrs Sonette Smit (Senior Environmental Specia
Tel No.:	021 851 2673
Fax No.:	086 546 0579
E-mail address:	sonette.s@greenmined.co.za

ii) Expertise of the EAP.

(1) The qualifications of the EAP

(with evidence).

Mrs. S Smit has sixteen years of experience in environmental legal compliance audits, (GIS) geographic information system, mining right and permit applications and applications for environmental authorisations & Water use applications.. Ms Z. Norval has a Bsc degree in Environmental Science and an Honours degree in Botany. In her Honours year, she focused mainly on environmental assessments and geographic information systems.

Please find CV's of both EAP's attached in Appendix J.

(2) Summary of the EAP's past experience.

(In carrying out the Environmental Impact Assessment Procedure)

Sonette Smit is an Environmental Consultant with 16 years' experience in the environmental sector. She specialized the last 8 years in the mining sector where she conducted the mining related report and programs. She has also been involved in a number of other environmental and water use application projects where she compiled environmental management plans, environmental impact assessments, environmental audits, IWULA's/IWWMP's.

Zoë Norval is a Junior Environmental Consultant with two years of experience in environmental services, Environmental Control and Environmental Performance Assessments / Compliance Audits, preparation of environmental related documentation, Mining Right and Permit applications and applications for Environmental Authorisations.

b) Location of the overall Activity.

Farm Name:	Remaining Extent of Portion 19 of the Farm Ecowa 102		
Application area (Ha)	4.9 ha		
Magisterial district:	Chris Hani District Municipality		
Distance and direction from the nearest town	Sakhisizwe Local Municipality		
21 digit Surveyor General Code for each farm portion	±4.2km south-east of the town of Elliot		

Table 1: Location of the proposed project.

c) Locality map

(show nearest town, scale not smaller than 1:250000).

The requested map is attached as Appendix B.

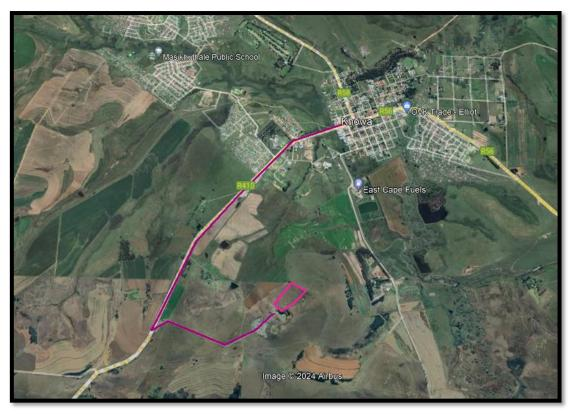


Figure 1: Directions from Elliot/ Khowa to the proposed mining permit area (pink polygon) of Ecowa Quarry (Pty) Ltd (image obtained from Google Earth).



Figure 2: Satellite view of the proposed mining permit area (pink polygon) of Ecowa Quarry (Pty) Ltd (image obtained from Google Earth).

d) Description of the scope of the proposed overall activity.

Provide a plan drawn to a scale acceptable to the competent authority but not less than 1:10 000 that shows the location, and area (hectares) of all aforesaid main and listed activities, and infrastructure to be placed on site

Ecowa Quarry (Pty) Ltd (hereinafter referred to as "the Applicant") intends on applying for a mining permit to mine stone aggregate/ gravel on the remaining extent of Portion 19 of farm Ecowa 102, Chris Hani District Municipality of the Eastern Cape Province.

The proposed mining footprint will be 4.9 ha and will be extending an existing quarry towards an undisturbed area of the farm. Mining will be done in phases and rehabilitated once completed. A total of 2 ha will be actively mined at any given time. The mining method will make use of blasting in order to loosen the hard rock; the material will then be loaded and hauled to the crushing plant where it will be screened to various sized stockpiles. The aggregate will be stockpiled until it is transported from site using tipper trucks. All mining related activities will be contained within the approved mining permit boundaries.

The proposed mining area is approximately 4.9 ha in extent and the applicant, Ecowa Quarry (Pty) Ltd intents to win material from the area for at least 2 years with a possible extension of another 3 years. The aggregate to be removed from the quarry will be used for local road construction and building projects in the vicinity. The proposed quarry will therefore contribute to the upgrading / maintenance of road infrastructure. The R410 highway and building contracts in and around the Elliot/Khowa area.

The mining activities will consist out of the following:

- Stripping and stockpiling of topsoil;
- Blasting;
- Excavating;
- Crushing;
- Stockpiling and transporting;
- Sloping and landscaping upon closure of the site; and
- Replacing the topsoil and vegetation the disturbed area.

The mining site will contain the following:

- Drilling equipment;
- Excavating equipment;
- Earth moving equipment;
- Mobile crushing and screening plants
- Access Roads;

- Site Office (Containers);
- Site vehicles;
- Parking area for visitors and site vehicles;
- Vehicle service area;
- Wash bay;
- Workshop (Containers);
- Salvage Yard;
- Bunded diesel and oil storage facilities;
- Generator on bunded area;
- Ablution Facilities (Chemical Toilets);
- Weigh Bridge; and
- Demarcated general and hazardous waste area.

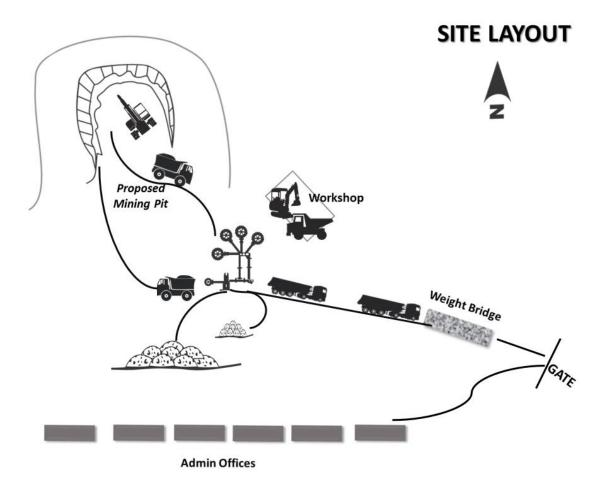


Figure 3: Site Layout Plan of the proposed Quarry

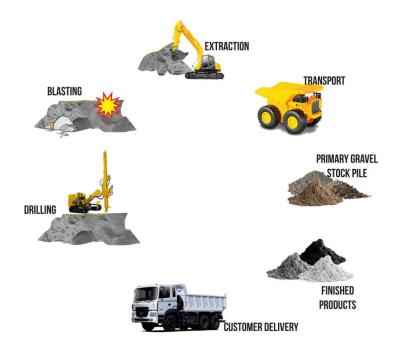


Figure 4: Operation Plan of the proposed Quarry.

See attached as Appendix C a copy of the site activities map for the proposed project.

i) Listed and specified activities

Table 2. Listed and s	necitied activities	trianered by the	associated mining activities
		linggorou by line	

NAME OF ACTIVITY	Aerial extent of the activity	LISTED	APPLICABLE LISTING
(E.g. For prospecting – drill site, site camp, ablution facilities, accommodation, equipment storage, sample storage, site office, access route etc etc.	Ha or m²	ACTIVITY Mark with an X where applicable or affected	NOTICE (GNR 324, GNR 325, GNR 326 OR GNR 327)
E.g. for mining – excavations, blasting, stockpiles, discard dumps or dams, Loading, hauling and transport, Water supply dams and boreholes, accommodation, offices, ablution, stores workshops, processing plant, storm water control, berms, roads, pipelines, power lines, conveyors, etcetcetc.)			
Demarcation of site with visible beacons.	4.9 ha	N/A	Not listed
Site establishment and infrastructure development.	±0.9 ha	х	

NAME OF ACTIVITY	Aerial extent of the activity	LISTED ACTIVITY	APPLICABLE LISTING NOTICE	
Stripping and stockpiling of topsoil and/or overburden.	±4ha	x	_	
Drilling and blasting.	±4ha	х	GNR 983 Listing Notice 1 Activity 21:	
Excavation, loading and hauling to processing area.	±4ha	х		
Processing, stockpiling, and transporting of material.	±0.9 ha	х		
Sloping and landscaping upon closure of the mining area.	4.9 ha	Х		
Replacing the topsoil and vegetating the disturbed area.	4.9 ha	х		

GNR 983 Listing Notice 1 Activity 21:

Any activity including the operation of that activity which requires a mining permit in terms of section 27 of the Mineral and Petroleum Resources Development Act, as well as any other applicable activity as contained in this Listing Notice or in Listing Notice 3 of 2014, required to exercise the mining permit.

ii) Description of the activities to be undertaken

(Describe Methodology or technology to be employed, including the type of commodity to the prospected/mined and for a linear activity, a description of the rout of the activity)

Background:

The 4.9 ha proposed mining location is located over an undeveloped, inactive portion of the property. The remaining extent of Portion 19 of farm Ecowa 102, is located approximately 2 km North-East of Elliot/ Khowa, Eastern Cape Province.

	DEGREES, MINUTES, SECONDS		DECIMAL DEGREES	
NUMBER	LAT (S)	LONG (E)	LAT (S)	LONG (E)
A	31°21'8,518"S	27°50'25,962"E	-31,352366°S	27,840545°E
В	31°21'11,34"S	27°50'31,906"E	-31,35315°S	27,842196°E
С	31°21'16,513"S	27°50'26,21"E	-31,354587°S	27,840614°E
D	31°21'18,781"S	27°50'22,099"E	-31,355217°S	27,839472°E
E	31°21'16,322"S	27°50'19,118"E	-31,354534°S	27,838644°E
A	31°21'8,518"S	27°50'25,962"E	-31,352366°S	27,840545°E

Table 3: GPS Coordinates of the proposed mining footprint.

Project Proposal:

Considering the above, the Applicant identified the need to apply for environmental authorisation (EA) and a mining permit (MP) adjacent to an existing quarry towards an undisturbed area of the farm on the remaining extent of Portion 19 of farm Ecowa 102, Chris Hani District Municipality of the Eastern Cape Province. The hard rock will be loosened by blasting as part of the mining process; the material will then be loaded and transported to the crushing plant and sorted into stockpiles of different sizes. The aggregate will be stacked up until tipper trucks are brought in to remove it from the site. All mining related activities will be contained within the limits of the authorized mining permit.

The applicant, intents to win material from the area for at least 2 years with a possible extension of another 3 years. The aggregate to be removed from the quarry will be used for construction industry in the vicinity. The proposed quarry will contribute to the upgrading / maintenance of road infrastructure, renewable energy projects and building contracts in and around the Elliot/ Khowa area.

The mining activities will consist out of the following:

- Stripping and stockpiling of topsoil;
- Excavating;
- Crushing;
- Stockpiling and transporting;
- Sloping and landscaping upon closure of the site; and
- Replacing the topsoil and vegetation the disturbed area.

The proposed mining activities will entail the following:

- The 4.9 hectare proposed mining location will be extending towards an existing quarry over an undisturbed area of the farm. Mining will be done in phases and rehabilitated once completed. A total of 2 ha will be actively mined at any given time.
- The mining method will make use of blasting to loosen the hard rock; the material will then be loaded and hauled to the crushing plant where it will be screened to various sized stockpiles. The aggregate will be stockpiled until it is transported from site using tipper trucks. All mining related activities will be contained within the approved mining permit boundaries. The aggregate will be stockpiled and transported to clients via trucks and trailers.
- All activities will be contained within the boundaries of the site.

Should the MP be issued, and the mining of gravel be allowed, the proposed project will comprise of activities that can be divided into three key phases (discussed in more detail below) namely the:

- (1) Site establishment/construction phase which will involve the demarcation of the permitted mining area. Site establishment will also necessitate the clearing of vegetation, the stripping and stockpiling of topsoil, and the introduction of mining machinery and equipment.
- (2) Operational phase that will entail the mining of aggregate from the approved footprint area via conventional open cast mining methods. The mining method will make use of blasting in order to loosen the hard rock; upon which the loosened material will be transported to the crushing and screening processing plant where it will be screened to various sized stockpiles, before it is sold and transported from site to clients.
- (3) Decommissioning phase which entails the rehabilitation of the affected environment prior to the submission of a closure application to the Department of

Mineral Resources and Energy (DMRE). The permit holder will further be responsible for the seeding (only if needed) of all rehabilitated areas. Once the full mining area is rehabilitated, the mining permit holder will be required to submit a closure application to the DMRE in accordance with section 43(4) of the MPRDA, 2002. The Closure Application will be submitted in terms of Regulation 62 of the MPRDA, 2002, and Government Notice 940 of NEMA, 1998 (as amended).

- Rehabilitation of the surface area shall entail landscaping, levelling, top dressing, land preparation, seeding (if required), and weed / alien clearing.
- All infrastructures, equipment, and other items used during the mining period will be removed from the site (section 44 of the MPRDA).
- Waste material of any description, including receptacles, scrap, rubble, and tyres, will be removed entirely from the mining area and disposed of at a recognised landfill facility. It will not be permitted to be buried or burned on the site.
- Weed / Alien clearing will be done in a sporadic manner during the life of the mining activities. Species categorised as weeds according to the National Environmental Management: Biodiversity Act (Act No. 10 of 2004) [NEMBA] Alien and Invasive Species Regulation GNR 598 and 599 of 2014 Species regarded as need to be eradicated from the site on final closure.
- Final rehabilitation shall be completed within a period specified by the Regional Manager. Once the mining area was rehabilitated, the mining permit holder will submit a closure application to the DMRE in accordance with section 43(4) of the MPRDA, 2002. The Closure Application will be submitted in terms of Regulation 62 of the MPRDA, 2002, and Government Notice 940 of NEMA, 1998 (as amended).

PHASES OF THE PROJECT

1. Site Establishment Phase:

Site establishment entails the demarcation of the mining boundaries, clearance of vegetation and stripping and stockpiling of topsoil (if needed) from the mining area, and the introduction of the mining equipment as detailed below:

• Demarcation of Mining Boundaries:

Pursuant to receipt of an Environmental Authorisation (EA) and Mining Permit (MP), and prior to site establishment, the boundaries of the mining area will be demarcated with visible beacons.

• Access Road:

The Applicant intends to use the existing access road from the R410 to the designated mining permit area and extended as the open cast mining progress and will be rehabilitated as part of the final reinstatement of the area.

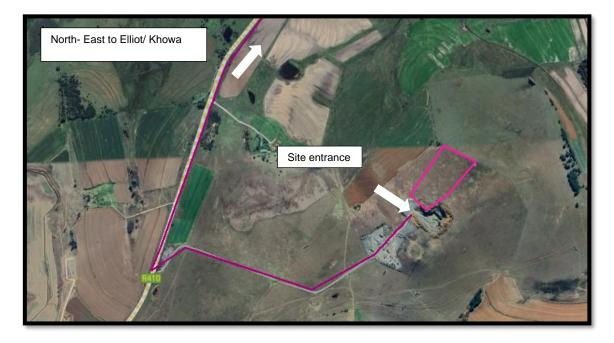


Figure 5: Satellite view showing the direction (purple line) to the proposed mining area (pink polygon).

• Clearing of Vegetation:

According to Mucina and Rutherford (2012) the vegetation type of the surrounding areas is known as Gs 10 Drakensberg Foothill Moist Grassland that support incised river gorges of drier vegetation types and by forest and covered in forb-rich grassland dominated by short bunch grasses including *Themeda triandra and Tristachya leucothrix.*

The vegetation type is classified as least threatened and only 2–3% statutorily is conserved in the uKhahlamba Drakensberg Park, Ntsikeni Wildlife Reserve as well as in the Karkloof, Mount Currie, Coleford, Fort Nottingham, Impendle, Ngeli, and Umgeni Vlei Nature Reserves. Almost 20% already transformed for cultivation, plantations and by urban sprawl. Alien woody species of Rubus and *Acacia dealbata* and *Solanum mauritianum* may become invasive in places. Erosion is very low (49%), low (28%) and moderate (17%). The clearing of vegetation must be contained to the approved mining footprint, and no vegetation/bush clearance, outside the approved area, may be allowed. Please see mitigation measures as described in Appendix M1.

• Topsoil Stripping:

Upon removal of the vegetation, the topsoil will be stripped of the areas to be affected by the proposed activities. Topsoil stripping will be restricted to the areas needed during the operational phase of the activity. The complete A-horizon (topsoil – the top 100 – 200 mm of soil which is generally darker coloured due to high organic matter content) will be removed. If it is unclear where the topsoil layer ends the top 300 mm of soil will be stripped. The topsoil will be stockpiled in the form of a berm alongside the boundary of the mining area where it cannot be driven over, contaminated, flooded, or moved during the operational phase. The topsoil berm will measure a maximum of 1.5 m high and must be planted with an indigenous grass seed mix if it does not naturally vegetate within 6 months. The grass will bind the soil and thus serve to control both wind and water erosion of the stockpiles, as well as assist in keeping the soil viable for rehabilitation purposes.

• Introduction of Mining Machinery:

The mining site will contain the following:

• Excavating equipment;

- Earth moving equipment;
- Mobile crushing and screening plants;
- Site vehicles;

The Applicant will not construct/establish any permanent infrastructure (such as a workshop or storage facilities) within the permitted mining area.

2. Operational Phase:

During the operation phase, blasting will be done to loosen the quarry's hard rock, after which it will be mechanically retrieved using drilling, digging, and earthmoving equipment. After being transported to the crushing and screening facility, the rock will be reduced to different sizes of aggregate. The screened material will be transported to stockpiles of varied sizes. Transportation of the final product will be from the stockpile area to the end point by means of trucks. The contractor will make use of permanent employees and any additional employees required will be sourced from the surrounding area and daily be transported to site. All activities will be contained within the boundaries of the site.

The mining activities will consist out of the following:

- Stripping and stockpiling of topsoil;
- Drilling and blasting
- Excavating;
- Crushing and screening;
- Stockpiling and transporting;
- Sloping and landscaping upon closure of the site; and
- Replacing the topsoil and vegetation the disturbed area.

Water Use:

Dust generated on the access road will as far as possible be managed through alternative dust suppression methods to prevent the use of water for dust suppression.

These measures will include a combination of the following:

 The speed of all mining equipment/vehicles will be restricted to 40 km/h on the internal farm road to minimize dust generation;

- When the truck leaves the mining area it will be covered (e.g. shade cloth material) to minimise windblown dust from the loads;
- The Applicant will attempt to lessen denuded areas (dust source) to the absolute minimum.

Under very windy/dusty conditions the permit holder might have to substitute the above-mentioned dust suppression methods with the spraying of water, in which case water will be bought and transported to the mining area in a water truck that will moisten the problem area. The water truck driver will receive proper training to ensure effective use of the water on problem areas preventing water wastage. Should additional water be required at any stage of the process, water will be bought and transported to site.

• Electricity:

The proposed project will make use of generators for power supply.

Waste Handling:

Due to the nature of the project, the small scale of the proposed operation, and the fact that no permanent infrastructure will be established, very little to no general waste will be generated as a direct result of the mining activities. Any waste generated during the operational phase, will be contained in a sealable refuse bin that will be removed from site and incorporated in an approved waste disposal system of the contractor.

Likewise, very little (if any) generation of hazardous waste is expected. Hazardous waste will mainly be the result of accidental spillages or breakdowns. Such contaminated areas will be cleaned up immediately (within two hours of the occurrence) and contaminated soil will be contained in designated hazardous waste containers to be removed daily to the hazardous waste storage area at a designated off-site workshop where it will be disposed of as part of the hazardous waste by a registered hazardous waste handling contractor.

The chemical toilet, to be placed on site, will be serviced by a registered contractor.

• Servicing and Maintenance:

A temporary workshop and wash bay will be established on site where minor servicing and emergency repairs of mining related equipment/machinery will take place. The wash bay will have an impermeable floor and drain into an oil sump that will be serviced by a qualified contractor. No wash water will be allowed to drain into the surrounding environment. Bulk storage of fuel (<60 000 l) will take place on site, and any chemicals needed at the workshop will be stored in accordance with the product specific safety data sheet specifications in temporary containers/secured cages.

Regular vehicle maintenance, repairs and services may only take place in a demarcated service area. If emergency repairs are needed on equipment not able to move to the workshop / service area, drip trays must be present. All waste products must be disposed of in a 200-litre closed container/bin to be removed from the emergency service area to the workshop in order to ensure proper disposal.

Decommissioning Phase:

The decommissioning phase will entail the reinstatement of the proposed mining footprint (4.9 ha). The closure objective is for the mining area to be rendered safe and the mining area to return to agricultural use. No buildings/infrastructure, need to be demolished and the access road will remain intact.

The applicant will comply with the minimum closure objectives as prescribed by DMRE and detailed below:

The decommissioning phase will entail the reinstatement of the processing area by removing the stockpiled material, and site infrastructure/equipment and landscaping the disturbed footprints. Due to the impracticality of importing large volumes of fill to restore the quarry area to its original topography, the rehabilitation option is to develop the quarry into a minor landscape feature. This will entail creating a series of irregular benches along the quarry faces, the top edges of each face being blasted away to form scree slopes on the benches below, thereby reducing the overall face angle. The benches will be top-dressed with topsoil and vegetated with an appropriate grass mix if vegetation does not naturally establish in the area within six months of the replacement of the topsoil (see Appendix L for the Closure Plan).

The decommissioning activities will therefore consist of the following:

• Sloping and landscaping the quarry pit;

- Removing all stockpiled material;
- Removing all mining machinery and equipment from site;
- Landscaping all disturbed areas and replacing the topsoil;
- Vegetating the reinstated area; and
- Controlling/monitoring the invasive plant species.

The future land use of the proposed area will revert back to its previous state. The current state of the area is undisturbed and inactive area. Upon replacement of the topsoil, the area around the excavation will once again return to the previous state, and the planting of the cover crop (to protect the topsoil) will tie in with the rehabilitation.

The applicant will comply with the minimum closure objectives as prescribed by the DMRE and detailed below:

• Rehabilitation of the excavated area:

The excavated area must serve as a final depositing area for the placement of overburden. Rocks and coarse material removed from the excavation must be dumped into the excavation.

No waste may be permitted to be deposited in the excavations.

Once overburden, rocks and coarse natural materials has been added to the excavation and it was profiled with acceptable contours and erosion control measures, the topsoil previously stored must be returned to its original depth over the area.

The area must be fertilized if necessary to allow vegetation to establish rapidly. The site shall be seeded with a local or adapted indigenous seed mix to propagate the locally or regionally occurring flora, should natural vegetation not re-establish within 6 months from closure of the site.

If a reasonable assessment indicates that the re-establishment of vegetation is unacceptably slow, the Regional Manager may require that the soil be analysed and any deleterious effects on the soil arising from the mining operation be corrected and the area be seeded with a vegetation seed mix to his or her specification.

• Rehabilitation of plant, office, and service areas:

Coarse natural material used for the construction of ramps must be removed and dumped into the excavations.

Stockpiles must be removed during the decommissioning phase, the area ripped, and the topsoil returned to its original depth to provide a growth medium.

On completion of operations, all structures or objects shall be dealt with in accordance with section 44 of the Mineral and Petroleum Resources Development Act, 2002 (Act 28 of 2002):

- Where sites have been rendered devoid of vegetation/grass or where soils have been compacted owing to traffic, the surface shall be scarified or ripped.
- Areas containing French drains shall be compacted and covered with a final layer of topsoil to a height of 10 cm above the surrounding ground surface.
- The site shall be seeded with a vegetation seed mix adapted to reflect the local indigenous flora.

Photographs of the plant, office and service areas, before and during the mining operation and after rehabilitation, shall be taken at selected fixed points and kept on record for the information of the DMRE Regional Manager.

On completion of mining operations, the surface of these areas, if compacted due to hauling and dumping operations, shall be scarified to a depth of at least 200mm and graded to an even surface condition. Where applicable/possible topsoil needs to be returned to its original depth over the area.

The area shall then be fertilized if necessary to allow vegetation to establish rapidly. The site shall be seeded with a local, adapted indigenous seed mix.

If a reasonable assessment indicates that the re-establishment of vegetation is unacceptably slow, the DMRE Regional Manager may require that the soil be analysed and any deleterious effects on the soil arising from the mining operation be corrected and the area be seeded with a seed mix to his or her specification.

• Final rehabilitation:

Rehabilitation of the surface area shall entail landscaping, levelling, top dressing, land preparation, seeding (if required) and maintenance, and invasive plant species clearing.

All mining equipment, and other items used during the mining period must be removed from the site (section 44 of the MPRDA).

Waste material of any description, including receptacles, scrap, rubble, and tyres, must be removed entirely from the mining area, and disposed of at a recognized landfill facility. It will not be permitted to be buried or burned on the site.

The management of invasive plant species must be done in a sporadic manner during the life of the mining activities. Species regarded as Category 1a and 1b invasive species in terms of NEM:BA (National Environmental Management: Biodiversity Act 10 of 2004 and regulations applicable thereto) will be eradicated from the site.

Final rehabilitation shall be completed within a period specified by the Regional Manager.

Once the mining area was rehabilitated the permit holder is required to submit a closure application to the Department of Mineral Resources and Energy in accordance with section 43(4) of the MPRDA, 2002 that states: "An application for a closure certificate must be made to the Regional Manager in whose region the land in question is situated within 180 days of the occurrence of the lapsing, abandonment, cancellation, cessation, relinquishment or completion contemplated in subsection (3) and must be accompanied by the prescribed environmental risk report". The Closure Application will be submitted in terms of Regulation 62 of the MPRDA, 2002, and Government Notice 940 of NEMA, 1998 (as amended).

e) Policy and Legislative Context

Table 4: Policy and Legislative Context.			
APPLICABLE LEGISLATION AND GUIDELINES	REFERENCE WHERE	HOW DOES THIS	
USED TO COMPILE THE REPORT	APPLIED	DEVELOPMENT COMPLY AND RESPOND TO THE	
(a description of the policy and legislative context within which the development is proposed including an identification of all legislation, policies, plans, guidelines, spatial tools, municipal development planning frameworks and instruments that are applicable to this activity and are to be considered in the		LEGISLATION AND POLICY CONTEXT. (E.g. in terms of the National Water Act a	
assessment process)		Water Use License has/has not been applied for)	
Conservation of Agricultural Resources Act, 1983 (Act No. 43 of 1983).	Part A(1)(h)(iv)(1)(a) Type of environment affected by the proposed activity: <i>Physical</i> <i>Environment</i> – <i>Geology and Soil</i> .	The mitigation measures proposed for the site includes specifications of the CARA, 1983.	
	Part A(1)(h)(viii) The possible mitigation measures that could be		

APPLICABLE LEGISLATION AND GUIDELINES USED TO COMPILE THE REPORT	REFERENCE WHERE APPLIED	HOWDOESTHISDEVELOPMENTCOMPLYANDRESPONDTOTHELEGISLATIONANDPOLICYCONTEXT.(E.g. in terms of the National Water Act a Water Use License has/has not been applied for)
	applied on the level of risk – Management of invader plant species.	
Mine Health and Safety Act, 1996 (Act No 29 of 1996) read together with applicable amendments and regulations thereto including relevant OHSA regulations.	Part A(1)(h)(viii) The possible mitigation measures that could be applied on the level of risk – <i>Management of Health and Safety Risks.</i>	The mitigation measures proposed for the site includes specifications of the MHSA, 1996
Mineral and Petroleum Resources Development Act, 2002, (Act No. 28 of 2002) read together with applicable amendments and regulations thereto. 3 Section 27	Part A(1)(d) Description of the scope of the proposed overall activity	Application for a mining permit submitted to DMRE-WC. Ref No: EC 30/5/1/3/2/10853 MP
 National Environmental Management Act,1998 (Act No. 107 of 1998) and the Environmental Impact Assessment Regulations, 2014 (as amended by GNR 326 effective 7 April 2017) GNR 327 Listing Notice 1 Activity 21 	Part A(1)(d)(i) Listed and specified activities.	Application for environmental authorisation submitted to DMRE-WC. Ref No: EC 30/5/1/3/2/10853 MP
National Environmental Management: Air Quality Control Act, 2004 (Act No 39 of 2004) read together with applicable amendments and regulations thereto specifically the National Dust Control Regulations, GN No R827.	Part A(1)(h)(iv)(1)(a) Type of environment affected by the proposed activity – <i>Air and Noise</i> <i>Quality.</i> Part A(1)(h)(viii) The possible mitigation measures that could be applied on the level of risk – <i>Dust</i> <i>Handling.</i>	The mitigation measures proposed for the site take into account the NEM:AQA, 2004 and the National Dust Control Regulations.
National Environmental Management Act: Biodiversity Act, 2004 (Act No. 10 of 2004) read together with applicable amendments and regulations thereto.	Part A(1)(h)(iv)(1)(a) Type of environment affected by the proposed activity - <i>Biological</i> <i>Environment</i> Part A(1)(h)(viii) The possible mitigation measures that could be applied on the level of risk – <i>Management of invader plant</i> <i>species.</i>	The mitigation measures proposed for the site includes specifications of the NEM:BA, 2004.

APPLICABLE LEGISLATION AND GUIDELINES USED TO COMPILE THE REPORT (a description of the policy and legislative context within which the development is proposed including an identification of all legislation, policies, plans, guidelines, spatial tools, municipal development planning frameworks and instruments that are applicable to this activity and are to be considered in the assessment process)	REFERENCE WHERE APPLIED	HOWDOESTHISDEVELOPMENTCOMPLYANDRESPONDTOTHELEGISLATIONANDPOLICYCONTEXT.(E.g. in terms of the National Water Act a(E.g. in terms of the National Water Act awaterUseLicensehas/hasapplied for)
National Environmental Management: Waste Act, 2008 (Act No 59 of 2008) read together with applicable amendments and regulations thereto. NEM:WA, 2008: National norms and standards for the storage of waste (GN 926)	Part A(1)(d)(ii) Description of the activities to be undertaken	The mitigation measures proposed for the site take into account the NEM:WA.
National Heritage Resources Act. 1999 (Act No 25 of 1999).	Part A(1)(h)(iv)(1)(a) Type of environment affected by the proposed activity – <i>Human</i> <i>Environment</i>	The mitigation measures proposed for the site includes specifications of the NHRA, 1999.
National Water Act, 1998 (Act No 36 of 1998) read together with applicable amendments and regulations thereto.	Part A(1)(h)(iv)(1)(a) Type of environment affected by the proposed activity – <i>Hydrology</i> . Part A(1)(h)(viii) The possible mitigation measures that could be applied on the level of risk.	The mitigation measures proposed for the site includes specifications of the NWA, 1998.
Public Participation Guideline in terms of the NEMA EIA Regulations	Part A(1)(h)(ii) Details of the Public Participation Process Followed	Public participation was conducted in accordance with the guidelines published in terms of the NEMA EIA Regulations

f) Need and desirability of the proposed activities.

(Describe Methodology or technology to be employed, including the type of commodity to the prospected/mined and for a linear activity, a description of the rout of the activity)

The increase in building, construction, and road maintenance and renewable energy projects in the vicinity of the property triggered the need of the Applicant to trade with the available aggregate from a permitted area. The proposed mining operation will entail the removal of aggregate, from an undisturbed/inactive area of the farm.

The extraction of the mineral was determined to be a workable commercial prospect that will help diversify the uses of the site, converting it from idle farmland to small-scale mining.

The project will contribute to the local economy, both directly and indirectly through the multiplier effect that the project presence will create, as equipment and supplies are

purchased locally, and wages are spent at local businesses, generating both jobs and income in the area.

The aggregate mined from the earmarked area will be sold to the building, construction, road maintenance industry and renewable energy projects in the vicinity of the property. The public will benefit from the planned site's aggregate mining since as it will help improve the region's road infrastructure, allowing drivers to pass through the district safely. Road improvement and upkeep are top priorities since they help South Africa's infrastructure network function better.

The need and desirability of the proposed project was assessed in terms of the National Department of Environmental Affairs' Guideline on Need and Desirability (first version published in terms of section 24J of the NEMA in 2014, and second version in 2017)). The following table shows the questions that were considered in this regard.

1. SECURING ECOLOGICAL SUSTAINABLE DEVELOPMENT AND USE OF NATURAL RESOURCES		
	How will this development impact on the ecological integrity of the area?	
Question	Response	Level of Desirability
How were ecological integrity considerations taken into account? How will this development disturb or enhance ecosystems and/or result in the loss or protection of biological diversity?	 According to the screening report, the proposed area falls within an aquatic Ecological Support Area 1. However, due to the significant alterations in the surrounding landscape, the conservation status of the area can be questioned whether it's still applicable or not. It remains important that sediment deposition down slope be mitigated as best as possible. Also refer to: Part A(1)(d)(ii) Description of the activities to be undertaken – Clearing of Vegetation; Part A(1)(h)(iv)(1)(a) Type of environment affected by the proposed activity – Mining and Biodiversity; Part A(1)(h)(iv)(1)(a) Type of environment affected by the proposed activity – Biodiversity Conservation Areas; Part A(1)(h)(iv)(1)(a) Type of environment affected by the proposed activity – Groundcover; Part A(1)(h)(iv)(1)(c) Description of specific environmental features and infrastructure on the site – Site Specific Terrestrial Biodiversity, Conservation Areas and Groundcover, Part A(1)(h)(ivi) The possible mitigation measures that could be applied and the level of risk. Should the Applicant implement the mitigation measures proposed in the EMPr the impact of the proposed activity on the vegetation and groundcover in general is deemed to be of low significance. 	Desirable
How will this development pollute and/or degrade the biophysical environment?	Due to the nature of the proposed mining permit activity, it is inevitable that the present vegetation cover of the earmarked footprint will eventually be removed to allow access to the aggregate (aggregate) / gravel resource, only to be replaced (to some extend) during the rehabilitation phase. Taking the above mentioned into consideration, the quarry will have relatively little impact on the vegetation and fauna around it provided that the mitigation measures are adhered to. Therefore, should	Highly Desirable

1. SECURING ECOLOGICAL SUSTAINABLE DEVELOPMENT AND USE OF NATURAL RESOURCES		
	How will this development impact on the ecological integrity of the area?	
Question	Response	Level of Desirability
	the permit holder adhere to the mitigation measures proposed in this report it is believed that the impact on the biophysical environment is of acceptable significance.	
	Also refer to: × Part A(1)(h)(viii) The possible mitigation measures that could be applied and the level of risk.	
What waste will be generated by this development?	The general waste to be generated at the mine will mainly consist of paper, plastic, tin, and/or glass from the office, workshop and processing area. All general waste will be contained in sealable refuse bins that will be placed at the office area until it is transported to a recognised general waste landfill site. A recognized contractor will service the chemical toilets and be responsible for the removal of the sewerage to a registered sewerage handling facility.	Highly Desirable
	As mentioned earlier, hazardous waste may result from accidental spillages/breakdowns. Such contaminated areas will immediately (within two hours of occurrence) be cleaned and the contaminated soil will be contained in a designated hazardous waste container that will be kept in a bunded area with impermeable surface until it is removed from site by a registered hazardous waste handling contractor to an approved facility. No waste will be disposed of, buried, burned or treated on the site.	
How will this development disturb or enhance landscapes and/or sites that constitute the nation's cultural heritage?	As mentioned earlier, according to the Archaeological Desktop study(Appendix M3), little systematic archaeological research has been conducted within the immediate area of the proposed development. Most previous archaeological research has focused on the wider regions of the north-eastern Cape, to the west of the proposed development.	Highly Desirable
	Several relevant archaeological and heritage impact assessments have been conducted in the broader region, identifying numerous Middle and Later Stone Age artifact scatters and sites. These assessments have also found evidence of Iron Age agropastoralist occupation and interaction, indicated by the presence of broken earthenware, potsherds, and associated	

1. SI	ECURING ECOLOGICAL SUSTAINABLE DEVELOPMENT AND USE OF NATURAL RESOURCES	
How will this development impact on the ecological integrity of the area?		
Question	Response	Level of Desirability
	cultural materials and settlement patterns. Should the Applicant implement the mitigation measures proposed in the EMPr the impact of the proposed activity on the surrounding area in general is deemed to be of low significance.	
How will this development use and/or impact on non-renewable natural resources?	Ecowa Quarry is an aggregate resource of at least 1 million tons that shows a potential life of mine for the two years of the mining permit. Much more would still be available for many years. In light of this, it is believed that the mining permit holder could responsibly consume the aggregate resource on the property over a period of 5 years.	Desirable
How will this development use and/or impact on renewable natural resources and the ecosystem of which they are part?	It is proposed that approximately 30 000 litres of water will be needed per day during the dry months to manage dust emissions from the proposed operation. As mentioned earlier, the contractor will strive to manage dust generation through alternative suppression methods to restrict water use to the absolute minimum. Presently, it is proposed that water will be bought and transported to site. The contractor will be encouraged to consider the use of non-potable water for mining related activities. The use of solar power should also be considered as an alternative power source to the offices and/or workshops.	Desirable
How were a risk-averse and cautious approach applied in terms of ecological impacts?	If the proposed mitigation measures and monitoring programs, as proposed in this document, is implemented, it is believed that ecological impacts should be fully mitigated. Refer to the following sections: Part A(1)(d)(ii) Description of the activities to be undertaken; Part A(1)(h)(i) Details of the development footprint alternatives considered; Part A(1)(h)(iv) The environmental attributes associated with the alternatives; Part A(1)(h)(i) Full description of the process undertaken to identify, assess and rank the impacts and risks the activity will impose on the preferred site (In respect of the final site layout plan) through the life of the activity; Part A(1)(I) Environmental impact statement.	Desirable

1. SECURING ECOLOGICAL SUSTAINABLE DEVELOPMENT AND USE OF NATURAL RESOURCES		
	How will this development impact on the ecological integrity of the area?	
Question	Response	Level of Desirability
How will the ecological impacts resulting from this development impact on people's environmental right?	Should the mining activities be approved the potential visual-, dust-, and noise impacts associated with the proposed activity will be of low significance. If the proposed mitigation measures and monitoring programs, as proposed in this document, is implemented, it is believed that no environmental rights of the surrounding residents/public will be affected by the ecological impacts associated with the proposed activity.	Highly Desirable
Describe the linkages and dependencies between human wellbeing, livelihoods and ecosystem services applicable to the area in question and how the development's ecological impacts will result in socio-economic impacts.		Desirable
Based on all of the above, how will this development positively or negatively impact on ecological integrity objectives/targets/considerations of the area?	If the proposed mitigation measures and monitoring programs, as proposed in this document, is implemented, it is believed that the mining activities will not affect the physical, psychological, cultural or social needs of the community in a negative manner nor will it impact negatively on the socio-economic status of the area.	
Considering the need to secure ecological integrity and a healthy biophysical environment, describe how the alternatives identified, resulted in the selection of the "best practicable environmental option" in terms of ecological considerations		

1. SECURING ECOLOGICAL SUSTAINABLE DEVELOPMENT AND USE OF NATURAL RESOURCES		
	How will this development impact on the ecological integrity of the area?	
Question	Response	Level of Desirability
	2. PROMOTING JUSTIFIABLE ECONOMIC AND SOCIAL DEVELOPMENT	
	What is the socio-economic context of the area?	
Question	Response	Level of Desirability
What is the socio-economic context of the area?	Please refer to Heading 2(h)(iv)(1)(a) Socio-economic Environment.	Highly Desirable
Considering the socio-economic context, what will the socio-economic impacts be of the development, and specifically also on the socio- economic objectives of the area?	 As mentioned earlier, should this mining permit be approved the applicant will be able to, Provide employment opportunities. The people/businesses of Elliot/ Khowa will benefit from diversification of aggregate sources which will result in competitive product costs. It will also diversify the income of the property as well as potential employees and clients. 	
How will this development address the specific physical, psychological, developmental, cultural and social needs and interests of the relevant communities?	If the proposed mitigation measures and monitoring programs, as proposed in this document, is implemented, it is believed that the mining activities will not affect the physical, psychological, cultural or social needs of the community in a negative manner nor will it impact negatively on the socio-economic status of the area.	Highly Desirable

1. SECURING ECOLOGICAL SUSTAINABLE DEVELOPMENT AND USE OF NATURAL RESOURCES		
How will this development impact on the ecological integrity of the area?		
Question	Response	Level of Desirability
Will the development result in equitable impact distribution, in the short- and long-term?	The mining activities proposes to operate in a socially and economically sustainable manner during both the short- and long term.	Highly Desirable
In terms of location, describe how the placement of the proposed development will contribute to the area.	As mentioned above the proposed area is over an undisturbed area of the farm next to an existing quarry. The position of the proposed site is ideal due to it being superimposed over the aggregate ridge present on the face of the hill. This Should the Applicant implement the mitigation measures proposed in the EMPr the impact of the proposed activity on the surrounding area in general is deemed to be of low significance thereby keeping the impact on the receiving environment as low as possible.	Highly Desirable
How were a risk-averse and cautious approach applied in terms of socio-economic impacts?	No negative socio-economic impacts could, at this stage, be identified that cannot be managed through the implementation of mitigation measures.	Highly Desirable
How will the socio-economic impacts resulting from this development impact on people's environmental right?	As mentioned in Heading 3(j)(1) Impact on the socio-economic condition of any directly affected person, the activity may have an impact on the visual characteristics of the surrounding environment and may potentially affect air quality and possibly the noise ambiance of the study area. However, should the mining activities be approved the potential visual-, dust-, and noise impacts associated with the proposed activity will be of low significance. If the proposed mitigation measures and monitoring programs, as proposed in this document, is implemented, it is believed that no environmental rights of the surrounding residents/public will be affected by the socio-economic impacts associated with the proposed activity	Highly Desirable
Considering the linkages and dependencies between human wellbeing, livelihoods and ecosystem services, describe the linkages and dependencies applicable to the area in question	If approved the potential visual-, dust-, and noise impacts associated with the proposed activity will be of low significance. If the proposed mitigation measures and monitoring programs, as proposed in this document, is implemented, it is believed that no environmental rights of the surrounding residents/public will be affected by the socio-economic impacts associated with the proposed activity.	Highly Desirable

1. SECURING ECOLOGICAL SUSTAINABLE DEVELOPMENT AND USE OF NATURAL RESOURCES			
	How will this development impact on the ecological integrity of the area?		
Question	Response	Level of Desirability	
and how the development's socio-economic impacts will result in ecological impacts?			
What measures were taken to pursue the selection of the "best practicable environmental option" in terms of socio-economic considerations?	If the mitigation measures proposed in this document is adhered to, the project entails the mining of a 4.9 ha area. Should the permit application be approved, the project will directly contribute to the socio-economic status of the receiving environment through the employment, and support of the local economy. Please refer to:	Highly Desirable	
What measures were taken to pursue environmental justice so that adverse environmental impacts shall not be distributed in such a manner as to unfairly discriminate against any person, particularly vulnerable and disadvantaged persons?	• Part A(1)(g)(vii) The positive and negative impacts that the proposed activity and alternatives will have on the environmental and the community that may be affected.		
What measures were taken to pursue equitable access to environmental resources, benefits and services to meet basic human needs and ensure human wellbeing, and what special measures were taken to ensure access thereto by categories of persons disadvantaged by unfair discrimination?	 The mining site will (if approved) operate in accordance with, amongst others, the following: CARA, 1983 – to ensure agriculture related compliance; Financial Provision Regulations, 2015 – to ensure compliance in terms of rehabilitation; Mine Health and Safety Act, 1996 (as amended) – to ensure employee safety; MPRDA, 2002 (as amended) – to ensure mining related compliance; NEM:AQA, 2004 – to ensure air quality related compliance; NEM:BA, 2004 – to ensure biodiversity related compliance; 	Highly Desirable	

1. SECURING ECOLOGICAL SUSTAINABLE DEVELOPMENT AND USE OF NATURAL RESOURCES		
	How will this development impact on the ecological integrity of the area?	
Question	Response	Level of Desirability
What measures were taken to ensure that the responsibility for the environmental health and safety consequences of the development has been addressed throughout the development's life cycle?	 NEM:WA, 2008 – to ensure waste related compliance; NEMA, 1998 (as amended) – to ensure environmental related compliance; 	
Considering the interests, needs and values of all the interested and affected parties, describe how the development will allow for opportunities for all the segments of the community that is consistent with the priority needs of the local area.	 As mentioned earlier, should this mining permit be approved the applicant will be able to, Provide employment opportunities; The people/businesses of Elliot/ Khowa will benefit from diversification of aggregate sources which will result in competitive product costs. It will also diversify the income of the property as well as potential employees and clients. 	Highly Desirable
What measures have been taken to ensure that current and/or future workers will be informed of work that potentially might be harmful to human health or the environment or of dangers associated with the work, and what measures have been taken to ensure that the right of workers to refuse such work will be respected and protected.	The mining activities will be in accordance with the specifications of the Mine Health and Safety Act, 1996. Site management will have daily discussions with the drill rig operators regarding the work to be performed and the environment in which the work will take place. Grievances/concerns can be lodged during the daily site meetings.	Highly Desirable

1. SECURING ECOLOGICAL SUSTAINABLE DEVELOPMENT AND USE OF NATURAL RESOURCES		
	How will this development impact on the ecological integrity of the area?	
Question	Response	Level of Desirability
Describe how the development will impact on job creation in terms of, amongst other aspects?	 As mentioned earlier, should this mining permit be approved the applicant will be able to, Provide employment opportunities; The people/businesses of Elliot/ Khowa will benefit from diversification of an aggregate sources which will result in competitive product costs. It will also diversify the income of the property as well as potential employees and clients. 	Highly Desirable
What measures were taken to ensure that the environment will be held in public trust for the people, that the beneficial use of environmental resources will serve the public interest, and that the environment will be protected as the people's common heritage.	Should the mining permit be approved the activities will operate under a valid mining permit issued by the DMRE. Compliance of the site with the approved EMPR, EA- and WUL conditions will be reported on as per departmental specifications. Considering this, the proposed activity will take place in an environmentally sustainable manner with the least possible impact on the receiving environment.	Highly Desirable
Are the mitigation measures proposed realistic and what long-term environmental legacy and managed burden will be left.	It is believed that the mitigation measures proposed in this document is realistic and can be implemented (when needed) by the proposed activities. If the proposed mitigation measures and monitoring programs, as proposed in this document, is implemented, the residual impact on the environment is of low significance.	Highly Desirable
What measures were taken to ensure that the costs of remedying pollution, environmental degradation and consequent adverse health	In terms of Section 41 of the MPRDA, 2002 a mining permit holder must submit a financial provision to the DMRE that is sufficient to rehabilitate or manage the negative environmental impacts related to the mining activity.	Highly Desirable

1. SECURING ECOLOGICAL SUSTAINABLE DEVELOPMENT AND USE OF NATURAL RESOURCES			
	How will this development impact on the ecological integrity of the area?		
Question	Response	Level of Desirability	
effects and of preventing, controlling or minimising further pollution environmental damage or adverse health effects will be paid for by those responsible for harming the environment.			
Considering the need to secure ecological integrity and a healthy bio-physical environment, describe how the alternatives identified, resulted in the selection of the best practicable environmental option in terms of socio-economic considerations	 Please refer to: Part A(1)(g)(i) Details of the development footprint alternatives considered; Part A(1)(g)(iv)(1)(c) Description of specific environmental features and infrastructure on the site – Site Specific Socio-Economic Environment; Part A(1)(g)(vii) The positive and negative impacts that the proposed activity and alternatives will have on the environmental and the community that may be affected. 	Highly Desirable	
Describe the positive and negative cumulative socio-economic impacts bearing in mind the size, scale, scope and nature of the project in relation to its location and other planned developments in the area.	If the proposed mitigation measures and monitoring programs, as proposed in this document, is implemented, it is believed that the mining activities will not cause a cumulative socio-economic impact should the mining permit application be approved, seeing that there are no other rated activities in the vicinity.	Highly Desirable	

g) Motivation for the overall preferred site, activities and technology alternative.

The proposed site (Site Alternative 1) was identified as the preferred and only viable site alternative based on the following:

- The applicant only identified one alternative site for the proposed mining as this area is the only viable area due to the position of the mineral reserve.
- If the mining permission is approved, the landowner of the area will be contacted before any work begins to ensure the safety of the workers and the animals on the land. This was deemed the only site alternative due to the presence of the aggregate reserve.
- Haul roads will be extended as the open cast mining progresses and will be rehabilitated as part of the final reinstatement of the area and will be rehabilitated as part of the final reinstatement of the area.

The environmental impact assessment process assessed the feasibility of the proposed site alternative to identify fatal flaws that are deemed as severe as to prevent the activity continuing or warrant another site or project alternative. The outcome of the assessment showed that should the mitigation measures and monitoring programmes proposed in this document be implemented, no fatal flaws could be identified that prevents the activity continuing. Considering the above, the mining proposal was updated to incorporate the project related mitigation measures and monitoring programmes identified during the assessment process. The preferred development footprint was subsequently finalized and is depicted on the attached site activities plan (Appendix C).

h) Full description of the process followed to reach the proposed preferred alternatives within the site.

NB!! – This section is about the determination of the specific site layout and the location of infrastructure and activities on site, having taken into consideration the issues raised by interested and affected parties, and the consideration of alternatives to the initially proposed site layout.

i) Details of the development footprint alternatives considered.

With reference to the site plan provided as Appendix 4 and the location of the individual activities on site, provide details of the alternatives considered with respect to:

- (a) the property on which or location where it is proposed to undertake the activity;
- (b) the type of activity to be undertaken;
- (c) the design or layout of the activity;
- (d) the technology to be used in the activity;
- (e) the operational aspects of the activity; and
- (f) the option of not implementing the activity.

Site Alternative 1 (S1) (Preferred and Only Site Alternative): Site Alternative 1 entails the mining of an area that will be extending an existing quarry towards an undisturbed area of the farm within the GPS coordinates as listed in the table below:

	DEGREES, MINU	JTES, SECONDS	DECIMAL DEGREES		
NUMBER	LAT (S)	LONG (E)	LAT (S)	LONG (E)	
А	31°21'8,518"S	27°50'25,962"E	-31,352366°S	27,840545°E	
В	31°21'11,34"S	27°50'31,906"E	-31,35315°S	27,842196°E	
С	31°21'16,513"S	27°50'26,21"E	-31,354587°S	27,840614°E	
D	31°21'18,781"S	27°50'22,099"E	-31,355217°S	27,839472°E	
E	31°21'16,322"S	27°50'19,118"E	-31,354534°S	27,838644°E	
А	31°21'8,518"S	27°50'25,962"E	-31,352366°S	27,840545°E	

Table 6: GPS Coordinates of Site Alternative 1 (preferred and only site alternative)

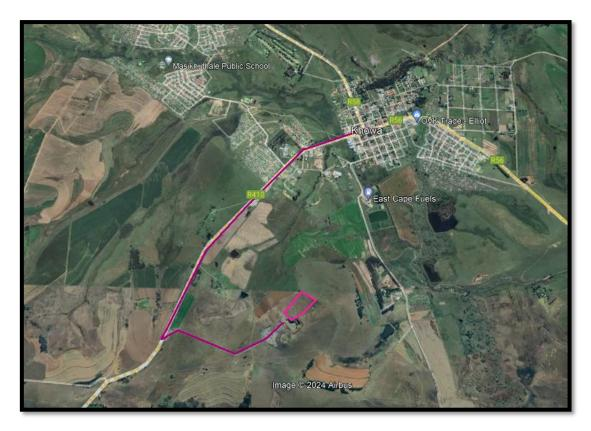


Figure 6: Satellite view showing the direction (purple line) to the proposed mining area (pink polygon) and proposed stockpile area (green polygon).

Site Alternative 1 was identified during the assessment phase of the environmental impact assessment, by the Applicant and project team, as the **preferred and only site**

alternative due to the presence of the aggregate reserve and was positioned to avoid crossing nearby drainage lines.

No-go Alternative: The no-go alternative entails no change to the *status quo* and is therefore a real alternative that needs to be considered. The aggregate to be mined from the proposed quarry will be sold to the building, road rehabilitation/maintenance and associated construction industry. If, however, the no-go alternative is implemented:

- the mineral resource on this land cannot be used by the applicant.
- the proposed employment opportunities will be lost;
- the diversification of aggregate sources, which would result in rising product costs, will not be advantageous to the residents or enterprises in Elliot/ Khowa.

In light of this, the no-go alternative was not deemed to be the preferred alternative.

ii) Details of the Public Participation Process Followed

Describe the process undertaken to consult interested and affected parties including public meetings and one on one consultation. NB the affected parties must be specifically consulted regardless of whether or not they attended public meetings. (Information to be provided to affected parties must include sufficient detail of the intended operation to enable them to assess what impact the activities will have on them or on the use of their land.

During this public participation process the relevant stakeholders and I&AP's will be informed of the project by means of an advertisement in Barkley East Report on 28 June 2024 and two on-site notices were placed at visible locations, one on the farm boundary fence at the entrance and another at the Sakhisizwe Local Municipality in Elliot.

A notification letter inviting comments on the DBAR over a 30-days commenting period (03 July 2024 – 05 August 2024) was sent to the landowner, neighbouring landowners, stakeholders and other I&AP that may be interested in the project. The comments received on the DBAR will be incorporated into the final Basic Assessment Report (FBAR) to be submitted to the DMRE for consideration. The following I&AP's and stakeholders will be informed of the project:

SURROUNDING LANDOWNERS & INTERESTED AND AFFECTED PARTIES	STAKEHOLDERS
AFFECTED PARTIES Surrounding landowners & lawful occupiers: Bonnie Brae Trust - Farm Ecowa 102 Remainig extent of Portion 19 Gerald Cloete – Farm Beeza 474 Portion nr 5 Unknown landowner - Farm Ecowa 102 Re of Portion 10 PROPATRADE 44 PTY LTD - Farm Ecowa 102 Portion 20 and 23 Jan Johan Roodt - Farm Ecowa 102 Portion 11	 Chris Hani District Municipality Sakhisizwe Local Municipality Department of Social Development Eastern Cape Department of Economic Development, Environmental Affairs and Tourism, Queenstown Department of Economic Development, Environmental Affairs and Tourism, East London Department of Labour Department of Rural Development and Agrarian Reform, Eastern Cape Department of Transport Department of Water and Sanitation Department of Public Works ESKOM South African Heritage Resources Agency South African National Roads Agency
I&AP'S AND STAKEHOLDERS THAT REGISTERED	 Eastern Cape Provincial Heritage Resources Authority Eastern Cape Parks and Tourism Agency
Any comments received on the draft BAR will be incorpo	rated into the final BAR.

Table 7: List of the I&AP's and stakeholders that were notified of the proposed aggregate mine project.

An advertisement was placed in the Barkley East Report on 28 June 2024 and two onsite notices were placed at visible locations, one on the farm boundary fence at the entrance and another at the Sakhisizwe Local Municipality in Elliot.

A 30-days commenting period will be allowed which expires on 05 August 2024. In accordance with the timeframes stipulated in the EIA Regulations, 2014 (as amended by GNR 326 effective 7 April 2017) the Draft Basic Assessment Report was compiled and will be distributed for comment and perusal to the I&AP's and stakeholders. A 30-day commenting period (03 July 2024 – 05 August 2024), will be allowed for perusal of the documentation and submission of comments. The comments received on the DBAR will be incorporated into the Final Basic Assessment Report (FBAR) to be submitted for decision making to DMRE.

iii) Summary of issues raised by I&APs

(Compile the table summarising comments and issues raised, and reaction to those responses)

Table 8: Summary of issues raised by IAPs

Interested and Affected Parties List the name of persons consulted in column, and Mark with an X where those who mus		Date Comments Received	Issues raised	EAPs response to issues as mandated by the applicant	Section and paragraph reference in this report where the issues and or response were incorporated.		
consulted were in fact consulted							
AFFECTED PARTIES	Х						
Landowner/s							
 Bonnie Brae Trust - the remaining extent of Portion 19 of farm Ecowa 102. 	x	There is an existi	ing lease agreement between the applicant and	the landowner. Please see the lease agreement in Ap	pendix E.		
Lawful occupier/s of the land							
N/A							
Landowners or lawful occupiers on adjacent properties	X						
Bonnie Brae Trust - Farm Ecowa 102 Remaining extent of Portion 19	х	X Any comments received on the draft BAR will be incorporated into the final BAR					
Gerald Cloete – Farm Beeza 474 Portion nr 5	х	X Any comments received on the draft BAR will be incorporated into the final BAR					
 Unknown landowner - Farm Ecowa 102 Remaining extent of Portion 10 	х	Any comments received on the draft BAR will be incorporated into the final BAR					
PROPATRADE 44 PTY LTD - Farm Ecowa 102 Portion 20 and 23	х	Any comments re	Any comments received on the draft BAR will be incorporated into the final BAR				

Interested and Affected Parties List the name of persons consulted in column, and Mark with an X where those who mu		Date Comments Received	Issues raised	EAPs response to issues as mandated by the applicant	Section and paragraph reference in this report where the issues and or response were incorporated.		
consulted were in fact consulted							
Jan Johan Roodt - Farm Ecowa 102 Portion 11	х	Any comments re	eceived on the draft BAR will be incorporated int	o the final BAR			
Municipal councillor							
Mr Sibongile Sotshongaye	х	Any comments re	eceived on the draft BAR will be incorporated int	o the final BAR.			
Municipality							
Sakhisizwe Local Municipality	х	X Any comments received on the draft BAR will be incorporated into the final BAR.					
Chris Hani District Municipality	х	Any comments received on the draft BAR will be incorporated into the final BAR.					
Organs of state (Responsible for infrastructure that may be affected Roads Department, Eskom, Telkom, DWA e							
Department of Transport and Public Works	X Any comments received on the draft BAR will be incorporated into the final BAR.						
Department of Public Works and Infrastructure;	х	Any comments received on the draft BAR will be incorporated into the final BAR.					
Eskom	х	Any comments re	Any comments received on the draft BAR will be incorporated into the final BAR.				

Interested and Affected Parties List the name of persons consulted in column, and Mark with an X where those who mu consulted were in fact consulted		Date Comments Received	Issues raised	EAPs response to issues as mandated by the applicant	Section and paragraph reference in this report where the issues and or response were incorporated.	
Communities N/A		No community w	rere identified within the study area.			
Dept. Land Affairs						
Department of Agriculture; X Any comments received on the draft BAR will be incorporated into the final BAR.						
Department of Agriculture Forestry and Fisheries;	x	Any comments received on the draft BAR will be incorporated into the final BAR.				
Traditional Leaders	N/A					
Dept. Environmental Affairs						
Department of Environmental Affairs and Development Planning - Queenstown	Any comments received on the draft BAR will be incorporated into the final BAR.					
Department of Environmental Affairs and Development Planning - East London		Any comments r	ceived on the draft BAR will be incorporated into the final BAR.			
Other Competent Authorities affected						
Department of Labour - Eastern Cape Provincial Office;	х	X Any comments received on the draft BAR will be incorporated into the final BAR.				
Department of Public Works and Infrastructure	х	Any comments received on the draft BAR will be incorporated into the final BAR.				

Interested and Affected Parties List the name of persons consulted in column, and		Date Comments Received	Issues raised	EAPs response to issues as mandated by the applicant	Section and paragraph reference in this report where the issues and or response were incorporated.			
Mark with an X where those who must consulted were in fact consulted	st be							
Department of Rural Development and X Any comments received on the draft BAR will be incorporated into the final BAR. Land Reform - Eastern Cape District Offices								
Department of Water and Sanitation	х	X Any comments received on the draft BAR will be incorporated into the final BAR.						
South African Heritage Resources Agency	х	Any comments received on the draft BAR will be incorporated into the final BAR.						
Department of Social Development	х	Any comments re	eceived on the draft BAR will be incorporated in	to the final BAR.				
Department of Economic Development and Tourism;	X Any comments received on the draft BAR will be incorporated into the final BAR.							
OTHER AFFECTED PARTIES								
		Any comments received on the draft BAR will be incorporated into the final BAR.						
N/A INTERESTED PARTIES								
INTERESTED PARTIES Any comments received on the draft BAR will be incorporated into the final BAR. N/A N/A								

iv) The Environmental attributes associated with the alternatives.

(The environmental attributes described must include socio-economic, social, heritage, cultural, geographical, physical and biological aspects)

(1) Baseline Environment

(a) Type of environment affected by the proposed activity.

(Its current geographical, physical, biological, socio-economic, and cultural character)

This section describes the biophysical, cultural and socio-economic environment that may be affected and the baseline conditions, which are likely to be affected by the proposed mining activity.

PHYSICAL ENVIRONMENT

CLIMATE

According to the weather online website, Elliot receives the lowest rainfall (4.4 mm) in August and the highest (196 mm) in December. The weather averages for the month of July, temperature averages around 17°c and at night it feels like 3°c.

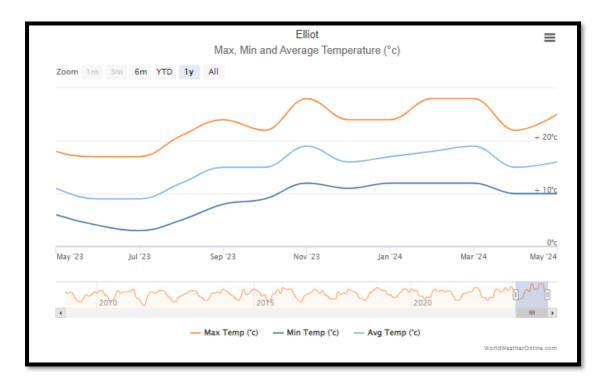


Figure 7: Statistical representation of the temperatures for the Elliot region (Chart obtained from <u>https://www.worldweatheronline.com/elliot-weather-averages/eastern-cape/za.aspx</u>).

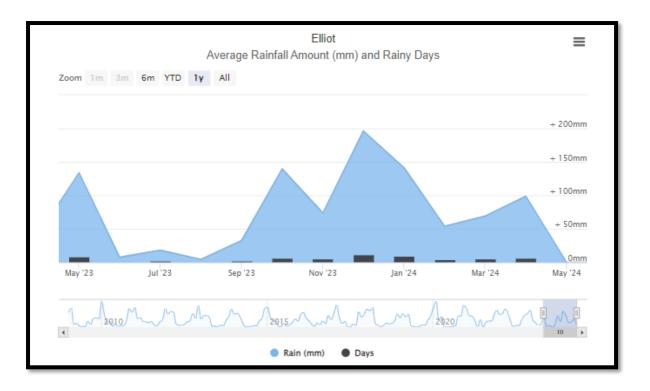


Figure 8: Statistical representation of the precipitation for the Elliot region (Chart obtained from <u>https://www.worldweatheronline.com/elliot-weather-averages/eastern-cape/za.aspx</u>).

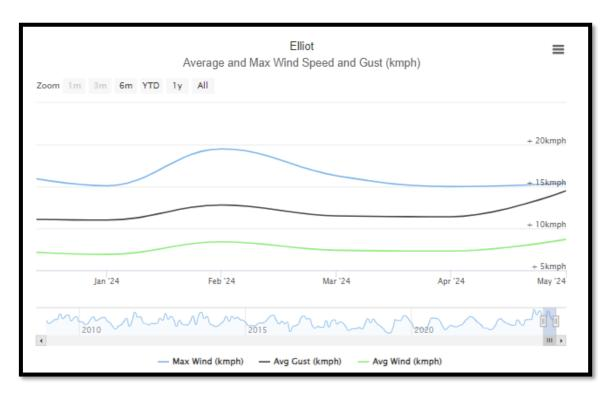


Figure 9: Statistical representation of the wind speed for the Elliot region (Chart obtained from https://www.worldweatheronline.com/elliot-weather-averages/eastern-cape/za.aspx)

According to the wind rose as presented on Windfinder.com the prevalent wind direction distribution of Elliot is in a north-westerly direction, with the average wind speed being between 12 knots as shown in the figure below.

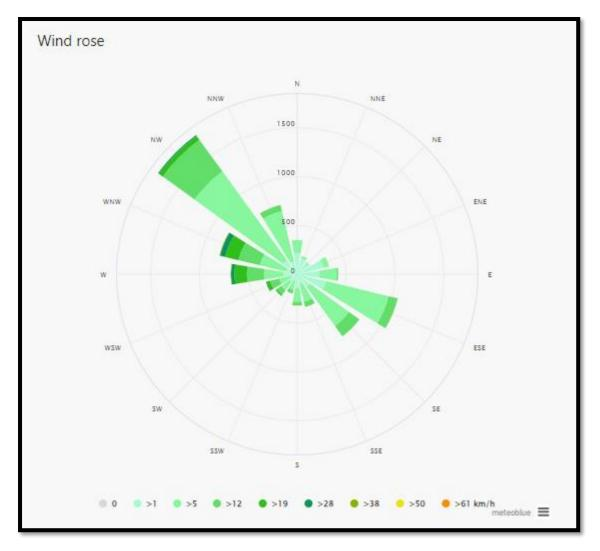


Figure 10: Image showing the dominant wind direction (first panel) and average wind speed over a 12 month period for the Elliot area (image obtained from https://www.meteoblue.com/en/weather/historyclimate/climatemodelled/khowa_south-africa_1005781)

TOPOGRAPHY

The natural topography of the proposed excavated area can be described as Moderately rolling and mountainous, much incised by river gorges of drier vegetation types and by forest and covered in forb-rich grassland dominated by short bunch grasses including *Themeda triandra and Tristachya leucothrix*. The elevation loss from the proposed mining footprint to the town of Elliot to be 95.7 m over 2.93 km.

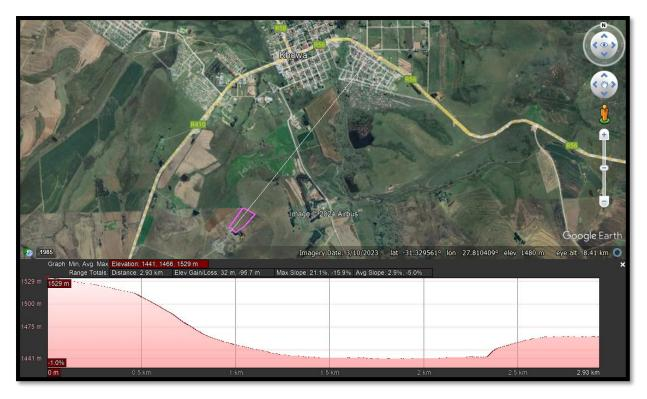


Figure 11: Elevation profile showing the topography between the proposed mining footprint (white line) and the town of Elliot (Image obtained from Google Earth).

VISUALB CHARACTERISTICS

The visual character of the surrounding areas mainly comprises of rural residential dwellings and agricultural setting. The aesthetic ambiance of the area is that of a rural area.

AIR AND NOISE QUALITY

The wind patterns in Elliot are somewhat influenced by seasonal variations. According to the wind statistics, the prevalent wind direction distribution of Elliot is in a north-western direction from July to October. The ambient noise levels of the surrounding area are low with the noise levels of the greater surrounding area are low representing that of a rural area.

GEOLOGY AND SOIL

Geology is dominated by mudstones and sandstones of the Tarkastad Subgroup and the Molteno Formation (Karoo Supergroup) as well as intrusive dolerites of Jurassic age. The dominant soils on the sedimentary parent material are well drained, with a depth of more than 800 mm and clay content from 15–55%, representing soil forms such as Hutton, Clovelly, Griffin and Oatsdale. On the volcanic parent material (dolerite) the soils are represented by forms such as Balmoral, Shortlands and Vimy. Most common land types Ac and Fa.




Figure 12: Indication of the simplified geology of the study area, where green represents the MOLTENO Formation. The proposed mining area is indicated by the purple polygon. (Image obtained from the Council for Geoscience)

HYDROLOGY

The proposed mining area falls within the upper reaches of the Mbashe Sub Water Management Area that is situated in the Mzimvubu to Kieskamma Water Management Area which is managed by the Department of Water and Sanitation (DWS). Water will be bought from a registered source and transported to site.

Water Management Area	Mzimvubu To Kieskamma
Sub Water Management Area	Mbashe
Quaternary Catchment	T11A
FEPA Status	FishFSA (No text above indicates no fresh water priority area status)

Table 9: Aquatic characteristics of the greater study area

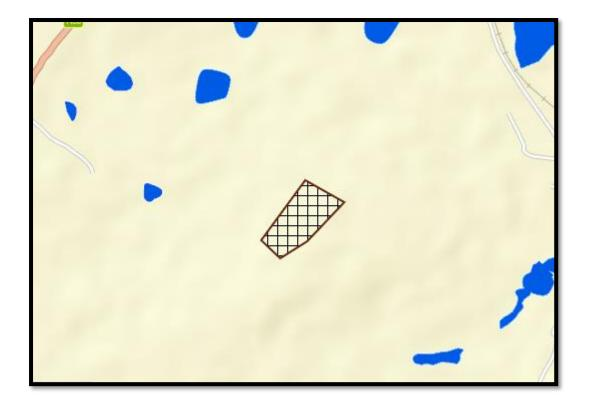


Figure 13: Map showing the proposed mining footprint (blue polygon) and surrounding wetlands (Image obtained from BGIS map viewer)

BIOLOGICAL ENVIRONMENT

MINING AND BIODIVERSITY

(Information extracted from the Mining and Biodiversity Guideline: Mainstreaming Biodiversity into the Mining Sector, Department of Environmental Affairs, Department of Mineral Resources, Chamber of Mines, 2013)

The Mining and Biodiversity Guideline, compiled by the South African Mining and Biodiversity Forum (SAMBF) provides the mining sector with a practical, user-friendly manual for integrating biodiversity considerations into planning processes and managing biodiversity during the developmental and operational phases of a mine, from exploration through to closure.

When the mining footprint is layered over the Mining and Biodiversity Map, as shown in the figure below, the area falls over an area of high risk for mining therefore the risk is seen to be significant. The Mining and Biodiversity Guideline's describes areas of high-risk biodiversity importance as: *"Critically endangered and endangered ecosystems."* The guideline notes that environmental screening, the EIA and specialists should focus on confirming the presence and significance of biodiversity features and provide a site-specific basis on which to apply the mitigation hierarchy to inform regulatory decision-making.



Figure 14: The Mining and Biodiversity importance map with the proposed mining footprint (green polygon). Dark brown – high biodiversity importance, high risk for mining, light brown – moderate biodiversity Importance, moderate risk for mining (image obtained from the BGIS Map Viewer – Mining Guidelines).

GROUNDCOVER

According to Mucina and Rutherford (2012) the vegetation type of the surrounding areas are known as Gs 10 Drakensberg Foothill Moist Grassland that support incised river gorges of drier vegetation types and by forest, and covered in forb-rich grassland dominated by short bunch grasses including *Themeda triandra and Tristachya leucothrix*.

Some of the important taxa found in this vegetation type include Graminoids: Diheteropogon filifolius (d), Elionurus muticus (d), Eragrostis capensis (d), E. chloromelas (d), E. curvula (d), E. plana (d), E. racemosa (d), Heteropogon contortus (d), Microchloa caffra (d), Monocymbium ceresiiforme (d), Panicum natalense (d), Rendlia altera (d), Sporobolus africanus (d), Themeda triandra (d), Trachypogon spicatus (d), Tristachya leucothrix (d), Agrostis lachnantha, Alloteropsis semialata subsp. eckloniana, Aristida junciformis subsp. galpinii, Brachiaria serrata, Digitaria tricholaenoides, Harpochloa falx, Hyparrhenia hirta, Panicum ecklonii, Paspalum dilatatum. Herbs: Helichrysum simillimum (d), Senecio retrorsus (d), Acalypha depressinerva, Ajuga ophrydis, Berkheya rhapontica subsp. aristosa, Conyza pinnata, Dicoma anomala, Euryops laxus, Haplocarpha scaposa, Helichrysum chionosphaerum, H. cooperi, H. herbaceum, H. nudifolium var. pilosellum, H. subglomeratum, H. umbraculigerum, Hesperantha ingeliensis, Kohautia amatymbica, Mohria caffrorum, Pentanisia prunelloides subsp. latifolia, Schistostephium crataegifolium, Sebaea sedoides var. schoenlandii, S. sedoides var. sedoides, Senecio asperulus, Vernonia natalensis,

Wahlenbergia undulata. Herbaceous Climber: Rhynchosia totta. Geophytic Herbs: Oxalis depressa (d), Cheilanthes deltoidea, C. hirta, Chlorophytum acutum, Disperis renibractea, Habenaria dregeana, H. lithophila, Haemanthus humilis subsp. hirsutus, Hesperantha coccinea, Hypoxis rigi¬dula var. pilosissima, Ledebouria sandersonii, Moraea modesta, Nerine bowdenii, Oxalis corniculata, Rhodohypoxis baurii var. platypetala, Watsonia pillansii, Xysmalobium tysonianum, Zantedeschia albomaculata subsp. albomaculata. Small Trees: Protea roupelliae subsp. roupelliae (d), Encephalartos ghellinckii. Low Shrubs: Anthospermum rigidum subsp. pumilum, Chrysocoma ciliata, Felicia filifolia subsp. filifolia, Gnidia kraussiana, Helichrysum odoratissimum, H. sutherlandii, Rhus discolor, Senecio burchellii.

The vegetation type is classified as least threatened. According to Mucina and Rutherford (2012), only 2–3% statutorily conserved in the uKhahlamba Drakensberg Park, Ntsikeni Wildlife Reserve as well as in the Karkloof, Mount Currie, Coleford, Fort Nottingham, Impendle, Ngeli, and Umgeni Vlei Nature Reserves. Almost 20% already transformed for cultivation, plantations and by urban sprawl. Alien woody species of Rubus and Acacia dealbata and Solanum mauritianum may become invasive in places. Erosion is very low (49%), low (28%) and moderate (17%).

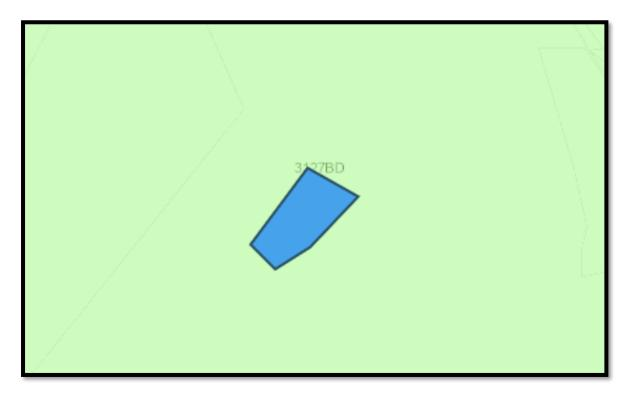


Figure 15: National vegetation cover map showing the mining area within the Gs 10 Drakensberg Foothill Moist Grassland (Image obtained from BGIS Map Viewer – National Vegetation Map).

FAUNA

Various small mammals and reptiles occur are likely to on the property. The fauna at the site will not be impacted by the proposed mining activities as they will be able to move away or through the site, without being harmed. Workers should be educated and managed to ensure that no fauna at the site is harmed. The study area falls over a property that is noted to be for agricultural use, should this mining permit be granted the landowner will be consulted prior to commencement of any activities to ensure that safety of animals and workers. Workers will be informed and managed to ensure that no fauna at the site is harmed. No poaching or hunting of animals will be allowed. All construction vehicles must adhere to a low-speed limit (<40km/h) to avoid collisions with susceptible species such as snakes and tortoises. Trenches and deep excavations should not be left open for extended periods of time as fauna may fall in and become trapped in them. Trenches which are exposed should contain soil ramps allowing fauna to escape the trench.

HUMAN ENVIRONMENT:

CULTURAL AND HERITAGE ENVIRONMENT

The South African Heritage Resources Agency (SAHRA) compiled the Palaeontological (fossil) Sensitivity Map (PSM) to guide developers, heritage officers and practitioners in screening paleontologically sensitive areas at the onset of a project. When the footprint of the earmarked mining area is placed on the PSM, the SAHRIS palaeo-sensitivity map (see https://sahris.sahra.org.za/map/palaeo) indicates that half of the footprint of the proposed quarry is located in an area of very high palaeontological sensitivity which requires a field assessment and protocol for finds (as presented in the figure below).



Figure 16: Screenshot from the SAHRIS palaeo-sensitivity map showing the location of the proposed mining area (yellow star) straddling an area of insignificant/zero (blue) palaeontological sensitivity (Source: https://sahris.sahra.org.za/map/palaeo).

SOCIO-ECONOMIC ENVIRONMENT

(Information extracted from the Sakhisizwe Local Municipality Integrated Development Plan – 2022-2027)

The proposed mining area is located within ward 1 of the Sakhisizwe Local Municipality. Sakhisizwe Local Municipality is one of the nine local municipalities which falls under the jurisdiction of Chris Hani District Municipality. The main administrative centre is located in Cala (Ward 5). Khowa (Ward 1) serves as a secondary administrative centre with some officers like budget and treasury located there.

Total population

Population statistics is important when analyzing an economy, as the population growth directly and indirectly impacts employment and unemployment, as well as other economic indicators such as economic growth and per capita income.

Table 10: Total Population - Sakhisizwe, Chris Hani, Eastern Cape and National Total, 2011-2021 (Numbers Percentage)

	Sakhisizwe	Chris Hani	Eastern Cape	National Total	Sakhisizwe as % of district municipality	Sakhisizwe as % of province	Sakhisizwe as % of national
2011	63,300	817,000	6,690,000	52,000,000	7.7%	0.95%	0.12%
2012	63,400	820,000	6,750,000	52,800,000	7.7%	0.94%	0.12%
2013	63,500	824,000	6,810,000	53,700,000	7.7%	0.93%	0.12%
2014	63,800	829,000	6,880,000	54,500,000	7.7%	0.93%	0.12%
2015	64,100	835,000	6,950,000	55,300,000	7.7%	0.92%	0.12%
2016	64,600	841,000	7,020,000	56,200,000	7.7%	0.92%	0.11%
2017	65,000	848,000	7,100,000	57,000,000	7.7%	0.92%	0.11%
2018	65,600	856,000	7,180,000	57,900,000	7.7%	0.91%	0.11%
2019	66,100	864,000	7,250,000	58,800,000	7.6%	0.91%	0.11%
2020	66,700	872,000	7,330,000	59,600,000	7.6%	0.91%	0.11%
2021	67,100	879,000	7,400,000	60,300,000	7.6%	0.91%	0.11%
			Average	Annual growth			
2011-2021	0.59%	0.73%	1.01%	1.50%			

With 67 100 people, the Sakhisizwe Local Municipality housed 0.1% of South Africa's total population in 2021. Between 2011 and 2021 the population growth averaged 0.59% per annum which is more than half of the growth rate of South Africa as a whole (1.50%). Compared to Chris Hani's average annual growth rate (0.73%), the growth rate in Sakhisizwe's population at 0.59% Was very similar than that of district municipality.

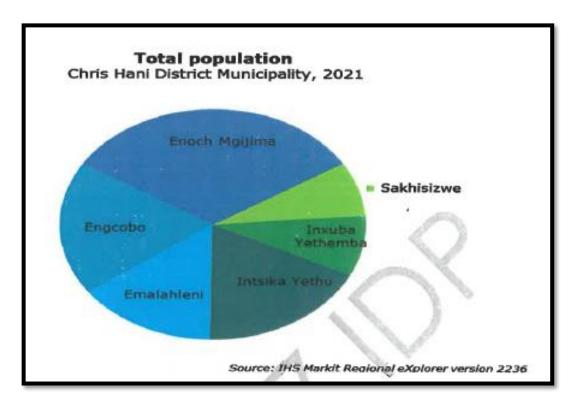


Figure 17: Total Population - Sakhisizwe and the rest of Chris Hani District Municipality, 2021 (Percentage)

Population by group, gender and age

The total population of a region is the total number of people within that region measured in the middle of the year. Total population can be categorized according to the population group as well as the subcategories of age and gender. The population groups include African, White, Coloured and Asian with the Asian group includes all people originating from Asia India and China. The age subcategory divides the population into five year cohorts, e.g. 0-4, 5-9, 10-13 etc.

Table 11: Population by Gender – Sakhisizwe and the rest of Chris Hani District Municipality, 2021 (Number)

TABLE 4.	Male	Female	Total
Sakhisizwe	33,054	34,078	67,131
Inxuba Yethemba	36,145	38,248	74,393
Intsika Yethu	76,973	80,901	157,873
Emalahleni	62,863	67,102	129,965
Engcobo	77,564	88,516	166,080
Enoch Mgijima	137,419	146,342	283,761
Chris Hani	424,018	455,186	879,204

Source: IHS Markit Regional eXplorer version 2236

Sakhisizwe Local Municipality's male/female split In population was 97.0 male per 100 females in 2021. The Sakhisizwe Local Municipality Appears to be a fairly stable population with the share of female population being very similar to the national average. In total there were 34100 (50.76%) females and 33000 (49.24%) males. This is different from the Chris Hani District Municipality as whole with the female population counted 455000 which constitutes 51.77% of the total population of 879 000.

Table 12: Population by Population Group, Gender and Age - Sakhisizwe Local Municipality, 2021 (Number)

red	Colou	te	Whi	can	Afri	TABLE 6.
Male	Female	Male	Female	Male	Female	
43	36	8	38	3,840	3,650	00-04
42	24	43	23	3,340	3,230	05-09
12	19	13	26	3,430	3,580	10-14
14	24	12	12	3,360	2,820	15-19
17	28	12 5	12 12	2,850	2,390	20-24
33	24	34	.19	3,310	2,540	25-29
18	9	13	30	3,410	2,560	30-34
10	17	40	25	2,260	2,160	35-39
13	18	33	26	1,550	1,530	40-44
30	9	7	22	915	1,360	45-49
6	17	22	34	739	1,390	50-54
12	12	35	26	859	1,380	55-59
11	11	29	16	777	1)690	60-64
0	11	17	19	682	1,020	65-69
9	0	11	11	495	877	70-74
5	4	5	10	512	1,230	75+
273	263	325	349	32,300	33,400	Total

Economy

The economic state of Sakhisizwe Local Municipality is put in perspective by comparing it on a special level with its neighboring locals, Chris Hand District Municipality, Eastern Cape province and South Africa.

The Sakhisizwe Local Municipality Does not function in isolation from Chris Hani, Eastern Cape Province, South Africa And the world and now more than ever it is crucial to have reliable information on its economy for effective planning. Information is needed that will empower the municipality to plan and implement policies that will encourage the social development and economic growth of the people and industries in the municipality respectively.

Gross Domestic Product by region (GDP - R)

The Gross Domestic Product (GDP), an important indicator of economic performance is used to compare economies and economic states.

Gross Domestic Product by Region (GDP-R) represents the value of all goods and services within the region, over a period of one year, plus taxes and minus subsidies.

GDP-R can be measured using either current or constant prices with the current prices measures the economy and actual Rand and constant prices measures the economy by removing the effects of inflation and therefore captures the real growth in volumes as if prices were fixed in a given base year.

TABLE 1	Sakhisizwe	Chris Hani	Eastern Cape	National Tota	Sakhisizwe as % of district municipality	Sakhisizwe as % of province	Sakhisizwe as 9 of national
2011	1.2	20.1	255.4	3,327.0	5.8%	0.46%	0.04%
2012	1.3	22.5	283.4	3,566.4	5.8%	0.46%	0.04%
2013	1.4	24.3	305.7	3,868.6	5.8%	0.46%	0.04%
2014	1.5	26.1	326.3	4,133.9	5.8%	0.47%	0.04%
2015	1.7	28.3	352.9	4,420.8	5.8%	0.47%	0.04%
2016	1.8	30.1	373.2	4,759.6	5.9%	0.47%	0.04%
2017	1.9	32.3	400.4	5,078.2	5.9%	0.47%	0.04%
2018	2.0	34.0	421.2	5,357.6	5.9%	0.47%	0.04%
2019	2.1	35.2	435.6	5,605.0	5.9%	0.48%	0.04%
2020	2.0	34.4	423.5	5,521.1	5.9%	0.48%	0.04%
2021	2.2	37.7	467.8	6,206.3	5.9%	0.48%	0.04%

Table 13: Gross Domestic Product(GDP) - Sakhisizwe, Chris Hani, Eastern Cape and National Total, 2011-2021 (R Billions, Current prices)

Source: IHS Markit Regional eXplorer version 2236

With a GDP of R2.23 billion in 2021 (up from R 1.18 billion in 2011), the Sakhisizwe Local Municipality contributed 5.91% to the Chris Hani District Municipality GDP of R 37.7 billion in 2021

increasing in the share of the Chris Hani from 5.84% in 2011. The Sakhisizwe Local Municipality contributes 0.48% to the GDP of Eastern Cape Province and 0.04% the GDP of South Africa which had a total GDP of R 6.21 trillion in 2021 (as measured in nominal or current prices). It's contribution to the national economy stayed similar in importance from 2011 when it contributed 0.04% to South Africa, but it is lower than the peak of 0.04% in 2015.

Table 14: Gross Domestic Product (GDP) - Sakhisizwe, Chris Hani, Eastern Cape and National Total, 2011-
2021 (Annual Percentage Change, Constant 2010 Prices)

TABLE 14.	Sakhisizwe	Chris Hani	Eastern Cape	National Total
2011	2.5%	3.1%	3.3%	3.2%
2012	1.9%	2.0%	2.0%	2.4%
2013	1.0%	1.3%	1.4%	2.5%
2014	2.0%	1.6%	0.7%	1.4%
2015	2.2%	1.7%	1.0%	1.3%
2016	1.0%	1.0%	0.8%	0.7%
2017	1.4%	1.2%	0.5%	1.2%
2018	0.9%	1.1%	1.0%	1.5%
2019	0.5%	0.2%	-0.1%	0.1%
2020	-5.1%	-5.7%	-6.6%	-6.4%
2021	3.4%	3.6%	4.9%	4.9%
Average Annual growth 2011-2021	0.89%	0.76%	0.55%	0.91%

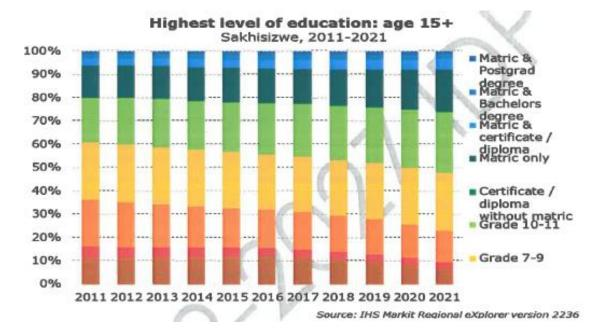
Source: IHS Markit Regional eXplorer version 2236

In 2021 the successes were local municipality achieved an annual growth rate of 3.37% which is significantly lower than the GDP growth than the eastern K province 4.93% but is lower than that of South Africa read it 2021 GDP growth rate 4.91%. Contrary to the short term growth rate of 2021 the longer term average growth rate of Sakhisizwe (0.89%) is very similar than that of South Africa (0.91%).

Education Levels

Go to coaching is important to the economic growth in a country and the development of its industries, providing a trained workforce and skilled professionals required.

The education measure represents the highest level of education of an individual, using the 15 years an older age category. (According to the United States definition of education, one is an adult when 15 years or older. IHS uses discards of points to allow for cost country comparisons. Furthermore, the age of 15 is also the legal age at which children may leave school in South Africa).



Within Sakhisizwe Local municipality, the number of people without any schooling degreased from 2011 to 2021 with an average annual rate of -3.89%, while the number of people within the 'matric only' category increased from 4700 to 6910. The number of people with matric and a certificate/diploma increased with an average annual rate of 6.11%, with the number of people with a 'matric or a bachelor's' increasing average annual rate of 1.96%. Other all improvement in the level of education is visible with an increase in the number of people with matric or higher education.

(b) Description of the current land uses

The remaining extent of Portion 19 of farm Ecowa 102 is situated in a rural setting. The nearest settlements to the proposed mining area is Elliot that is approximately 2 km away. The land use of the proposed mining area on the property mainly comprises of inactive agricultural land.

The main land use of the surrounding properties is agricultural. The following table provides a description of the land uses and/or prominent features that currently occur within a 500 m radius of the proposed site:

LAND USE CHARACTER	YES	NO	DESCRIPTION
Natural area	YES	-	The study area is surrounded by natural areas used for agricultural (small holding) purposes.
Low density residential	-	NO	
Medium density residential	-	NO	
High density residential	-	NO	
Informal residential	-	NO	
Retail commercial & warehousing	-	NO	
Light industrial	-	NO	
Medium industrial	-	NO	
Heavy industrial	-	NO	
Power station	-	NO	
High voltage power line	-	NO	
Office/consulting room	-	NO	
Military or police base / station / compound	-	NO	
Spoil heap or slimes dam	-	NO	
Quarry, gravel or borrow pit	YES	-	There is an adjacent to the proposed mining area.
Dam or reservoir		NO	
Hospital/medical centre	-	NO	
School/ crèche	-	NO	
Tertiary education facility		NO	
Church	-	NO	
Old age home	-	NO	
Sewage treatment plant	-	NO	
Train station or shunting yard	-	NO	
Railway line	-	NO	
Major road (4 lanes or more)	-	NO	
Airport	-	NO	
Harbour	-	NO	
Sport facilities	-	NO	
Golf course	-	NO	
Polo fields	-	NO	
Filling station	-	NO	
Landfill or waste treatment site	-	NO	
Plantation	-	NO	
Agriculture	-	NO	The proposed footprint is inactive but stil forms part of an agricultural active farm.
River, stream or wetland	-	NO	All aquatic features are further than 500m away
Nature conservation area	-	NO	
Mountain, hill or ridge	YES	-	The mining area is located on a hilltop
Museum	-	NO	

Table 16: Land uses and/or prominent features that occur within 500 m radius of S1.

	VEC	NO	DESCRIPTION
LAND USE CHARACTER	YES	NO	DESCRIPTION
Historical building	-	NO	
Protected Area	-	NO	
Graveyard	-	NO	
Archaeological site	-	NO	
Other land uses (describe)	-	NO	

(c) Description of specific environmental features and infrastructure on the site.

SPECIFIC ENVIRONMENTAL FEATURES

SITE SPECIFIC TOPOGRAPHY

As mentioned earlier, the natural topography of the proposed excavated area can be described as Moderately rolling and mountainous, much incised by river gorges of drier vegetation types and by forest, and covered in forb-rich grassland dominated by short bunch grasses including *Themeda triandra and Tristachya leucothrix*. The figure below shows the elevation loss from the nearest road to the other side if the hill of the proposed mining footprint to be 21.2m over 430 m.



Figure 18: Elevation profile of the proposed mining footprint (Image obtained from Google Earth).

SITE SPECIFIC VISUAL CHARACTERISTICS

The proposed mining activities will be visible within close proximity (± 1 km radius) of the footprint. However, as one moves away the visibility of the area greatly lessens. The figure below shows the viewshed analysis for the footprint within a ± 10 km radius. The green shaded

areas show the positions from where the mining area will be visible. From this analysis it is proposed that the visual impact of the proposed gravel mining operation will be of low significance, especially as no permanent structures will be constructed.

Upon closure, the quarry will be sculpted into gentle undulations, creating a minor landscape feature with a series of slopes and benches. Although the proposed mining area will be visible within a ± 10 km radius, the visual impact will decrease as the distance between the development and the observer increases. The small scale of the proposed operation, combined with mining within an existing excavation area, contributes to its low visual significance. If the Applicant successfully rehabilitates the mining area upon closure, no additional residual visual impact is expected. Given the impracticality of importing large volumes of fill material to restore the quarry to its original topography, the rehabilitation plan focuses on rendering the quarry safe and minimising its visual impact. The site must be rehabilitated to reduce the visual impact on the aesthetic value of the area to the minimum, ensuring that it blends seamlessly with the surrounding landscape.



Figure 19: Viewshed of the proposed mining footprint where the green shaded areas shows the positions from where the mining area (Proposed mining area) will be visible. (Image obtained from Google Earth).

SITE SPECIFIC AIR AND NOISE QUALITY

The residential dwellings nearest to the proposed footprint is approximately 2 km away (north). Emission into the atmosphere is controlled by the National Environmental Management: Air Quality Act, 2004. The proposed mining activity does not trigger an application in terms of the said act. The proposed activity will contribute the emissions mechanical mining equipment to the receiving environment for the duration of the operational phase. Should the permit holder implement the mitigation measures proposed in this document and the EMPR the impact on the air quality of the surrounding environment is deemed to be of low significance and compatible with the current land use.

The potential impact on the noise ambiance of the receiving environment is expected to be of low significance. The distance of the proposed mining area from residential infrastructure further lessens the potential noise impact.

SITE SPECIFIC GEOLOGY AND SOIL

As per the geological study done on the adjacent mining permit by Stellenryck Environmental Solutions, a definite dolerite deposit is present in the area, although the exact depth thereof is unknown. From all the geological, topographical and environmental data available, the likelihood that the dolerite intrusion present is in the form of sill or a saucer shaped sheet, is high. This is supported by the topographical factors, dip of the dolerite, lateral extent (present, although limited) of the intrusion and by the 3126 Queenstown Geological Survey Sheet. Two distinctive sets of joints were observed in the study area, striking northwest-southeast and northeast-southwest respectively, with constant dihedral angles of approximately 90°, resulting in an orthogonal joint system.

SITE SPECIFIC HYDROLOGY

(information obtained from Stellenryck Environmental Solutions Final Environmental Impact Assessment & Final Management Plan (2016))

As mentioned earlier, the proposed mining area falls within the upper reaches of the Mbashe Sub Water Management Area that is situated in the Mzimvubu to Kieskamma Water Management Area which is managed by the Department of Water and Sanitation (DWS). The proposed mining area does not fall within 500 m from a wetland and does not necessitate a Water Use License Application.

As shown in the figure below, an artificial wetland is located approximately 510 m from the proposed mining area, however this is an extension of an existing mining operation for which the finding as per the initial assessment done for the mining were that the mining site does not host any off-stream wetlands hence the proposed development will impose a zero impact on sensitive aquatic systems. The area to the northeast of the proposed mine areas hosts a

wetland system, however this wetland has been completely transformed and impacted on by agricultural activities, as the wetland has been ploughed and used as cultivation areas.

Should the permit holder implement the mitigation measures proposed in this document and the EMPR the impact on the hydrology of the surrounding environment is deemed to be of low significance and compatible with the current land use.

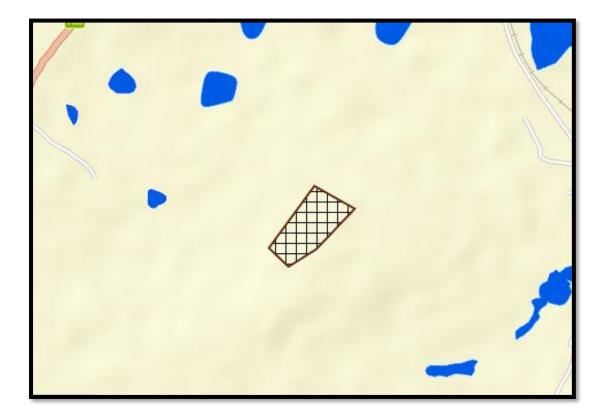


Figure 20: Map showing the proposed mining footprint (red polygon) and the surrounding artificial wetlands. (Image obtained from BGIS map viewer)

According to the screening report, the proposed area falls within an aquatic Ecological Support Area 1. However, given the transformed nature of the surrounding land, this conservation status would hardly be applicable anymore. It remains important that sediment deposition down slope be mitigated as best as possible.

In terms of the Eastern Cape Biodiversity Conservation Plan, Ecological Support Areas (ESAs) can be described as:

Maintain ecological function within the localised and broader landscape. A functional state in this context means that the area must be maintained in a semi-natural state such that ecological function and ecosystem services are maintained.

For areas classified as ESA1, the following objectives apply:

- These areas are not required to meet biodiversity targets, but they still perform essential roles in terms of connectivity, ecosystem service delivery and climate change resilience.
- These systems may vary in condition and maintaining function is the main objective, therefore:
 - Ecosystems still in natural, near natural state should be maintained.
 - o Ecosystems that are moderately

SITE SPECIFIC MINING AND BIODIVERSITY CONSERVATION AREAS

The Mining and Biodiversity Guideline, compiled by the South African Mining and Biodiversity Forum (SAMBF) provides the mining sector with a practical, user-friendly manual for integrating biodiversity considerations into planning processes and managing biodiversity during the developmental and operational phases of a mine, from exploration through to closure.

When the mining footprint is layered over the Mining and Biodiversity Map, as shown in the figure below, the area falls over an area of high risk for mining therefore the risk is seen to be significant. The Mining and Biodiversity Guideline's describes areas of high-risk biodiversity importance as: *"Critically endangered and endangered ecosystems."* The guideline notes that environmental screening, the EIA and specialists should focus on confirming the presence and significance of biodiversity features and provide a site-specific basis on which to apply the mitigation hierarchy to inform regulatory decision-making.

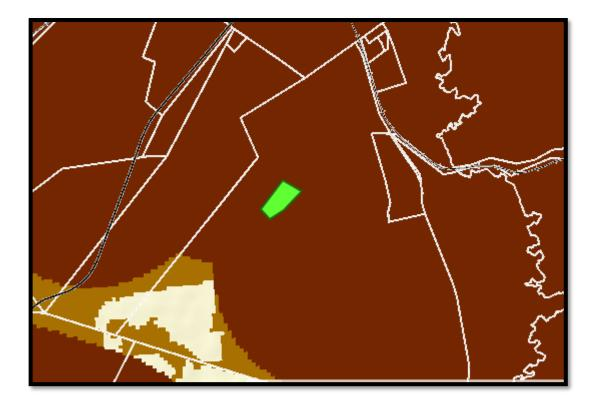


Figure 21: The Mining and Biodiversity importance map with the proposed mining footprint (green polygon). Dark brown – high biodiversity importance, high risk for mining, light brown – moderate biodiversity Importance, moderate risk for mining (image obtained from the BGIS Map Viewer – Mining Guidelines

SITE SPECIFIC GROUNDCOVER

The site-specific information is based on the Botanical Report by Stellenryck Environmental Solutions, conducted for the existing quarry operation. The new application area directly borders the existing quarry and comprises the same vegetation type and ground cover as described in the report. Consequently, all findings and recommendations from the Botanical Report are applicable to the new application area and should be implemented accordingly.

Thus, as per the botanical report (Appendix M1), some individuals of *Boophone disticha* and *Aloe maculate* were present on the adjacent site. A permit with reference to the PNCO is required for some of the species identified on site. The *Boophone* individuals are found scattered along the North-Eastern face of the hill and the Aloes are found in a small cluster along the rocky outcrops on the North-Western crest of the hill.

Attempts must be made to translocate the *Boophone* and *Aloe* species found in the area. The process should not be too complicated provided that they are transplanted to an area with similar properties.

The few other species found on site are characteristic of grassland vegetation. The species diversity is hampered to some extent due to the periodic grazing that impacts this area and are classified as species of least concern (LC)



Figure 22: Identification photos of Boophone disticha (left photo) and Aloe maculate (right photo) (images obtained from google images)

The botanical specialist recommended that the mining area will be reclaimed to a grass cover and used for grazing. The nature of the soil on site and the post mining land use would require a seed mixture that includes palatable and less palatable species to facilitate in protection against wind and soil erosion. Disturbed areas can be re-vegetated with a grass cover by seeding with an appropriate mixture of:

- Eragrostis curvula
- Eragrostis chloromelas
- Cynodon dactylon
- Sporobolus africanus
- Digitaria trichalaenoides
- Panicum maximum
- Chloris Gayana Soil stabilizer
- Themeda triandra Fire resistant
- Hyparrhenia hirta Less palatable and drought resistant and protects and stabilise soil.
- Heteropogon contortus Less palatable and hardy grass that can grow in poor soil
- Trachypogon spicatus Protection against soil erosion

It is recommended that some tree species be planted on the benches in the excavation during the rehabilitation process. Individual tree species can be planted with distances no less than 5-10m apart.

The following species are found in the indigenous forests in the Transkei and will provide unique ecosystem functions:

- Euphorbia grandidens
- Buxus macowanni
- Capparis tomentosa
- Coddia rudis
- Ptaeroxylon obliquum
- Nuxia floribunda

All of the above species can be obtained with some effort. For every tree a hole $(0,5 \times 0,5 \times 0,5m)$ must be prepared by digging out some of the soil and filling it with a 75:25 mixture of good topsoil and compost and very light application 2:3:2. Before the plant is introduced the soil mixture must be watered well. Once planted, and the remainder of the soil introduced, the trees must be watered again and be repeated at least evert week for 2 months. Specimens of at least 1m high should be used to expedite the mitigation of visual impact.

All topsoil that is available should be collected and properly stockpile to be used for the vegetation/ rehabilitation of the mining area after completion. The topsoil will include seeds of the ground cover and herbaceous species normally found in the area. Due to the presence of the invasive species and alien species the top soil would also contain some of these seeds and it is thus very important to routinely check the area during and after the rehabilitation of the mine for these species and to immediately remove any new plants that should establish. To counteract the rapid erosion that occurs in this region vegetation cover should be established as soon as possible.

Due to the agricultural activities that dominate the area and the primary landuse on site being grazing the site has been slightly transformed and it still hosts grassland species expected in this vegetation type. The proposed activity would, temporarily, completely transform the area. Given the information collected for this report this will not have a significant impact on floral biodiversity provided that the *Boophone* and *Aloe* species are transplanted. The post mining revegetated grassland within fill planting in the excavation and the potential water collection will result in a valuable resource for travelling faunal species.

SITE SPECIFIC FAUNA

(information obtained from Stellenryck Environmental Solutions Final Environmental Impact Assessment & Final Management Plan (2016))

Various small mammals and reptiles occur are likely to on the property. The fauna at the site will not be impacted by the proposed mining activities as they will be able to move away or through the site, without being harmed. Workers should be educated and managed to ensure that no fauna at the site is harmed. The study area falls over a property that is noted to be operational game farms, should this mining permit be granted farm owner will be consulted prior to commencement of any activities to ensure that safety of animals and workers. Workers will be informed and managed to ensure that no fauna at the site is harmed. No poaching or hunting of animals will be allowed. All construction vehicles must adhere to a low-speed limit (<40km/h) to avoid collisions with susceptible species such as snakes and tortoises. Trenches and deep excavations should not be left open for extended periods of time as fauna may fall in and become trapped in them. Trenches which are exposed should contain soil ramps allowing fauna to escape the trench.

According to Zoological Report (Appendix M1) done on the adjacent quarry, animals in the proposed mining area will have ample time to relocate to adjacent regions once mining activities commence. The noise generated from mining, drilling, blasting, and vehicle movement will drive most animals to relocate during the mining period. However, the migration patterns and species diversity in the surrounding land will gradually be restored, particularly during nighttime hours when some species have adapted to nocturnal behaviour due to

agricultural and human activities. Animals are expected to return to these areas over weekends and during non-mining periods, resulting in a minimal direct impact on wildlife.

Two endangered bird species, the Cape vulture (Gyps coprotheres) and the Grey crowned crane (Balearica regulorum), inhabit the area. The Cape vulture, classified as Endangered by the IUCN Red Data List and NEMBA (TOPS), faces threats from food supply shortages, contamination (poisoning), electrocution on power lines, habitat loss, and unsustainable harvesting for traditional and medicinal uses. There is a vulture feeding site provided by Andrew's abattoir located about 1.3 kilometers southeast of the proposed mining area. However, the site was found to be poorly manager, with plastic debris and decomposing animals present. Some cattle carcasses with ear tags, and potentially treated with fatal drugs like diclofenac, pose additional risks to Cape vultures. Despite these issues, Cape vultures will continue to visit this site to feed.

The Grey crowned crane, also classified as Endangered by the IUCN Red Data List and NEMBA (TOPS), prefers wetlands, marshes, and irrigated areas adjacent to grasslands and agricultural lands. This species is unlikely to be impacted by the proposed mining activities as they favour agricultural lands and grasslands near wetlands for breeding.

Habitat loss and fragmentation are major contributors to the decline in species diversity. Therefore, wildlife corridors are essential for ensuring connectivity between habitats, allowing safe movement of animals. These corridors, which can be linear bush clumps, riparian zones along rivers, or drainage lines, facilitate migration and colonization of new areas while providing protection from humans and predators.

There are no significant wildlife corridors near the proposed mining area. Approximately 1.5 kilometers west is the Slang River, whose riparian zone may offer some protection and forage for animals, though it is largely surrounded by agricultural activities. A drainage line 1 kilometer south and a small artificial wetland 500 meters northwest of the proposed mine may also serve as potential refuge areas. Additionally, about 300 meters west of the proposed mining area, there is a region with brush or trees that may offer shelter and forage for some animal species. While these are not defined corridors, they could serve as temporary refuge areas for wildlife.

SITE SPECIFIC CULTURAL AND HERITAGE ENVIRONMENT

(information obtained from Stellenryck Environmental Solutions Final Environmental Impact Assessment & Final Management Plan (2016))

According to the Archaeological Desktop study (Appendix M3), little systematic archaeological research has been conducted within the immediate area of the proposed development. Most previous archaeological research has focused on the wider regions of the north-eastern Cape, to the west of the proposed development.

Several relevant archaeological and heritage impact assessments have been conducted in the broader region, identifying numerous Middle and Later Stone Age artifact scatters and sites. These assessments have also found evidence of Iron Age agropastoralist occupation and interaction, indicated by the presence of broken earthenware, potsherds, and associated cultural materials and settlement patterns.

SITE SPECIFIC INFRASTRUCTURE

There is an existing mining permit adjacent to the proposed area consisting of relevant mining equipment such as excavators, site office, weigh bridge etc.

During the environmental impact assessment process, the feasibility of the proposed site was assessed to identify fatal flaws that are deemed as severe as to prevent the activity continuing or warrant a site or project alternative. The outcome of the assessment showed that should the mitigation measures and monitoring programmes proposed in this document be implemented, no fatal flaws could be identified that prevents the activity continuing.

(d) Environmental and current land use map.

(Show all environmental and current land use features)

The environmental and current land use map is attached as Appendix D.

v) Impacts and risks identified including the nature, significance, consequence, extent, duration and probability of the impacts, including the degree to which these impacts

(Provide a list of the potential impacts identified of the activities described in the initial site layout that will be undertaken, as informed by both the typical known impacts of such activities, and as informed by the consultations with affected parties together with the significance, probability, and duration of the impacts. Please indicate the extent to which they can be reversed, the extent to which they may cause irreplaceable loss of resources, and can be avoided, managed or mitigated.)

The following potential impacts were identified of each main activity in each phase of the proposed project. The significance rating was determined using the methodology as explained under *vi*) *Methodology Used in Determining and Ranking the Significance*. The impact rating listed below was determined for each impact **prior** to bringing the proposed mitigation measures into consideration. The degree of mitigation indicates the possibility of partial, full or no mitigation of the identified impact.

SITE ESTABLISHMENT & INFRASTRUCTURE DEVELOPMENT:

Alteration of the agricultural sense of place

									Ş	Significance	9	
								Low	Low- Medium	Medium	Medium- High	High
Severity	Duration	Extent	Consequence	Probability	Frequency	Likelil	nood	1 - 4.9	5 - 9.9	10 - 14.9	15 – 19.9	20 - 25
Rating: M	edium		Site Layout Alte	ernative 1			Degr	ee of M	tigation: No	one		
2	3	1	1.6	5	5	5		8				

Visual intrusion as a result of site establishment

									ę	Significance	9	
								Low	Low- Medium	Medium	Medium- High	High
Severity	Duration	Extent	Consequence	Probability	Frequency	Likelił	nood	1 - 4.9	5 - 9.9	10 - 14.9	15 – 19.9	20 - 25
Rating: M	edium		Site Layout Alte	ernative 1			Degr	ee of Mi	itigation: No	one		
2	4	1	2.3	3	5	4		9.2				

Potential impact on fauna within the footprint rea

									ę	Significance	•	
									Low-		Medium-	
								Low	Medium	Medium	High	High
			Consequence					1 -		10 - 14.9	15 –	20 -
Severity	Duration	Extent		Probability	Frequency	Likelił	nood	4.9	5 - 9.9	10 - 14.9	19.9	25
Rating: M	edium		Site Layout Alte	ernative 1			Degr	ee of Mi	itigation: No	one		
2	4	1	2.3	4	3	3.5		8				

Potential impact on vegetation and listed and/or protected plant species.

									ę	Significance	•	
									Low-		Medium-	
								Low	Medium	Medium	High	High
			Consequence					1 -		10 110	15 –	20 -
Severity	Duration	Extent	•	Probability	Frequency	Likelih	nood	4.9	5 - 9.9	10 - 14.9	19.9	25
Rating: M	edium		Site Layout Alte	ernative 1			Degr	ee of Mi	itigation: No	one		
3	4	1	2.6	4	3	3.5		9.1				

Dust nuisance due to site establishment.

									ç	Significance	•	
								Low	Low-	Madium	Medium-	Lliab
-			•					Low	Medium	Medium	High	High
Severity	Duration	Extent	Consequence	Probability	Frequency	Likelił	nood	1 - 4.9	5 - 9.9	10 - 14.9	15 – 19.9	20 - 25
Rating: M	edium		Site Layout Alte	ernative 1			Degr	ee of M	itigation: No	one		
3	4	1	2.6	4	3	3.5		9.1				

Potential impact on archaeological/ paleontological artefacts

									ç	Significance)	
								Low	Low- Medium	Medium	Medium- High	High
Severity	Duration	Extent	Consequence	Probability	Frequency	Likelił	nood	1 - 4.9	5 - 9.9	10 - 14.9	15 – 19.9	20 - 25
Rating: M	edium		Site Layout Alte	ernative 1			Degr	ee of Mi	itigation: No	one		
5	4	1	3.3	4	3	3.5		11.6				

New job opportunities as a result of the mining operation (Positive Impact)

									ļ	Significance	•	
									Low-		Medium-	
								Low	Medium	Medium	High	High
			Consequence					1 -		10 - 14.9	15 –	20 -
Severity	Duration	Extent		Probability	Frequency	Likelił	nood	4.9	5 - 9.9	10 - 14.9	19.9	25
Rating: M	edium		Site Layout Alte	ernative 1			Degr	ee of Mi	itigation: N/	Ά		
4	4	5	4.6	5	5	5		23				

STRIPPING AND STOCKPILING OF TOPSOIL AND/OR OVERBURDEN:

Visual intrusion caused by mining activities.

									ç	Significance	•	
								Low	Low- Medium	Medium	Medium- High	High
Severity	Duration	Extent	Consequence	Probability	Frequency	Likelil	nood	1 - 4.9	5 - 9.9	10 - 14.9	15 – 19.9	20 - 25
Rating: M	edium		Site Layout Alte	ernative 1			Degr	ee of M	itigation: No	one		
2	4	1	2.3	3	5	4		9.2				

Loss of stockpiled topsoil during mining and stockpiling

									;	Significance	9	
								Low	Low- Medium	Medium	Medium- High	High
Severity	Duration	Extent	Consequence	Probability	Frequency	Likelił	nood	1 - 4.9	5 - 9.9	10 - 14.9	15 – 19.9	20 - 25
Rating: M	edium		Site Layout Alte	ernative 1			Degr	ee of Mi	itigation: No	one		
3	4	1	2.6	4	3	3.5		9.1				

Dust nuisance as a result of the disturbance of soil.

									ę	Significance)	
								Low	Low- Medium	Medium	Medium- High	High
Severity	Duration	Extent	Consequence	Probability	Frequency	Likelił	nood	1 - 4.9	5 - 9.9	10 - 14.9	15 – 19.9	20 - 25
Rating: M	edium		Site Layout Alte	ernative 1			Degr	ee of Mi	itigation: No	one		
2	3	2	2.3	4	4	4		9.2				

Noise nuisance generated by earthmoving machinery.

									;	Significance	9	
								Low	Low- Medium	Medium	Medium- High	High
Severity	Duration	Extent	Consequence	Probability	Frequency	Likelil	nood	1 - 4.9	5 - 9.9	10 - 14.9	15 – 19.9	20 - 25
Rating: M	ledium		Site Layout Alternative 1				Degr	ee of M	itigation: No	one		
2	4	1	2.3	5	5	5		11.6				

Infestation of the topsoil heaps and mining area with weeds or invader plant species.

									ç	Significance)	
								Low	Low- Medium	Medium	Medium- High	High
Severity	Duration	Extent	Consequence	Probability	Frequency	Likelił	nood	1 - 4.9	5 - 9.9	10 - 14.9	15 – 19.9	20 - 25
Rating: M	edium		Site Layout Alte				Degr	ee of M	itigation: No	one		
3	3	1	2.3	4	2	3 6.9						

Potential impact on local fauna due to disturbance and loss of available habitat.

									ļ	Significance	•	
								Low	Low- Medium	Medium	Medium- High	High
Severity	Duration	Extent	Consequence	Probability	Frequency	Likelil	nood	1 - 4.9	5 - 9.9	10 - 14.9	15 – 19.9	20 - 25
Rating: M	edium		Site Layout Alte				Degr	ee of Mi	itigation: No	one		
2	4	1	2.3	5	5	5		11.6				

Potential erosion of denuded areas.

									ę	Significance	•	
									Low-		Medium-	
								Low	Medium	Medium	High	High
			Consequence					1 -		10 110	15 –	20 -
Severity	Duration	Extent		Probability	Frequency	Likelił	nood	4.9	5 - 9.9	10 - 14.9	19.9	25
Rating: M	edium		Site Layout Alte	yout Alternative 1			Degr	ee of Mi	itigation: No	one		
3	3	1	2.3	4	2	3		6.9				

Loss of stockpiled material due to ineffective storm water control.

									ļ	Significance	9	
								Low	Low- Medium	Medium	Medium- High	High
Severity	Duration	Extent	Consequence	Probability	Frequency	Likelił	nood	1 - 4.9	5 - 9.9	10 - 14.9	15 – 19.9	20 - 25
Rating: M	edium		Site Layout Alternative 1				Degr	ee of Mi	tigation: No	one		
3	3	1	2.3	4	2	3		6.9				

Potential contamination of footprint area and surface runoff as a result of hydrocarbon spillages

									ę	Significance	•	
									Low-		Medium-	
								Low	Medium	Medium	High	High
			Consequence					1 -		10 - 14.9	15 –	20 -
Severity	Duration	Extent		Probability	Frequency	Likelił	nood	4.9	5 - 9.9	10 - 14.9	19.9	25
Rating: M	edium		Site Layout Alternative 1				Degr	ee of Mi	tigation: No	one		
2	4	1	2.3	5	5	5 11.6						

DRILLING AND BLASTING:

Health and safety risk posed by blasting activities.

									ę	Significance)	
								Low	Low- Medium	Medium	Medium- High	High
Severity	Duration	Extent	Consequence	Probability	Frequency	Likelił	nood	1 - 4.9	5 - 9.9	10 - 14.9	15 – 19.9	20 - 25
Rating: M	edium		Site Layout Alte	Probability Frequency vout Alternative 1			Degr	ee of M	itigation: No	one		
3	3	1	2.3	4	4	4		9.2				

Dust nuisance caused by blasting activities.

									ç	Significance	•	
								Low	Low- Medium	Medium	Medium- High	High
Severity	Duration	Extent	Consequence	Probability	Frequency	Likelił	nood	1 - 4.9	5 - 9.9	10 - 14.9	15 – 19.9	20 - 25
Rating: M	edium		Site Layout Alternative 1				Degr	ee of Mi	itigation: No	one		
3	3	1	2.3	4	2	3		6.9				

									;	Significance	9	
									Low-		Medium-	
								Low	Medium	Medium	High	High
			Consequence					1 -		10 11 0	15 –	20 -
Severity	Duration	Extent		Probability	Frequency	Likelih	nood	4.9	5 - 9.9	10 - 14.9	19.9	25
Rating: M	edium		Site Layout Alte	ernative 1		Degr	ee of M	itigation: No	one			
3	3	1	2.3	4	2	3		6.9				

EXCAVATION, LOADING AND HAULING TO THE PROCESSING PLANT

Visual intrusion as a result of excavation and from loading and vehicles transporting the material.

	ity Duration Extent Consequence Pr								ç	Significance)	
									Low-	N A B	Medium-	
								Low	Medium	Medium	High	High
			Consequence					1 -		10 - 14.9	15 –	20 -
Severity	Duration	Extent		Probability	Frequency	Likelił	nood	4.9	5 - 9.9	10 - 14.9	19.9	25
Rating: M	edium		Site Layout Alternative 1				Degr	ee of Mi	itigation: No	one		
2	4	1	2.3	5	5	5		11.6				

Dust nuisance due to excavation and from loading and vehicles transporting the material.

									Ş	Significance	e	
								Low	Low- Medium	Medium	Medium- High	High
Severity	Duration	Extent	Consequence	Probability	Frequency	Likelił	nood	1 - 4.9	5 - 9.9	10 - 14.9	15 – 19.9	20 - 25
Rating: M	edium		Probability Frequency Site Layout Alternative 1				Degr	ee of Mi	itigation: No	one		
3	3	1	2.3	4	4	4		9.2				

Noise nuisance as a result of the mining activities.

									ę	Significance	9	
								Low	Low- Medium	Medium	Medium- High	High
Severity	Duration	Extent	Consequence	Probability	Frequency	Likelil	nood	1 - 4.9	5 - 9.9	10 - 14.9	15 – 19.9	20 - 25
Rating: M	edium		Site Layout Alte				Degr	ee of M	itigation: No	one		
3	3	1	2.3	4	2	3		6.9				

Unsafe working environment for employees.

									;	Significance	9	
								Low	Low- Medium	Medium	Medium- High	High
Severity	Duration	Extent	Consequence	Probability	Frequency	Likelił	nood	1 - 4.9	5 - 9.9	10 - 14.9	15 – 19.9	20 - 25
Rating: M	ting: Medium Site Layout Alternative 1				Degr	ee of Mi	itigation: N	one				
3	3	1	2.3	4	4	4		9.2				

Soil contamination from hydrocarbon spills and/or littering.

	Consequence								Ş	Significance	•	
									Low-		Medium-	
								Low	Medium	Medium	High	High
			Consequence					1 -		10 - 14.9	15 –	20 -
Severity	Duration	Extent		Probability	Frequency	Likelił	nood	4.9	5 - 9.9	10 - 14.9	19.9	25
Rating: M	edium		Site Layout Alte	yout Alternative 1			Degr	ee of Mi	itigation: No	one		
3	4	1	2.6	4	5	4.5		11.7				

Potential impact on areas of palaeontological concern.

									ç	Significance	e	
								Low	Low- Medium	Medium	Medium- High	High
Severity	Duration	Extent	Consequence	Probability	Frequency	Likelił	nood	1 - 4.9	5 - 9.9	10 - 14.9	15 – 19.9	20 - 25
Rating: M	edium		Site Layout Alternative 1				Degr	ee of Mi	itigation: No	one		
5	4	1	3.3	4	3	3.5		11.6				

Potential impact on surrounding acritical wetlands.

									5	Significance)	
									Low-		Medium-	
								Low	Medium	Medium	High	High
			Consequence					1 -		10 - 14.9	15 –	20 -
Severity	Duration	Extent		Probability	Frequency	Likelih	nood	4.9	5 - 9.9	10 - 14.9	19.9	25
Rating: M	edium		Site Layout Alternative 1				Degr	ee of Mi	itigation: No	one		
5	4	1	3.3	2	2	2		6.6				

Facilitation of erosion due to mining activities.

									Ş	Significance	9	
								Low	Low- Medium	Medium	Medium- High	High
Severity	Duration	Extent	Consequence	Probability	Frequency	Likelił	nood	1 - 4.9	5 - 9.9	10 - 14.9	15 – 19.9	20 - 25
Rating: M	edium		Site Layout Alternative 1				Degr	ee of M	itigation: No	one		
3	3	1	2.3	5	4	4.5		10.35				

PROCESSING, STOCKPILING AND TRANSPORTING OF MATERIAL:

Dust nuisance generated at the processing plant.

									Ş	Significance	9	
								Low	Low- Medium	Medium	Medium- High	High
Severity	Duration	Extent	Consequence	Probability	Frequency	Likelił	nood	1 - 4.9	5 - 9.9	10 - 14.9	15 – 19.9	20 - 25
Rating: M	edium		Site Layout Alternative 1				Degr	ee of Mi	itigation: No	one		
3	3	1	2.3	4	2	3		6.9				

Noise nuisance stemming from operation of the processing plant.

									;	Significance	•	
								Low	Low- Medium	Medium	Medium- High	High
Severity	Duration	Extent	Consequence	Probability	Frequency	Likelił	nood	1 - 4.9	5 - 9.9	10 - 14.9	15 – 19.9	20 - 25
Rating: M	edium		Site Layout Alternative 1				Degr	ee of M	itigation: No	one		
3	3	1	2.3	4	2	3		6.9				

Visual intrusion as a result of operation of the processing plant.

									ļ	Significance	e	
									Low-		Medium-	
								Low	Medium	Medium	High	High
			Consequence					1 -		10 - 14.9	15 –	20 -
Severity	Duration	Extent		Probability	Frequency	Likelil	nood	4.9	5 - 9.9	10 - 14.9	19.9	25
Rating: M	edium		Site Layout Alternative 1				Degr	ee of M	itigation: No	one		
3	3	1	2.3	4	2	3		6.9				

Potential contamination of environment due to improper waste management.

									ę	Significance	•	
									Low-		Medium-	
								Low	Medium	Medium	High	High
			Consequence					1 -		40 440	15 –	20 -
Severity	Duration	Extent	•	Probability	Frequency	Likelih	nood	4.9	5 - 9.9	10 - 14.9	19.9	25
Rating: M	edium		Site Layout Alternative 1				Degr	ee of Mi	itigation: No	one		
3	3	1	2.3	4	4	4		9.2				

Overloading of trucks impacting road infrastructure

									ę	Significance	e	
									Low-		Medium-	
								Low	Medium	Medium	High	High
			Consequence					1 -		10 - 14.9	15 –	20 -
Severity	Duration	Extent		Probability	Frequency	Likelił	nood	4.9	5 - 9.9	10 - 14.9	19.9	25
Rating: M	edium		Site Layout Alternative 1				Degr	ee of M	itigation: No	one		
3	4	1	2.6	4	4	4 10.4						

Degradation of the access road

									ļ	Significance	9	
								Low	Low- Medium	Medium	Medium- High	High
Severity	Duration	Extent	Consequence	Probability	Frequency	Likelił	nood	1 - 4.9	5 - 9.9	10 - 14.9	15 – 19.9	20 - 25
Rating: M	edium		Site Layout Alternative 1				Degr	ee of M	itigation: No	one		
3	4	2	3	4	5	4.5		13.5				

CUMULATIVE IMPACTS:

Impact the broad-scale ecological processes - The loss of unprotected vegetation types on a cumulative basis from the broad area may impact the country's ability to meet its conservation targets.

									;	Significance)	
								Low	Low- Medium	Medium	Medium- High	High
Severity	Duration	Extent	Consequence	Probability	Frequency	Likelił	nood	1 - 4.9	5 - 9.9	10 - 14.9	15 – 19.9	20 - 25
Seventy Duration Extent Probability Frequency Rating: Medium Site Layout Alternative 1 1					Degr	ee of M	itigation: Pa	artial				
3	4	1	2.6	3	4	3.5		9.1				

Transformation of intact habitat would contribute to the fragmentation of the landscape and would potentially disrupt the connectivity of the landscape for fauna, avifauna, and flora and impair their ability to respond to environmental fluctuations.

									:	Significance	9	
									Low-		Medium-	
								Low	Medium	Medium	High	High
			Consequence					1 -		10 - 14.9	15 –	20 -
Severity	Duration	Extent		Probability	Frequency	Likelił	nood	4.9	5 - 9.9	10 - 14.9	19.9	25
Rating: M	edium		Site Layout Alte	Site Layout Alternative 1			Degr	egree of Mitigation: Partial				
3	4	1	2.6	3	4	3.5		9.1				

SLOPING AND LANDSCAPING DURING REHABILITATION:

Safety risk posed by un-sloped area	s
-------------------------------------	---

									;	Significance	9	
								Low	Low- Medium	Medium	Medium- High	High
Severity	Duration	Extent	Consequence	Probability	Frequency	Likelil	nood	1 - 4.9	5 - 9.9	10 - 14.9	15 – 19.9	20 - 25
Rating: M	edium		Site Layout Alte	ernative 1			Degr	ee of M	itigation: No	one		
3	5	1	3	4	5	4.5		13.5				

Erosion of returned topsoil after rehabilitation

									;	Significance	e	
								Low	Low- Medium	Medium	Medium- High	High
Severity	Duration	Extent	Consequence	Probability	Frequency	Likelił	nood	1 - 4.9	5 - 9.9	10 - 14.9	15 – 19.9	20 - 25
Rating: M	Medium Site Layout Alternative 1				Degree of Mitigation: None							
3	5	1	3	4	3	3.5		10.5				

Infestation of the reinstated areas by weeds and invader plant species

									ę	Significance	9	
								Low	Low- Medium	Medium	Medium- High	High
			Consequence			1		1 -	Wealum		15 –	20 -
Severity	Duration	Extent		Probability	Frequency	Likelił	nood	4.9	5 - 9.9	10 - 14.9	19.9	25
Rating: M	ledium		Site Layout Alternative 1				Degree of Mitigation: None					
3	4	1	2.6	4	4	4		10.4				

Potential impact associated with litter/waste left at the mining area

									;	Significance	•	
								Low	Low- Medium	Medium	Medium- High	High
Severity	Duration	Extent	Consequence	Probability	Frequency	Likelil	nood	1 - 4.9	5 - 9.9	10 - 14.9	15 – 19.9	20 - 25
Rating: M	edium		Site Layout Alternative 1				Degr	ree of Mitigation: None				
3	4	1	2.6	4	4	4		10.4				

Return of the mining area to landscape feature upon closure (Positive Impact)

									:	Significance	e	
									Low-		Medium-	
								Low	Medium	Medium	High	High
			Consequence					1 -		10 - 14.9	15 –	20 -
Severity	Duration	Extent		Probability	Frequency	Likelił	nood	4.9	5 - 9.9	10 - 14.9	19.9	25
Rating: Medium Site Layout A			Site Layout Alte	ernative 1 Degr			gree of Mitigation: N/A					

	3	5	1	3	5	5	5	15
--	---	---	---	---	---	---	---	----

vi) Methodology used in determining and ranking the nature, significance, consequences, extent, duration and probability of potential environmental impacts and risks;

(Describe how the significance, probability, and duration of the aforesaid identified impacts that were identified through the consultation process was determined in order to decide the extent to which the initial site layout needs revision.)

Methodology for the assessment of the potential environmental, social and cultural impacts

DEFINITIONS AND CONCEPTS:

Environmental significance:

The concept of significance is at the core of impact identification, evaluation and decisionmaking. The concept remains largely undefined and there is no international consensus on a single definition. The following common elements are recognised from the various interpretations:

- Environmental significance is a value judgement.
- The degree of environmental significance depends on the nature of the impact
- The importance is rated in terms of both biophysical and socio-economic values
- Determining significance involves the amount of change to the environment perceived to be acceptable to affected communities.

Significance can be differentiated into impact magnitude and impact significance. Impact magnitude is the measurable change (i.e. intensity, duration and likelihood). Impact significance is the value placed on the change by different affected parties (i.e. level of acceptability) (DEAT (2002) Impact Significance, Integrated Environmental Management, Information Series 5).

The concept of risk has two dimensions, namely the consequence of an event or set of circumstances, and the likelihood of particular consequences being realised (Environment Australia (1999) Environmental Risk Management).

Impact

The positive or negative effects on human well-being and / or the environment.

Consequence

The intermediate or final outcome of an event or situation OR it is the result, on the environment, of an event.

Likelihood

A qualitative term covering both probability and frequency.

Frequency

The number of occurrences of a defined event in a given time or rate.

Probability

The likelihood of a specific outcome measured by the ratio of a specific outcome to the total number of possible outcomes.

Environment

Surroundings in which an organisation operates, including air, water, land, natural resources, flora, fauna, humans and their interrelation (ISO 14004, 1996).

Methodology that will be used

The environmental significance assessment methodology is based on the following determination:

Environmental Significance = Overall Consequence X Overall Likelihood

Determination of Overall Consequence

Consequence analysis is a mixture of quantitative and qualitative information and the outcome can be positive or negative. Several factors can be used to determine consequence. For the purpose of determining the environmental significance in terms of consequence, the following factors were chosen: *Severity/Intensity, Duration and Extent/Spatial Scale*. Each factor is assigned a rating of 1 to 5, as described in the tables below.

Determination of Severity / Intensity

Severity relates to the nature of the event, aspect or impact to the environment and describes how severe the aspects impact on the biophysical and socio-economic environment. The table below will be used to obtain an overall rating for severity, taking into consideration the various criteria.

Table 17. Table to be used to abtain an everall ratio	g of severity, taking into consideration the various criteria.
I ADIE 17 TADIE TO DE USEO TO ODTAIN AN OVERAIL RATING	TO Seventy Taking into consideration the various criteria
	jer eerendy, tarang inte eeneraterater are raneae enterati

Type of criteria			Rating		
	1	2	3	4	5
Quantitative	0-20%	21-40%	41-60%	61-80%	81-100%
Qualitative	Insignificant / Non- harmful	Small / Potentially harmful	Significant/ Harmful	Great/ Very harmful	Disastrous Extremely harmful
Social/ Community response	Acceptable / I&AP satisfied	Slightly tolerable / Possible objections	Intolerable/ Sporadic complaints	Unacceptable / Widespread complaints	Totally unacceptable / Possible legal action

Irreversibility	Very low cost to	Low cost to	Substantial cost	High cost to	Prohibitive cost to
	mitigate/	mitigate	to mitigate/	mitigate	mitigate/
	High potential to		Potential to		Little or no
	mitigate impacts to		mitigate impacts/		mechanism to
	level of		Potential to		mitigate impact
	insignificance/		reverse impact		Irreversible
	Easily reversible				
Biophysical	Insignificant change	Moderate change	Significant	Very significant	Disastrous
(Air quality, water	/ deterioration or	/ deterioration or	change /	change /	change /
quantity and quality,	disturbance	disturbance	deterioration or	deterioration or	deterioration or
waste production,			disturbance	disturbance	disturbance
fauna and flora)					

Determination of Duration

Duration refers to the amount of time that the environment will be affected by the event, risk or impact, if no intervention e.g. remedial action takes place.

Table 18: Criteria for the rating of duration.

Rating	Description
1	Up to ONE MONTH
2	ONE MONTH to THREE MONTHS (QUARTER)
3	THREE MONTHS to ONE YEAR
4	ONE to TEN YEARS
5	Beyond TEN YEARS

Determination of Extent/Spatial Scale

Extent or spatial scale is the area affected by the event, aspect or impact.

Table 19: Criteria for the rating of extent / spatial scale.

Rating	Description
1	Immediate, fully contained area
2	Surrounding area
3	Within Business Unit area of responsibility
4	Within the farm/neighbouring farm area
5	Regional, National, International

Determination of Overall Consequence

Overall consequence is determined by adding the factors determined above and summarized below, and then dividing the sum by 3.

Table 20: Example of calculating overall consequence.

Consequence	Rating
Severity	Example 4
Duration	Example 2
Extent	Example 4
SUBTOTAL	10
TOTAL CONSEQUENCE: (Subtotal divided by 3)	3.3

Determination of Likelihood:

The determination of likelihood is a combination of Frequency and Probability. Each factor is assigned a rating of 1 to 5, as described below and in tables 6 and 7.

Determination of Frequency

Frequency refers to how often the specific activity, related to the event, aspect or impact, is undertaken.

Rating	Description
1	Once a year or once/more during operation
2	Once/more in 6 Months
3	Once/more a Month
4	Once/more a Week
5	Daily

Table 21: Criteria for the rating of frequency.

Determination of Probability

Probability refers to how often the activity or aspect has an impact on the environment.

Table 22: Criteria for the rating of probability.

Rating	Description					
1	Almost never / almost impossible					
2	Very seldom / highly unlikely					
3	Infrequent / unlikely / seldom					
4	Often / regularly / likely / possible					
5	Daily / highly likely / definitely					

Overall Likelihood

Overall likelihood is calculated by adding the factors determined above and summarised below, and then dividing the sum by 2.

Table 23: Example of calculating overall likelihood.

Consequence	Rating
Frequency	Example 4
Probability	Example 2
SUBTOTAL	6
TOTAL LIKELIHOOD (Subtotal divided by 2)	3

Determination of Overall Environmental Significance:

The multiplication of overall consequence with overall likelihood will provide the environmental significance, which is a number that will then fall into a range of **LOW**, **LOW-MEDIUM**, **MEDIUM**, **MEDIUM-HIGH** or **HIGH**, as shown in the table below.

Table 24: Determination of overall environmental significance.

Significance or Risk	Low	Low- Medium	Medium	Medium-High	High
Overall Consequence X Overall Likelihood	1 – 4.9	5 – 9.9	10 – 14.9	15 – 19.9	20 – 25

Qualitative description or magnitude of Environmental Significance

This description is qualitative and is an indication of the nature or magnitude of the Environmental Significance. It also guides the prioritisations and decision making process associated with this event, aspect or impact.

Significance	Low	Low-Medium	Medium	Medium-High	High
Impact Magnitude	Impact is of very	Impact is of low	Impact is real, and	Impact is real and	Impact is of the
	low order and	order and	potentially	substantial in	highest order
	therefore likely to	therefore likely to	substantial in	relation to other	possible.
	have very little	have little real	relation to other	impacts. Pose a	Unacceptable. Fatal
	real effect.	effect. Acceptable.	impacts. Can	risk to the	flaw.
	Acceptable.		pose a risk to	company.	
			company	Unacceptable	
Action Required	Maintain current	Maintain current	Implement	Improve	Implement
	management	management	monitoring.	management	significant mitigation
	measures.	measures.	Investigate	measures to	measures or
	Where possible	Implement	mitigation	reduce risk.	implement
	improve.	monitoring and	measures and		alternatives.
		evaluate to	improve		
		determine	management		
		potential increase	measures to		
		in risk.	reduce risk, where		
		Where possible	possible.		
		improve			

Table 25: Description of environmental significance and related action required.

Based on the above, the significance rating scale has been determined as follows:

High

Of the highest order possible within the bounds of impacts which could occur. In the case of negative impacts, there would be no possible mitigation and / or remedial activity to offset the impact at the spatial or time scale for

which it was predicted. In the case of positive impacts, there is no real alternative to achieving the benefit.

- Medium-High Impacts of a substantial order. In the case of negative impacts, mitigation and / or remedial activity would be feasible but difficult, expensive, timeconsuming or some combination of these. In the case of positive impacts, other means of achieving this benefit would be feasible, but these would be more difficult, expensive, time-consuming or some combination of these.
- Medium Impact would be real but not substantial within the bounds of those, which could occur. In the case of negative impacts, mitigation and / or remedial activity would be both feasible and fairly easily possible, In case of positive impacts; other means of achieving these benefits would be about equal in time, cost and effort.
- Low-Medium Impact would be of a low order and with little real effect. In the case of negative impacts, mitigation and / or remedial activity would be either easily achieved of little would be required, or both. In case of positive impacts alternative means for achieving this benefit would likely be easier, cheaper, more effective, less time-consuming, or some combination of these.
- Low Impact would be negligible. In the case of negative impacts, almost no mitigation and or remedial activity would be needed, and any minor steps, which might be needed, would be easy, cheap and simple. In the case of positive impacts, alternative means would almost all likely be better, in one or a number of ways, than this means of achieving the benefit.
- Insignificant There would be a no impact at all not even a very low impact on the system or any of its parts.

vii) The positive and negative impacts that the proposed activity (in terms of the initial site layout) and alternatives will have on the environment and the community that may be affected.

(Provide a discussion in terms of advantages and disadvantages of the initial site layout compared to alternative layout options to accommodate concerns raised by affected parties)

The environmental impact assessment process assessed the feasibility of the proposed site alternative to identify fatal flaws that are deemed as severe as to prevent the activity continuing or warrant another site or project alternative. The outcome of the assessment showed that should the mitigation measures and monitoring programmes proposed in this document be implemented, no fatal flaws could be identified that prevents the activity continuing. Considering the above, the mining proposal was updated to incorporate the project related mitigation measures and monitoring programmes identified during the assessment process. The preferred development footprint was subsequently finalized and is depicted on the attached site activities plan (Appendix C). The aggregate mining area can be moved to various alternative sites within proximity of the proposed mining area but will entail disturbing

a greenfield area. However, the proposed mining area was identified as the preferred and only viable site alternative as it entails the mining of an inactive area. Considering this, S1 was identified during the assessment phase of the environmental impact assessment, by the Applicant and project team due to the following:

- The applicant only identified one alternative site for the proposed mining as this area is the only viable area due to the position of the mineral reserve.
- If the mining permission is approved, the landowner of the area will be contacted before any work begins to ensure the safety of the workers and the animals on the land. This was deemed the only site alternative due to the presence of the aggregate reserve.
- Haul roads will be extended as the open cast mining progresses and will be rehabilitated as part of the final reinstatement of the area and will be rehabilitated as part of the final reinstatement of the area.
- The quality of the aggregate in the earmarked area, complies with the requirements of the Applicant's clients and/or contracts.

PROJECT ASSOCIATED POSITIVE IMPACTS:

- Possible work opportunities to local residents;
- Return of the mining area to its previous state upon closure of the project; and
- Diversification of the land use of the property.

POTENTIAL NEGATIVE IMPACTS:

Site establishment & infrastructure development

- Alteration of the agricultural sense of place;
- Visual intrusion as a result of site establishment;
- Potential impact on fauna within the footprint area;
- Potential impact on vegetation and listed and/or protected plant species
- Dust nuisance due to site establishment
- Potential impact on archaeological artefacts;

Stripping and stockpiling of topsoil and/or overburden:

- Visual intrusion caused by mining activities;
- Loss of stockpiled topsoil during mining and stockpiling;
- Dust nuisance as a result of the disturbance of soil;
- Noise nuisance generated by earthmoving machinery;
- Infestation of the topsoil heaps and mining area with weeds or invader plant species;
- Potential impact on local fauna due to disturbance and loss of available habitat;
- Potential erosion of denuded areas;
- Loss of stockpiled material due to ineffective storm water control;

• Potential contamination of footprint area and surface runoff as a result of hydrocarbon spillages.

Drilling and blasting:

- Health and safety risk posed by blasting activities;
- Dust nuisance caused by blasting activities;
- Noise nuisance as a result of blasting;

Excavation, loading and hauling to the processing plant:

- Visual intrusion as a result of excavation and from loading and vehicles transporting the material
- Dust nuisance due to excavation and from loading and vehicles transporting the material;
- Noise nuisance as a result of the mining activities;
- Unsafe working environment for employees;
- Soil contamination from hydrocarbon spills and/or littering;
- Potential impact on areas of palaeontological concern;
- Potential impact on surrounding acritical wetlands;
- Facilitation of erosion due to mining activities;

Processing, stockpiling and transporting of material:

- Dust nuisance generated at the processing plant;
- Noise nuisance stemming from operation of the processing plant;
- Visual intrusion because of operation of the processing plant
- Potential contamination of environment due to improper waste management;
- Overloading of trucks impacting road infrastructure;
- Degradation of the access road;

Cumulative impacts:

- Impact the broad-scale ecological processes;
- Transformation of intact habitat would contribute to the fragmentation of the landscape and would potentially disrupt the connectivity of the landscape for fauna, avifauna, and flora and impair their ability to respond to environmental fluctuations

Sloping and landscaping during rehabilitation:

- Safety risk posed by un-sloped areas;
- Erosion of returned topsoil after rehabilitation;
- Infestation of the reinstated areas by weeds and invader plant species;
- Potential impact associated with litter/waste left at the mining area.

viii)The possible mitigation measures that could be applied and the level of risk

(With regard to the issues and concerns raised by affected parties provide a list of the issues raised and an assessment/discussion of the mitigation or site layout alternatives available to accommodate or address their concerns, together with an assessment of the impacts or risks associated with the mitigation or alternatives considered)

The following mitigation measures are proposed to address/minimize the impact of the proposed activity on the surrounding environment:

TOPOGRAPHY

Rehabilitating/Landscaping of Mining Area:

- The excavated area must serve as a final depositing area for the placement of overburden.
- Rocks and coarse material removed from the excavation must be dumped into the excavation.
- Coarse natural material used for the construction of ramps must be removed and dumped into the excavations.
- Stockpiles must be removed during the decommissioning phase, the area ripped and the topsoil returned to its original depth to provide a growth medium.
- No waste may be permitted to be deposited in the excavations.
- Once overburden, rocks and coarse natural materials have been added to the excavation and it was profiled with acceptable contours and erosion control measures, the topsoil previously stored must be returned to its original depth over the area.
- If necessary, the area can be fertilized to hasten the establishment of flora. Should the
 site's natural vegetation not grow back within six months of its closure to spread the
 naturally existent flora in the area, the site could be seeded with a local or adapted
 indigenous seed mix. This area is seen to have low agricultural potential due to the rocky
 surface therefore the use of seed mixes should only be done after consultation with a
 qualified specialist with experience in the area as it might not apply.

- If a reasonable assessment indicates that the re-establishment of vegetation is unacceptably slow, the Regional Manager may require that the soil be analysed and any deleterious effects on the soil arising from the mining operation be corrected and the area be seeded with a vegetation seed mix to his or her specification.
- On completion of operations, all structures or objects shall be dealt with in accordance with section 44 of the Mineral and Petroleum Resources Development Act, 2002 (Act 28 of 2002).
- On completion of mining operations, the surface of all plant-, stockpiling-, and/or office areas, if compacted due to hauling and dumping operations, shall be scarified to a depth of at least 200mm and graded to an even surface condition. Where applicable/possible topsoil needs to be returned to its original depth over the area.

VISUAL CHARACTERISTICS

Visual Mitigation:

- The site must have a neat appearance and be always kept in good condition.
- Mining equipment must be stored neatly in dedicated areas when not in use.
- The permit holder must limit vegetation removal, and stripping of topsoil may only be done immediately prior to the mining/use of a specific area.
- The excavation must be contained within the approved footprint of the permitted area.
- Upon closure the site must be rehabilitated to ensure that the visual impact on the aesthetic value of the area is reduced to the minimum.

AIR AND NOISE QUALITY

Fugitive Dust Emission Mitigation Measures:

- The liberation of dust into the surrounding environment must be effectively controlled by the use of, inter alia, straw, water spraying and/or environmentally friendly dust-allaying agents that contains no PCB's (e.g. DAS products).
- The site manager must ensure continuous assessment of all dust suppression equipment to confirm its effectiveness in addressing dust suppression.
- Speed on the haul roads must be limited to 40 km/h on the access road to prevent the generation of excess dust.
- Areas devoid of vegetation, which could act as a dust source, must be minimized and vegetation removal may only be done immediately prior to mining.
- The crusher plant must have operational water sprayers to alleviate dust generation from the conveyor belts.
- Fines, blowing from the drop end of the crusher plant, can be minimized by attaching strips of used conveyor belts to the conveyor's end.

- Compacted dust must weekly be removed from the crusher plant to eliminate the dust source.
- Loads must be flattened to prevent spillage during transportation on public roads.
- Weather conditions must be taken into consideration upon commencement of daily operations. Limiting operations during very windy periods would reduce airborne dust and resulting impacts.
- All dust generating activities shall comply with the National Dust Control Regulations, GN No R827 promulgated in terms of NEM:AQA (Act 39 of 2004) and ASTM D1739 (SANS 1137:2012).
- Best practice measures shall be implemented during the stripping of topsoil, excavation, and transporting of material from site to minimize potential dust impacts.

Noise Handling:

- The permit holder must ensure that employees and staff conduct themselves in an acceptable manner while on site.
- No loud music may be permitted at the mining area.
- All mining vehicles must be equipped with silencers and maintained in a road worthy condition in terms of the National Road Traffic Act, 1996 (Act No 93 of 1996).
- The type, duration and timing of the blasting procedures must be planned with due cognizance of other land users and structures in the vicinity. Surrounding landowners must be notified in writing prior to each blasting occasion.
- A qualified occupational hygienist must be contracted to quarterly monitor and report on the personal noise exposure of the employees working at the mine. The monitoring must be done in accordance with the SANS 10083:2004 (Edition 5) sampling method as well as NEM:AQA, 2004, SANS 10103:2008.
- Site management must strive to minimise the noise caused by generators. All generators must be maintained and equipped with sound mufflers. If at all possible, the generators must be placed as far away from the nearby land users as practicable, on the western portion of the mining area (S1). Also, to reduce vibration noise, all generators must be set up on a level surface or footing.
- Best practice measures shall be implemented to minimize potential noise impacts.

GEOLOGY AND SOIL

Topsoil Management:

- The upper 300 mm of the soil must be stripped and stockpiled before mining.
- Topsoil is a valuable and essential resource for rehabilitation, and it must therefore be managed carefully to conserve and maintain it throughout the stockpiling and rehabilitation processes.
- Topsoil must be stripped and stockpiled separately during site preparation and replaced over disturbed areas on completion.
- Topsoil stripping, stockpiling, and re-spreading must be done in a systematic way. The mining plan must be such that topsoil is stockpiled for the minimum possible time.
- The topsoil must be placed on a levelled area, within the mining footprint. No topsoil may be stockpiled in undisturbed and inactive areas.
- Topsoil stockpiles must be protected against losses by water- and wind erosion.
 Stockpiles must be positioned so as not to be vulnerable to erosion by wind and water.
 The establishment of plants (weeds or a cover crop) on the stockpiles will help to prevent erosion.
- Topsoil heaps may not exceed 1.5 m in order to preserve micro-organisms within the topsoil, which can be lost due to compaction and lack of oxygen.
- The temporary topsoil stockpiles must be kept free of invasive plant species.
- Topsoil heaps to be stored longer than a period of 6 months needs to be vegetated with an indigenous grass seed mix if vegetation does not naturally germinate within the first growth season.
- Storm- and runoff water must be diverted around the stockpile area to prevent erosion.
- The stockpiled topsoil must be evenly spread, to a depth of 300 mm, over the rehabilitated area upon closure of the site.
- The permit holder must strive to re-instate topsoil at a time of year when vegetation cover can be established as quickly as possible afterwards, so that erosion of returned topsoil by both rain and wind, before vegetation is established, is minimized. The best time of year is at the end of the rainy season, when there is moisture in the soil for vegetation establishment and the risk of heavy rainfall events is minimal.
- A cover crop must be planted and established immediately after spreading of topsoil, to stabilize the soil and protect it from erosion. The cover crop must be fertilized for optimum biomass production. It is important that rehabilitation be taken up to the point of cover crop stabilization. Rehabilitation cannot be considered complete until the first cover crop is well established.
- Run-off water must be controlled via temporary berms, where necessary, on the slopes to ensure that accumulation of run-off does not cause down-slope erosion.

- The rehabilitated area must be monitored for erosion, and appropriately stabilized if any erosion occurs for at least 12 months after reinstatement.
- Revegetation should occur naturally where topsoils were not severely altered.

HYDROLOGY

Erosion Control and Storm Water Management:

- Clearing of vegetation must be limited to the proposed mining footprint and associated infrastructure. No clearing outside of the minimum required footprint to take place.
- Stormwater must be diverted around the topsoil heaps and mining areas to prevent erosion.
- Stockpiles must be protected from erosion, stored on flat areas where possible, and be surrounded by appropriate berms.
- When mining within steep slopes, it must be ensured that adequate slope protection is provided.
- During mining, the outflow of run-off water from the mining excavation must be controlled to prevent down-slope erosion. This must be done by way of the construction of temporary banks and ditches that will direct run-off water (if needed). These must be in place at any points where overflow out of the excavation might occur.
- Roads and other disturbed areas within the project area must be regularly monitored for erosion and problem areas must receive follow-up monitoring to assess the success of the remediation.
- Any erosion problems within the mining area as a result of the mining activities observed must be rectified immediately (within 48 hours) and monitored thereafter to ensure that it does not re-occur.
- Silt/sediment traps/barriers must be used where there is a danger of topsoil or material stockpiles eroding and entering downstream drainage lines and other sensitive areas. These sediment/silt barriers must regularly be maintained and cleared so as to ensure effective drainage of the areas.
- Mining must be conducted only in accordance with the Best Practice Guideline for small scale mining that relates to storm water management, erosion and sediment control and waste management, developed by the Department of Water and Sanitation (DWS), and any other conditions which that Department may impose:
- Clean water (e.g. rainwater) must be kept clean and be routed to a natural watercourse by a system separate from the dirty water system. You must prevent clean water from running or spilling into dirty water systems.
- Dirty water must be collected and contained in a system separate from the clean water system.
- Dirty water must be prevented from spilling or seeping into clean water systems.

- A storm water management plan must apply for the entire life cycle of the mining activity and over different hydrological cycles (rainfall patterns).
- The statutory requirements of various regulatory agencies and the interests of stakeholders must be considered and incorporated into a storm water management plan.
- Polluting activities including storage of mining fleet, equipment wash area facilities and vehicle maintenance yards must be restricted to the workshop areas and must be undertaken on impermeable hard standing surfaces, which are formally drained to a dirty water drainage system at the site.
- All fuels and chemicals stored or used on site must be contained within fit for purpose containers and stored within designated storage areas. To prevent pollution of the surrounding environment during an accidental spillage, the designated storage areas must be situated on an impermeable surface and must feature a perimeter bund and a drainage sump. The volume of the bund and sump must be sized to contain at least 110% of the total volume of the fuel and chemicals being stored within the designated storage areas must feature a roof to prevent inflow of rainwater, which would require the sump to be emptied more frequently.

TERRESTRIAL BIODIVERSITY, CONSERVATION AREAS AND GROUNDCOVER

Management of Vegetation Removal:

- The mining boundaries must be clearly demarcated, and all operations must be contained to the approved mining area. The area outside the mining boundaries must be declared a no-go area, and all staff must be educated accordingly.
- A pre-construction walk-through should be conducted in the flowering season by a suitably qualified botanist for SCC or protected plant species that will be affected (also to comply with provincial permit conditions), and to develop a more comprehensive plant species list of the area.
- For threatened species that may not be destroyed, it is recommended that professional search and rescue service providers be used to remove such plants and to use them either for later rehabilitation work or other conservation projects.
- Cleared vegetation to be retained at any time may not be burned but can be mulched and stockpiled. Ideally the heaps can be covered with stockpiled topsoil and the material be retained for future site rehabilitation purposes.
- Clearing of vegetation should be minimized and avoided where possible.
- Areas of indigenous vegetation, even secondary communities outside of the direct project footprint, should under no circumstances be fragmented or disturbed further.
- The on-site ECO must provide supervision and oversight of vegetation clearing activities and other activities which may cause damage to the environment, especially during the site establishment phase, when the majority of vegetation clearing is taking place.

- All vehicles must remain on demarcated roads and no unnecessary driving in the veld outside these areas may be allowed.
- No plant species, whether native or exotic, should be brought into, ore removed from, the project area, to prevent the spread of exotic or invasive species or the illegal collection of plants.
- No plants may be translocated or otherwise uprooted or disturbed for rehabilitation or other purposes without express permission from the ECO and without the relevant permits.
- No fires must be allowed on-site.
- If deemed necessary by the ECO, a firebreak must be made around the periphery of the site in autumn every year. Vegetated areas inside the break should be burned (upon recommendation of the ECO) on a biennial basis if deemed necessary. The relevant veld burning legislation must be adhered to.
- The following mitigation measures were provided by the Zoological Report done by Stellenryck Environmental Solutions (Appendix M2):
 - The mining area will be reclaimed to a grass cover used for grazing. The nature of the soil on site and the post mining land use would require a seed mixture that includes palatable and less palatable species to facilitate in protection against wind and soil erosion. Disturbed areas can be re-vegetated with a grass cover by seeding with an appropriate mixture of:
 - Eragrostis curvula
 - Eragrostis chloromelas
 - Cynodon dactylon
 - Sporobolus africanus
 - Digitaria trichalaenoides
 - Panicum maximum
 - Chloris Gayana Soil stabilizer
 - Themeda triandra Fire resistant
 - Hyparrhenia hirta Less palatable and drought resistant and protects and stabilise soil.
 - Heteropogon contortus Less palatable and hardy grass that can grow in poor soil
 - Trachypogon spicatus Protection against soil erosion
 - None of these grasses poses any threat to proliferation. Seeding would take place when the phases are rehabilitated or in the spring from August to October and in autumn from March to middle April at an application rate of 7kg/ha each of the species mentioned. If the seeding application was unsuccessful the area should be treated with additional seed applications during the rain season.

- It is recommended that some tree species be planted on the benches in the excavation during the rehabilitation process. Individual tree species can be planted with distances no less than 5-10m apart.
- The following species are found in the indigenous forests in the Transkei and will provide unique ecosystem functions:
 - Euphorbia grandidens
 - Buxus macowanni
 - Capparis tomentosa
 - Coddia rudis
 - Ptaeroxylon obliquum
 - Nuxia floribunda
- All of the above species can be obtained with some effort. For every tree a hole (0,5 x 0,5 x 0,5m) must be prepared by digging out some of the soil and filling it with a 75:25 mixture of good topsoil and compost and very light application 2:3:2. Before the plant is introduced the soil mixture must be watered well. Once planted, and the remainder of the soil introduced, the trees must be watered again and be repeated at least evert week for 2 months. Specimens of at least 1m high should be used to expedite the mitigation of visual impact.
- All topsoil that is available should be collected and properly stockpile to be used for the vegetation/ rehabilitation of the mining area after completion. The topsoil will include seeds of the ground cover and herbaceous species normally found in the area. Due to the presence of the invasive species and alien species the top soil would also contain some of these seeds and it is thus very important to routinely check the area during and after the rehabilitation of the mine for these species and to immediately remove any new plants that should establish. To counteract the rapid erosion that occurs in this region vegetation cover should be established as soon as possible.

Management of Invasive Plant Species:

- An invasive plant species management plan (Appendix I) must be implemented at the site to ensure the management and control of all species regarded as Category 1a and 1b invasive species in terms of NEM:BA (National Environmental Management: Biodiversity Act 10 of 2004 and regulations applicable thereto). Weed/alien clearing must be done on an ongoing basis throughout the life of the mining activities.
- No planting or importing of any alien species to the site for landscaping, rehabilitation or any other purpose may be allowed.
- All stockpiles (topsoil & overburden) must be kept free of invasive plant species.

- Management must take responsibility to control declared invader or exotic species on the rehabilitated areas. The following control methods can be used:
 - The plants can be uprooted, felled, or cut off and can be destroyed completely.
 - The plants can be treated chemically by a registered pest control officer (PCO) using an herbicide recommended for use by the PCO in accordance with the directions for the use of such an herbicide.

FAUNA

Protection of Fauna:

- Site access should be controlled and no unauthorised persons should be allowed onto the site.
- Any fauna directly threatened by the associated activities should be removed to a safe location by a site manager.
- The collection/trapping, hunting, or poisoning of any animals at the site is strictly forbidden. Signs must be put up to enforce this. Personnel should not be allowed to wander off demarcated areas.
- A pre-construction walk-through is required to ensure that there are no animals or bird nest that could be harmed by the site establishment activities. Reptiles that occur in the developing footprint should be chased away and tortoises should be appropriately captured and relocated to abutting areas.
- Care must be taken to relocate the nests to areas outside the mine or transfer the chicks and eggs to bird sanctuaries.
- Fires must not be allowed on site.
- All hazardous materials should be stored in the appropriate manner to prevent contamination of the site. Any accidental chemical, fuel, and oil spills that occur at the site should be cleaned up in the appropriate manner as related to the nature of the spill.
- All construction and maintenance motor vehicle operators should undergo an environmental induction that includes instruction on the need to comply with speed limits, to respect all forms of wildlife. All vehicles should adhere to a low speed limit (40 km/h) to avoid collisions with susceptible species.
- Construction vehicles must be limited to a minimal footprint on site (no movement outside of the earmarked footprint).
- Workers must be instructed to report any animals that may be trapped in the working area.
- Ensure that cables and connections are insulated successfully to reduce electrocution risk.
- Use environmentally friendly chemical products.

- No litter, food or other foreign material may be thrown or left around the site.
- Communication channels must be established between the abattoir and the explosive personnel to coordinate blasting schedules, ensuring that no food is placed at the vulture feeding site on those days to avoid attracting vultures.
- The quarry area should be fenced off due to the dangers posed by high production faces, ensuring it does not pose a threat to animals, including cattle and other livestock.
- The following mitigation measures were provided by the Zoological Report done by Stellenryck Environmental Solutions (Appendix M2):
 - Attention must be given to fools and slow-moving animals that might occur on the mining area. Before the topsoil is removed in a certain phase someone must walk through the site to ensure that there are no animals that could be harmed by the excavator. Reptiles that occur in the proposed mine area should be chased away and tortoises should be appropriately captured and relocated to abutting areas.
 - Some birds species might build a nest of grass and twigs on the ground or construct a nest between grass turfs. Some of these nests may contain chicks or eggs therefore care must be taken to carefully relocate the nest to areas outside the mine area before mining commence or if possible to relocate chicks or eggs to bird sanctuaries.
 - Some animals take shelter and live in Burrows. Borrowing animals are able to detect prey items using seismic cues and therefore these animals would be able to use the vibrations of vehicles and excavators to realize their potential vulnerability and relocate to other areas away from danger by using the long burrow systems, however care must be taken not with these burrowing animals when the excavator is used and the proposed mine area.
 - The Drakensberg Foothill moist grassland visitation at the area may provide shelter for small animals or nesting opportunities for some species and therefore care must be taken to not have any impact on animals that have taken refuge in the vegetation.
 - It is crucial that no animal species that enter the mining area will be harmed in any way. Animals that may be injured for mining activities should be relocated carefully to a secure area outside the mine area. This must be discussed with employees on site
 - Animals entering or residing in the mine era should not be disturbed. No capturing, hunting or poaching of animals will be allowed inside or outside the mine area. Employees caught interfering with animals must be removed from the mine site by the owner or manager immediately. This aspect to be included in the environmental awareness program.

- No trespassing on the landowners property may occur and employee access must be restricted to the approved mine areas.
- No person may carry out a restricted activity in terms of the list of Threatened or Protected species (TOPS) regulations i.e. killing, catching, hunting by any method or device including searching, injuring with intent to hunt, catch or kill any such specimen involving a TOPS specimen without a TOPS permit. The applicant will take full responsibility for any animals that is provided to be killed by a member of quarry's staff. The applicant will implement environmental awareness program and ensure all employees are coherent and the above regard who stop
- An expert who holds a competency certificate to handle dangers and venomous reptiles should be contracted to remove any animals that may cause harm to employees at the mine site.
- Communication channels must be set up between the abattoir and the explosive personnel with regards to when blasting will take place so that no food is placed out at the restaurant to attract the vultures on that day.
- Veld Fires should be prevented by not allowing open fires or smoking near the mine area. If need be, fires should be kept in an enclosed area on a hard surface. Fires are critical in grassland vegetation especially in winter and could be detrimental for wild and indigenous fauna. Therefore, a fire break should be created around the quarry area and Fire Fighting protocol should be compiled. A fire extinguisher should be kept at the quarry at all times.
- The quarry area should be fenced due to the dangers of the high production phases to ensure that it does not hold any threat to animals including cattle and other livestock.
- Proper housekeeping with emphasis on waste management should be applied. Plastic and wire could be lethal to cattle and other animals and should therefore be controlled. Household waste disposal will be through depositing waste in strategically positioned containers fitter with scavenger proof lids.
- \circ $\;$ Quarry staff will not poison scavengers or varmints.
- Electrical wires should be isolated to prevent any animals from being shocked.
- Fuel transport to drainage lines and the river will be prevented to not have an effect on aquatic species. Therefore, fuel control protocols will be in place.

CULTURAL AND HERITAGE ENVIRONMENT

Archaeological, Heritage and Palaeontological Aspects:

• If any significant archaeological remains are found which cannot be avoided by, or excluded from the quarrying, they will require mitigation prior to any quarry-related

activities on the site. A Workplan application will need to be made to ECPHRA to conduct this work.

- Should any human remains be encountered at any stage during the works associated with the project, work must in the vicinity must cease immediately, the remains must be left in situ but made secure and the project archaeologist and ECPHRA must be notified immediately to make a decision about how to deal with the remains.
- All mining must be confined to the development footprint area.
- If during the pre-construction phase, construction, operations or closure phases of this
 project, any person employed by the developer, one of its subsidiaries, contractors and
 subcontractors, or service provider, finds any artefact of cultural significance or heritage
 site, this person must cease work at the site of the find and report this find to their
 immediate supervisor, and through their supervisor to the senior on-site manager.
- It is the responsibility of the senior on-site Manager to make an initial assessment of the extent of the find and confirm the extent of the work stoppage in that area.
- The senior on-site Manager must inform the ECO of the chance find and its immediate impact on operations. The ECO must then contact a professional archaeologist for an assessment of the finds who must notify the ECPHRA.
- Work may only continue once the go-ahead was issued by SAHRA.

GENERAL

Waste Management:

- Regular vehicle maintenance, repairs and services may only take place at the workshop and service area. If emergency repairs are needed on equipment not able to move to the workshop, drip trays must be present. All waste products must be disposed of in a closed container/bin to be removed from the emergency service area (same day) to the workshop to ensure proper disposal. This waste must be treated as hazardous waste and must be disposed of at a registered hazardous waste handling facility, alternatively collected by a registered hazardous waste handling contractor. The safe disposal certificates must be filed for auditing purposes.
- If a diesel bowser is used on site, it must always be equipped with a drip tray. Drip trays
 must be used during each refuelling event. The nozzle of the bowser needs to rest in a
 sleeve to prevent dripping after refuelling.
- Site management must ensure drip trays are cleaned after each use. No dirty drip trays may be used on site. The dirty rags used to clean the drip trays must be disposed as

hazardous waste into a designated bin at the workshop, where it is incorporated into the hazardous waste removal system.

- Any effluents containing oil, grease or other industrial substances must be collected in a suitable receptacle and removed from the site, either for resale or for appropriate disposal at a recognized facility. Proof of safe disposal must be filed for auditing purposes.
- An oil spill kit must be obtained, and the employees must be trained in the emergency procedures to follow when a spill occurs as well as the application of the spill kit.
- Spills must be cleaned up immediately, within two hours of occurrence, to the satisfaction of the Regional Manager (DMRE) by removing the spillage together with the polluted soil and containing it in a designated hazardous waste bin until it is disposed of at a recognised facility. Proof must be filed.
- Suitable covered receptacles must be always available and conveniently placed for the disposal of general waste.
- Non-biodegradable refuse such as glass bottles, plastic bags, metal scrap, etc., must be stored in a container with a closable lid at a collecting point to be collected at least once a month and disposed of at a recognized landfill site. Specific precautions must be taken to prevent refuse from being dumped on or in the vicinity of the mine area. Proof of disposal must be available for auditing purposes.
- Biodegradable refuse must be handled as indicated above.
- Re-use or recycling of waste products must be encouraged on site.
- No waste may be buried or burned on the site.
- Ablution facilities must be provided in the form of a chemical toilet/s. The chemical toilet must be anchored (to prevent blowing/falling over) and shall be serviced at least once a week for the duration of the mining activities by a registered liquid waste handling contractor. The safe disposal certificates must be filed for auditing purposes.
- The use of any temporary, chemical toilet facilities must not cause any pollution to water sources or pose a health hazard. In addition, no form of secondary pollution should arise from the disposal of refuse or sewage from the temporary, chemical toilets. Any pollution problems arising from the above are to be addressed immediately by the permit holder.
- When small volumes of wastewater are generated during the life of the mine the following is applicable:
 - Water containing waste must not be discharged into the natural environment.
 - Measures to contain the wastewater and safely dispose thereof must be implemented.
- It is important that any significant spillage of chemicals, fuels etc. during the lifespan of the mining activities is reported to the Department of Water and Sanitation and other relevant authorities.

• Site management must implement the use of waste registers to keep record of the waste generated and removed from the mining area.

Storage/Handling of Hazardous Substances/Chemicals:

- Chemical storage areas must be placed on level ground to prevent offsite migration of any spilled product.
- The floor of the storage area must be impermeable to prevent seepage of spilled products into the ground or ground water.
- Access to the chemicals/substances must be controlled and require prior notification of an appropriate staff member.
- A Hazardous Substances Register must be maintained, and Safety Data Sheets (SDS) must be kept current for all chemicals used on site.
- All tanks for fuel/used oil must have additional containment in the form of an impermeable bund wall and foundation, raised above the floor, on plinths. The bund capacity must be sufficient to contain 110% of the tank's maximum capacity. The distance and height of the bund wall relative to that of the tank must also be taken into consideration to ensure that any spillage does not result in hydrocarbons/other substances spouting beyond the confines of the bund.
- The site manager must establish a formal inspection routine to check all equipment in the bund area, as well as the bund area itself for malfunctions or leakages. The bund area must be inspected at least weekly, and any accumulated rainwater removed and handled as contaminated water. All valves and outlets must be checked to ensure that its intact and closed securely.
- The bund base must slope towards an oil sump of sufficient size. Contaminated water may not be allowed to mix with clean water and must be contained until it is collected by a registered hazardous waste handling contractor or disposed of at a registered hazardous waste handling facility.
- Drip trays must be used underneath all stationary equipment or vehicles. Used drip trays must be placed within a bunded area and are not stored on bare soil. The wastewater originating from the cleaning of drip trays must be discarded into the oil sump.

Management of health and safety risks:

- Workers must have access to the correct personal protection equipment (PPE) as required by law.
- Sanitary facilities must be located within 100 m from any point of work.
- All operations must comply with the Mine Health and Safety Act, 1996 (Act No 29 of 1996).

- The type, duration and timing of the blasting procedures must be planned with due cognizance of other land users and structures in the vicinity.
- The surrounding landowners must be informed in writing ahead of each blasting event.
- The compliance of ground vibration and air blast levels must be monitored to USBM standards with each blasting event.
- A vibro recorder must be used to record all blasts.
- Audible warning of a pending blast must be given at least 3 minutes in advance of the blast.
- Measures to limit flyrock must be taken. All flyrock (of diameter 150 mm and larger) which falls beyond the working area, together with the rock spill must be collected and removed.

ix) Motivation where no alternative sites were considered.

Site Alternative 2 (S2) was assessed for the proposed mining but found not environmentally and practically suitable. Site alternative 1, was deemed the only viable site alternative as this is the only area that will be viable for the applicant due to the presence of the mineral reserve. Although the position of Site Alternative 2 will still allow the development of the quarry on the property, it is believed that the impact associated with this site alternative is of higher significance without the need or motivation justifying it.

x) Statement motivating the alternative development location within the overall site. (Provide a statement motivating the final site layout that is proposed)

Site Alternative 1 was identified during the assessment phase of the environmental impact assessment as the preferred and only site alternative. The following matters contributed to the identification of the preferred development footprint:

- Topography As mentioned earlier, the natural topography of the proposed excavated area can be described as Moderately rolling and mountainous, much incised by river gorges of drier vegetation types and by forest and covered in forb-rich grassland dominated by short bunch grasses including *Themeda triandra and Tristachya leucothrix*. The elevation loss from the proposed mining footprint to the town of Elliot to be 95.7 m over 2.93 km.
- 2. Visual Characteristics The viewshed analysis showed that the visual impact of the proposed aggregate mining operation will be of low significance. Upon closure, the quarry will be sculpted into gentle undulations, creating a minor landscape feature with a series of slopes and benches. Although the proposed mining area will be visible within a ±10 km radius, the visual impact will decrease as the distance between the development and the

observer increases. The small scale of the proposed operation, combined with mining within an existing excavation area, contributes to its low visual significance. If the Applicant successfully rehabilitates the mining area upon closure, no additional residual visual impact is expected. Given the impracticality of importing large volumes of fill material to restore the quarry to its original topography, the rehabilitation plan focuses on rendering the quarry safe and minimising its visual impact. The site must be rehabilitated to reduce the visual impact on the aesthetic value of the area to the minimum, ensuring that it blends seamlessly with the surrounding landscape.

- 3. Air and Noise Quality The proposed activity will contribute the emissions mechanical mining equipment to the receiving environment for the duration of the operational phase. Should the permit holder implement the mitigation measures proposed in this document and the EMPR the impact on the air quality of the surrounding environment is deemed to be of low significance and compatible with the current land use. The potential impact on the noise ambiance of the receiving environment is expected to be of low significance and representative of the traffic of the surrounding area.
- 4. Hydrology The proposed mining area falls within the upper reaches of the Mbashe Sub Water Management Area that is situated in the Mzimvubu to Kieskamma Water Management Area which is managed by the Department of Water and Sanitation (DWS). The proposed mining area does not fall within 500 m from a wetland and does not necessitate a Water Use License Application. Should the permit holder implement the mitigation measures proposed in this document and the EMPR the impact on the hydrology of the surrounding environment is deemed to be of low significance and compatible with the current land use.
- 5. Geology and Soil Geology is dominated by mudstones and sandstones of the Tarkastad Subgroup and the Molteno Formation (Karoo Supergroup) as well as intrusive dolerites of Jurassic age. The dominant soils on the sedimentary parent material are well drained, with a depth of more than 800 mm and clay content from 15–55%, representing soil forms such as Hutton, Clovelly, Griffin and Oatsdale. On the volcanic parent material (dolerite) the soils are represented by forms such as Balmoral, Shortlands and Vimy. Most common land types Ac and Fa.
- 6. As per the geological study done on the adjacent mining permit by Stellenryck Environmental Solutions (Appendix M), a definite dolerite deposit is present in the area, although the exact depth thereof is unknown. From all the geological, topographical and environmental data available, the likelihood that the dolerite intrusion present is in the form of sill or a saucer shaped sheet, is high. This is supported by the topographical factors, dip of the dolerite, lateral extent (present, although limited) of the intrusion and by the 3126 Queenstown Geological Survey Sheet. Two distinctive sets of joints were observed in the

study area, striking northwest-southeast and northeast-southwest respectively, with constant dihedral angles of approximately 90°, resulting in an orthogonal joint system.

7. Mining, Biodiversity and Groundcover – The Mining and Biodiversity Guideline, compiled by the South African Mining and Biodiversity Forum (SAMBF) provides the mining sector with a practical, user-friendly manual for integrating biodiversity considerations into planning processes and managing biodiversity during the developmental and operational phases of a mine, from exploration through to closure.

When the mining footprint is layered over the Mining and Biodiversity Map, as shown in the figure below, the area falls over an area of high risk for mining therefore the risk is seen to be significant. The Mining and Biodiversity Guideline's describes areas of highrisk biodiversity importance as: "Critically endangered and endangered ecosystems." The guideline notes that environmental screening, the EIA and specialists should focus on confirming the presence and significance of biodiversity features and provide a sitespecific basis on which to apply the mitigation hierarchy to inform regulatory decisionmaking.

8. Fauna - According to Zoological Report (Appendix M1) done on the adjacent quarry, two endangered bird species, the Cape vulture (Gyps coprotheres) and the Grey crowned crane (Balearica regulorum), inhabit the area. The Cape vulture, classified as Endangered by the IUCN Red Data List and NEMBA (TOPS), faces threats from food supply shortages, contamination (poisoning), electrocution on power lines, habitat loss, and unsustainable harvesting for traditional and medicinal uses.

Various small mammals and reptiles occur are likely to on the property. The fauna at the site will not be impacted by the proposed mining activities as they will be able to move away or through the site, without being harmed. Workers should be educated and managed to ensure that no fauna at the site is harmed. If the mining permission is approved, the farm owner will be contacted before the start of any activities to ensure the safety of the workers and the animals on the site. Workers will be informed and managed to ensure that no fauna at the site is harmed. No poaching or hunting of animals will be allowed. All construction vehicles must adhere to a low-speed limit (<40km/h) to avoid collisions with susceptible species such as snakes and tortoises. Trenches and deep excavations should not be left open for extended periods of time as fauna may fall in and become trapped in them. Trenches which are exposed should contain soil ramps allowing fauna to escape the trench.

 Cultural and Heritage Environment - According to the Archaeological Desktop study conducted on the adjacent mining permit by Stellenryck Environmental Solutions (Pty) Ltd (Appendix M3), little systematic archaeological research has been conducted within the immediate area of the proposed development. Most previous archaeological research has focused on the wider regions of the north-eastern Cape, to the west of the proposed development.

Several relevant archaeological and heritage impact assessments have been conducted in the broader region, identifying numerous Middle and Later Stone Age artifact scatters and sites. These assessments have also found evidence of Iron Age agropastoralist occupation and interaction, indicated by the presence of broken earthenware, potsherds, and associated cultural materials and settlement patterns

10. Site Specific Infrastructure – The following is located within proximity:

- An existing quarry is located southeast of the site.
- Farmhouse approximately 500 m away
- Andrew's abattoir is located approximately 800m from the proposed quarry
- The R410 \pm 1.2km towards the west side of the site.

During the environmental impact assessment process, the feasibility of the proposed site was assessed to identify fatal flaws that are deemed as severe as to prevent the activity continuing or warrant a site or project alternative. The outcome of the assessment showed that should the mitigation measures and monitoring programmes proposed in this document be implemented, no fatal flaws could be identified that prevents the activity continuing.

i) Full description of the process undertaken to identify, assess and rank the impacts and risks the activity will impose on the preferred site (In respect of the final site layout plan) through the life of the activity.

(Including (i) a description of all environmental issues and risks that were identified during the environmental impact assessment process and (ii) an assessment of the significance of each issue and risk and an indication of the extent to which the issue and risk could be avoided or addressed by the adoption of mitigation measures)

During the impact assessment process, the following potential impacts were identified of each main activity in each phase. An initial significance rating (listed under *v*) *Impacts and Risks Identified*) was determined for each potential impact should the mitigation measures proposed in this document not be implemented on-site. The impact assessment process then continued in identifying mitigation measures to address the impact that the proposed mining activity may have on the surrounding environment.

The significance rating was again determined for each impact using the methodology as explained under *vi*) *Methodology Used in Determining and Ranking the Significance*. The impact ratings listed below was determined for each impact <u>after</u> bringing the proposed mitigation measures into consideration and therefore represents the final layout/activity proposal.

SITE ESTABLISHMENT & INFRASTRUCTURE DEVELOPMENT:

Alteration of the agricultural sense of place

									ç	Significance	•	
								Low	Low- Medium	Medium	Medium- High	High
Severity	Duration	Extent	Consequence	Probability	Frequency	Likelil	nood	1 - 4.9	5 - 9.9	10 - 14.9	15 – 19.9	20 - 25
Rating: M	edium		Site Layout Alte	Site Layout Alternative 1			Degr	ee of Mi	itigation: No	one		
2	3	1	1.6	5	5	5		8				

Visual intrusion as a result of site establishment

									ę	Significance	•	
								Low	Low- Medium	Medium	Medium- High	High
Severity	Duration	Extent	Consequence	Probability	Frequency	Likelił	nood	1 - 4.9	5 - 9.9	10 - 14.9	15 – 19.9	20 - 25
Rating: M	edium		Site Layout Alternative 1				Degr	ee of Mi	itigation: No	one		
2	4	1	2.3	3	5	4		9.2				

Potential impact on fauna within the footprint area

									ę	Significance	•	
									Low-		Medium-	
								Low	Medium	Medium	High	High
			Consequence					1 -		10 - 14.9	15 –	20 -
Severity	Duration	Extent		Probability	Frequency	Likelił	nood	4.9	5 - 9.9	10 - 14.9	19.9	25
Rating: M	edium		Site Layout Alternative 1				Degr	ee of Mi	itigation: Fu	ıll		
2	4	1	2.3	2	2	2		4.6				

Potential impact on vegetation and listed and/or protected plant species.

									:	Significance)	
									Low-		Medium-	
								Low	Medium	Medium	High	High
			Consequence					1 -		10 - 14.9	15 –	20 -
Severity	Duration	Extent		Probability	Frequency	Likelił	nood	4.9	5 - 9.9	10 - 14.9	19.9	25
Rating: M	ledium		Site Layout Alte				Degr	ee of M	itigation: Fu	ıll		
2	2	1	1.6	2	2	2		3.2				

Dust nuisance due to site establishment.

									ļ	Significance	e	
								Low	Low- Medium	Medium	Medium- High	High
			Consequence					Low	wealum		⊓ign 15 –	20 -
Severity	Duration	Extent	Consequence	Probability	Frequency	Likelił	nood	4.9	5 - 9.9	10 - 14.9	19.9	25
Rating: M	edium		Site Layout Alte	out Alternative 1			Degr	ee of M	itigation: Fu	ıll		
2	2	1	1.6	3	2	2.5		4				

Potential impact on archaeological/ paleontological artefacts

							Ş	Significance	•			
									Low-		Medium-	
								Low	Medium	Medium	High	High
			Consequence					1 -		10 - 14.9	15 –	20 -
Severity	Duration	Extent		Probability	Frequency	Likelił	nood	4.9	5 - 9.9	10 - 14.9	19.9	25
Rating: M	edium		Site Layout Alternative 1				Degr	ee of Mi	itigation: Fu	ıll		
2	5	1	2.6	4	1	2.5		6.6				

New job opportunities as a result of the mining operation (Positive Impact)

									ę	Significance	•	
									Low-		Medium-	
								Low	Medium	Medium	High	High
			Consequence					1 -		10 - 14.9	15 –	20 -
Severity	Duration	Extent		Probability	Frequency	Likelił	nood	4.9	5 - 9.9	10 - 14.9	19.9	25
Rating: M	edium		Site Layout Alte	ernative 1		Degr	ee of Mi	itigation: N/	Ά			
4	4	5	4.6	5	5	5		23				

STRIPPING AND STOCKPILING OF TOPSOIL AND/OR OVERBURDEN:

Visual intrusion caused by mining activities.

									;	Significance	9	
								Low	Low- Medium	Medium	Medium- High	High
Severity	Duration	Extent	Consequence	Probability	Frequency	Likelił	nood	1 - 4.9	5 - 9.9	10 - 14.9	15 – 19.9	20 - 25
Rating: M	edium		Site Layout Alternative 1				Degr	ee of M	itigation: No	one		
2	4	1	2.3	4	4	4 9.2						

Loss of stockpiled topsoil during mining and stockpiling

			Consequence Probability Frequency						ę	Significance	•	
									Low-		Medium-	
								Low	Medium	Medium	High	High
			Consequence					1 -		10 - 14.9	15 –	20 -
Severity	Duration	Extent		Probability	Frequency	Likelił	nood	4.9	5 - 9.9	10 - 14.9	19.9	25
Rating: M	edium		Site Layout Alternative 1				Degr	ee of Mi	itigation: Fu	ıll		
2	4	1	2.3	2	2	2		4.6				

Dust nuisance as a result of the disturbance of soil.

									ļ	Significanc	Ð	
								Low	Low- Medium	Medium	Medium- High	High
	1		Concoguonoo		1	1		1	Medium	Medium	45	20 -
Severity	Duration	Extent	Consequence	Probability	Frequency	Likeli	hood	4.9	5 - 9.9	10 - 14.9	15 –	20 - 25
Rating: M	ledium		Site Layout Alte	ernative 1		Degr	ee of M	itigation: Fu	ull			
2	4	1	2.3	2	2	2		4.6				

Noise nuisance generated by earthmoving machinery.

				sequence					;	Significance	9	
								Low	Low- Medium	Medium	Medium- High	High
Severity	Duration	Extent	Consequence	Probability	Frequency	Likelil	nood	1 - 4.9	5 - 9.9	10 - 14.9	15 – 19.9	20 - 25
Rating: M	edium		Site Layout Alte	ernative 1		Degr	ee of Mi	itigation: Fu	ıll			
3	3	1	2.3	4	2	3		6.9				

Infestation of the topsoil heaps and mining area with weeds or invader plant species.

									;	Significance)	
								Low	Low- Medium	Medium	Medium- High	High
			Consequence					1 -	Medium		15 –	20 -
Severity	Duration	Extent	Concequence	Probability	Frequency	Likelił	nood	4.9	5 - 9.9	10 - 14.9	19.9	25
Rating: M	edium		Site Layout Alternative 1				Degr	ee of Mi	tigation: Fu	ıll		
2	2	2	2	2	2	2		4				

Potential impact on local fauna due to disturbance and loss of available habitat.

									Ş	Significance)	
									Low-		Medium-	
								Low	Medium	Medium	High	High
			Consequence					1 -		10 - 14.9	15 –	20 -
Severity	Duration	Extent		Probability	Frequency	Likelił	nood	4.9	5 - 9.9	10 - 14.9	19.9	25
Rating: M	edium		Site Layout Alternative 1				Degr	ee of M	itigation: Fu	ıll		
3	3	1	2.3	4	2	3		6.9				

Potential erosion of denuded areas.

									ç	Significance	9	
								Low	Low- Medium	Medium	Medium- High	High
Severity	Duration	Extent	Consequence	Probability	Frequency	Likelił	nood	1 - 4.9	5 - 9.9	10 - 14.9	15 – 19.9	20 - 25
Rating: M	edium		Site Layout Alternative 1				Degr	ee of Mi	itigation: Fu	ıll		
2	4	1	2.3	2	2	2		4.6				

Loss of stockpiled material due to ineffective storm water control.

									ę	Significance	9	
								Low	Low- Medium	Medium	Medium- High	High
Severity	Duration	Extent	Consequence	Probability	Frequency	Likelił	nood	1 - 4.9	5 - 9.9	10 - 14.9	15 – 19.9	20 - 25
Rating: M	edium		Site Layout Alternative 1				Degr	ee of M	itigation: Fu	ıll		
3	3	1	2.3	4	2	3		6.9				

Potential contamination of footprint area and surface runoff as a result of hydrocarbon spillages

									Ş	Significance	9	
								1	Low-	Marthurs	Medium-	1.12 - 14
								Low	Medium	Medium	High	High
			Consequence					1 -		10 - 14.9	15 –	20 -
Severity	Duration	Extent		Probability	Frequency	Likelił	nood	4.9	5 - 9.9	10 - 14.9	19.9	25
Rating: M	edium		Site Layout Alternative 1				Degr	ee of Mi	itigation: Fu	ıll		
2	4	1	2.3	2	2	2		4.6				

DRILLING AND BLASTING:

Health and safety risk posed by blasting activities.

									;	Significance	9	
								Low	Low- Medium	Medium	Medium- High	High
Severity	Duration	Extent	Consequence	Probability	Frequency	Likelił	nood	1 - 4.9	5 - 9.9	10 - 14.9	15 – 19.9	20 - 25
Rating: M	edium		Site Layout Alternative 1				Degr	ee of Mi	itigation: Fu	ıll		
3	3	1	2.3	4	2	3		6.9				

Dust nuisance caused by blasting activities.

									ļ	Significance	•	
								Low	Low- Medium	Medium	Medium- High	High
Severity	Duration	Extent	Consequence	Probability	Frequency	Likelił	nood	1 - 4.9	5 - 9.9	10 - 14.9	15 – 19.9	20 - 25
Rating: M	edium		Site Layout Alte		Degr	ee of M	itigation: Fu	ıll				
3	3	1	2.3	4	2	3		6.9				

									;	Significance	9	
									Low-		Medium-	
								Low	Medium	Medium	High	High
			Consequence					1 -		10 11 0	15 –	20 -
Severity	Duration	Extent		Probability	Frequency	Likelił	nood	4.9	5 - 9.9	10 - 14.9	19.9	25
Rating: M	edium		Site Layout Alte				Degr	ee of M	itigation: Fu	ıll		
3	3	1	2.3	4	2	3		6.9				

EXCAVATION, LOADING AND HAULING TO THE PROCESSING PLANT

Visual intrusion as a result of excavation and from loading and vehicles transporting the material.

									;	Significance)	
								Low	Low- Medium	Medium	Medium- High	High
Severity	Duration	Extent	Consequence	Probability	Frequency	Likelił	nood	1 - 4.9	5 - 9.9	10 - 14.9	15 – 19.9	20 - 25
Rating: M	edium		Site Layout Alternative 1				Degr	ee of Mi	itigation: No	one		
3	3	1	2.3	4	2	3		6.9				

Dust nuisance due to excavation and from loading and vehicles transporting the material.

									ļ	Significance	9	
								Low	Low- Medium	Medium	Medium- High	High
Severity	Duration	Extent	Consequence	Probability	Frequency	Likelił	nood	1 - 4.9	5 - 9.9	10 - 14.9	15 – 19.9	20 - 25
Rating: M	edium		Site Layout Alternative 1				Degr	ee of Mi	itigation: Fu	ull		
2	4	1	2.3	2	2	2		4.6				

Noise nuisance as a result of the mining activities.

									ę	Significance	9	
								Low	Low- Medium	Medium	Medium- High	High
Severity	Duration	Extent	Consequence	Probability	Frequency	Likelil	nood	1 - 4.9	5 - 9.9	10 - 14.9	15 – 19.9	20 - 25
Rating: M	ledium		Site Layout Alte	Layout Alternative 1			Degr	ee of M	itigation: Fu	ıll		
2	4	1	2.3	2	2	2 4.6						

Unsafe working environment for employees.

									;	Significance	9	
								Low	Low- Medium	Medium	Medium- High	High
Severity	Duration	Extent	Consequence	Probability	Frequency	Likelił	nood	1 - 4.9	5 - 9.9	10 - 14.9	15 – 19.9	20 - 25
Rating: M	edium		Site Layout Alternative 1				Degr	ee of Mi	itigation: Fu	ıll		
3	3	1	2.3	4	2	3		6.9				

Soil contamination from hydrocarbon spills and/or littering.

									ę	Significance)	
									Low-		Medium-	
								Low	Medium	Medium	High	High
			Consequence					1 -		10 - 14.9	15 –	20 -
Severity	Duration	Extent		Probability	Frequency	Likelił	hood	4.9	5 - 9.9	10 - 14.9	19.9	25
Rating: M	edium		Site Layout Alternative 1				Degr	ee of Mi	itigation: Fu	ıll		
2	2	1	1.6	3	3	3		5				

Potential impact on areas of palaeontological concern.

									;	Significance	9	
								Low	Low- Medium	Medium	Medium- High	High
Severity	Duration	Extent	Consequence	Probability	Frequency	Likelił	nood	1 - 4.9	5 - 9.9	10 - 14.9	15 – 19.9	20 - 25
Rating: M	edium		Site Layout Alte	Layout Alternative 1			Degr	ee of Mi	itigation: Fu	ıll		
2	4	1	2.3	2	2	2		4.6				

Potential impact on surrounding acritical wetlands

									:	Significance	e	
									Low-		Medium-	
								Low	Medium	Medium	High	High
			Consequence			1		1 -		10 - 14.9	15 –	20 -
Severity	Duration	Extent		Probability	Frequency	Likelił	nood	4.9	5 - 9.9	10 - 14.9	19.9	25
Rating: M	edium		Site Layout Alte				Degr	ee of Mi	itigation: No	one		
1	4	1	2	2	1	1.5		3				

Facilitation of erosion due to mining activities.

									ę	Significance	e	
								Low	Low- Medium	Medium	Medium- High	High
Severity	Duration	Extent	Consequence	Probability	Frequency	Likelil	nood	1 - 4.9	5 - 9.9	10 - 14.9	15 – 19.9	20 - 25
Rating: M	ledium		Site Layout Alte	ernative 1			Degr	ee of M	itigation: Fu	ull		
2	2	1	1.6	3	3	3		5				

PROCESSING, STOCKPILING AND TRANSPORTING OF MATERIAL:

Dust nuisance generated at the processing plant.

									ļ	Significance)	
								Low	Low- Medium	Medium	Medium- High	High
Severity	Duration	Extent	Consequence	Probability	Frequency	Likelił	nood	1 - 4.9	5 - 9.9	10 - 14.9	15 – 19.9	20 - 25
Rating: M	edium		Site Layout Alte	ernative 1				ee of M	itigation: Fu	ıll		
2	2	1	1.6	2	2	2		3.2				

Noise nuisance stemming from operation of the processing plant.

									;	Significance)	
								Low	Low- Medium	Medium	Medium- High	High
Severity	Duration	Extent	Consequence	Probability	Frequency	Likelił	nood	1 - 4.9	5 - 9.9	10 - 14.9	15 – 19.9	20 - 25
Rating: M	edium		Site Layout Alte	yout Alternative 1			Degr	ee of M	itigation: Fu	ıll		
2	2	1	1.6	2	2	2		3.2				

Visual intrusion as a result of operation of the processing plant.

									ę	Significance	•	
									Low-		Medium-	
								Low	Medium	Medium	High	High
			Consequence					1 -		10 - 14.9	15 –	20 -
Severity	Duration	Extent		Probability	Frequency	Likelił	nood	4.9	5 - 9.9	10 - 14.9	19.9	25
Rating: M	edium		Site Layout Alte	ayout Alternative 1			Degr	ee of Mi	itigation: Fu	ıll		
3	3	1	2.3	4	2	3		6.9				

Potential contamination of environment due to improper waste management.

									ę	Significance	9	
								Low	Low- Medium	Medium	Medium- High	High
Severity	Duration	Extent	Consequence	Probability	Frequency	Likelił	nood	1 - 4.9	5 - 9.9	10 - 14.9	15 – 19.9	20 - 25
Rating: M	edium		Site Layout Alternative 1				Degr	ee of Mi	itigation: Fu	ıll		
2	4	1	2.3	2	2	2		4.6				

Overloading of trucks impacting road infrastructure

									;	Significance	9	
								Low	Low- Medium	Medium	Medium- High	High
Severity	Duration	Extent	Consequence	Probability	Frequency	Likelił	nood	1 - 4.9	5 - 9.9	10 - 14.9	15 – 19.9	20 - 25
Rating: M	edium		Site Layout Alte	vout Alternative 1			Degr	ee of Mi	itigation: Fu	ıll		
3	3	1	2.3	4	4	4		9.2				

Degradation of the access road

									ļ	Significance	•	
								Low	Low- Medium	Medium	Medium- High	High
Severity	Duration	Extent	Consequence	Probability	Frequency	Likelił	nood	1 - 4.9	5 - 9.9	10 - 14.9	15 – 19.9	20 - 25
Rating: M	edium		Probability Frequency Site Layout Alternative 1				Degr	ee of M	itigation: Fu	ıll		
3	3	1	2.3	4	4	4		9.2				

CUMULATIVE IMPACTS:

Impact the broad-scale ecological processes - The loss of unprotected vegetation types on a cumulative basis from the broad area may impact the country's ability to meet its conservation targets.

									Ş	Significance	9	
									Low-		Medium-	
								Low	Medium	Medium	High	High
			Consequence					1 -		10 - 14.9	15 –	20 -
Severity	Duration	Extent		Probability	Frequency	Likelił	nood	4.9	5 - 9.9	10 - 14.9	19.9	25
Rating: M	ating: Medium Extent Site Layout Alternative 1						Degr	ee of M	itigation: Pa	artial		
2	4	1	2.3	3	1	2		4.6				

Transformation of intact habitat would contribute to the fragmentation of the landscape and would potentially disrupt the connectivity of the landscape for fauna, avifauna, and flora and impair their ability to respond to environmental fluctuations.

									;	Significance	9	
								Low	Low- Medium	Medium	Medium- High	High
Severity	Duration	Extent	Consequence	Probability	Frequency	Likelił	nood	1 - 4.9	5 - 9.9	10 - 14.9	15 – 19.9	20 - 25
Rating: M	edium		Site Layout Alte	ernative 1			Degr	ee of Mi	itigation: Pa	artial		
2	4	1	2.3	3	1	2		4.6				

SLOPING AND LANDSCAPING DURING REHABILITATION:

Safety risk posed by un-sloped areas

									ç	Significance)	
								Low	Low- Medium	Medium	Medium- High	High
Severity	Duration	Extent	Consequence	Probability	Frequency	Likelił	nood	1 - 4.9	5 - 9.9	10 - 14.9	15 – 19.9	20 - 25
Rating: M	edium		Site Layout Alte				Degr	ee of Mi	itigation: Fu	ıll		
3	3	1	2.3	4	4	4		9.2				

Erosion of returned topsoil after rehabilitation

									ę	Significance	9	
								Low	Low- Medium	Medium	Medium- High	High
Severity	Duration	Extent	Consequence	Probability	Frequency	Likelil	nood	1 - 4.9	5 - 9.9	10 - 14.9	15 – 19.9	20 - 25
Rating: M	ledium		Site Layout Alte	ernative 1			Degr	ee of M	itigation: Fu	ıll		
3	3	1	2.3	4	4	4		9.2				

Infestation of the reinstated areas by weeds and invader plant species

									ç	Significance)	
								Low	Low- Medium	Medium	Medium- High	High
Severity	Duration	Extent	Consequence	Probability	Frequency	Likelil	nood	1 - 4.9	5 - 9.9	10 - 14.9	15 – 19.9	20 - 25
Rating: M	edium		Site Layout Alte	ernative 1			Degr	ee of M	itigation: Fu	ıll		
3	3	1	2.3	4	4	4		9.2				

Potential impact associated with litter/waste left at the mining area

									Ś	Significance)	
								Low	Low- Medium	Medium	Medium- High	High
Severity	Duration	Extent	Consequence	Probability	Frequency	Likelił	nood	1 - 4.9	5 - 9.9	10 - 14.9	15 – 19.9	20 - 25
Rating: M	edium		Site Layout Alte	ernative 1			Degr	ee of M	itigation: Fu	ıll		
3	3	1	2.3	4	4	4		9.2				

Return of the mining area to landscape feature upon closure (Positive Impact)

									ę	Significance	e	
									Low-		Medium-	
								Low	Medium	Medium	High	High
			Consequence					1 -		10 110	15 –	20 -
Severity	Duration	Extent		Probability	Frequency	Likelil	nood	4.9	5 - 9.9	10 - 14.9	19.9	25
Rating: M	Rating: Medium Site			Site Layout Alternative 1			Degr	ee of M	itigation: N/	Ά		

3 5 1 3 5 5 5	15
---------------	----

j) Assessment of each identified potentially significant impact and risk

(This section of the report must consider all the known typical impacts of each of the activities (including those that could or should have been identified by knowledgeable persons and not only those that were raised by registered interested and affected parties).

ACTIVITY	POTENTIAL IMPACT	ASPECTS AFFECTED	PHASE	SIGNIFICANCE	MITIGATION TYPE	SIGNIFICANCE
Whether listed or not listed. (E.g. Excavations, blasting, stockpiles, discard dumps or dams, Loading, hauling and transport, Water supply dams and boreholes, accommodation, offices, ablution, stores, workshops, processing plant, storm water control, berms, roads, pipelines, power lines, conveyors, etcetcetc.)	(E.g. dust, noise, drainage surface disturbance, fly rock, surface water contamination, air pollution, etcetcetc.)		In which impact is anticipated. (E.g. Construction, commissioning, operational Decommissioning closure, post closure.)	If not mitigated.	 (modify, remedy, control, or stop) through (e.g. noise control measures, storm water control, dust control, rehabilitation, design measures, blasting controls, avoidance, relocation, alternative activity etc etc) E.g. Modify through alternative method Control through noise control Control through management and monitoring through rehabilitation. 	If mitigated.
 Demarcation of site with visible beacons. 	 No impact could be identified other than the beacons being outside the boundaries of the approved mining area. 	N/A	Site Establishment & Operational Phase	• N/A	Control through management and monitoring.	• N/A
Site establishment and infrastructure development.	Alteration of the agricultural sense of place.	The impact may affect the agricultural opportunities of the property.	Site Establishment- and Decommissioning phase	Low-Medium	<u>Control & Remedy:</u> Proper housekeeping and storm water management.	Low-Medium
Site establishment and infrastructure development.	• Visual intrusion as a result of site establishment.	The visual impact may affect the aesthetics of the landscape.	Site Establishment- and Operational phase	• Medium	Control & Stop: Implementing good management practices.	Low-Medium

Table 26: Assessment of each identified potentially significant impact and risk

ACTIVITY	POTENTIAL IMPACT	ASPECTS AFFECTED	PHASE	SIGNIFICANCE	MITIGATION TYPE	SIGNIFICANCE
Stripping and stockpiling of topsoil and overburden.	 Visual intrusion caused by mining activities. 					
Site establishment and infrastructure development.	 Potential impact on vegetation and listed and/or protected plant species. 	This will impact on the biodiversity of the receiving environment.	Site Establishment-, Operational-, and Decommissioning Phase	Low- Medium	Control: Noise suppression methods and proper housekeeping.	• Low
 Site establishment and infrastructure development. Stripping and stockpiling of topsoil and overburden. 	 Potential impact on fauna within the footprint area. Potential impact on local fauna due to distrubance and loss of available habitat. 	This will impact on the biodiversity of the receiving environment.	Site Establishment-, Operational-, and Decommissioning Phase	Low-MediumLow - Medium	<u>Control & Remedy:</u> Proper housekeeping and implementation of an emergency response plan and waste management plan.	LowLow
 Site establishment and infrastructure development Stripping and 	 Dust nuisance due to site establishment 	This will impact on the biodiversity of the receiving environment.	Site Establishment-, Operational-, and Decommissioning Phase	Low - Medium	<u>Control & Remedy:</u> Proper housekeeping and implementation of an emergency response plan and waste management plan.	• Low
 stockpiling of topsoil and overburden. Excavation, Loading and Hauling to the processing plant 	 Noise nuisance generated by earthmoving machinery. 	This will impact on the biodiversity of the receiving environment.	Site Establishment-, Operational-, and Decommissioning Phase	• Medium	<u>Control & Remedy:</u> Proper housekeeping and implementation of an emergency response plan and waste management plan.	Low-Medium
	Unsafe working environment for employees	This will impact on the biodiversity of the receiving environment.	Site Establishment-, Operational-, and Decommissioning Phase	• Low - Medium	<u>Control & Remedy:</u> Proper housekeeping and implementation of an emergency response plan and waste management plan.	Low - medium

ACTIVITY	POTENTIAL IMPACT	ASPECTS AFFECTED	PHASE	SIGNIFICANCE	MITIGATION TYPE	SIGNIFICANCE
	 Soil contamination from hydrocarbon spills and/or littering 	This will impact on the biodiversity of the receiving environment.	Site Establishment-, Operational-, and Decommissioning Phase	• Medium	<u>Control & Remedy:</u> Proper housekeeping and implementation of an emergency response plan and waste management plan.	• Low - Medium
 Site establishment and infrastructure development. Excavation, loading and hauling to the processing plant. 	 Potential impact on archaeological artefacts. Potential impact on areas of palaeontological concerns. 	This could impact on the cultural and heritage legacy of the receiving environment.	Operational Phase	LowLow	<u>Control & Stop:</u> Implementing good management practices, as well as the chance-find protocol.	LowLow
Drilling and Blasting	 Health and safety risk posed by blasting activities 	This will impact on the biodiversity of the receiving environment	Operational Phase	Low - Medium	Control & Remedy: Proper housekeeping and implementation of an emergency response plan and waste management plan.	• Low
	 Dust nuisance caused by blasting activities 	This will impact on the biodiversity of the receiving environment	Operational Phase	Low - Medium	Control & Remedy: Proper housekeeping and implementation of an emergency response plan and waste management plan.	Low - Medium
	Noise nuisance as a result of blasting	This will impact on the biodiversity of the receiving environment	Operational Phase	Low - Medium	Control & Remedy: Proper housekeeping and implementation of an emergency response plan and waste management plan.	Low - Medium
Site establishment and infrastructure development.	 New job opportunities as a result of the mining operation (+) 	Contribution to the socio-economic status of the area.	Operational Phase	• Medium-High	Control: Proper site management.	Medium-High
	Dust nuisance generated at the processing plant	This will impact on the biodiversity of the receiving environment	Operational Phase	Low - Medium	Control & Remedy: Proper housekeeping and implementation of an emergency response plan and	• Low

	ACTIVITY	POTENTIAL IMPACT	ASPECTS AFFECTED	PHASE	SIGNIFICANCE	MITIGATION TYPE	SIGNIFICANCE
•	Processing,					waste management plan and Proper site management.	
	Stockpiling and transporting of material	 Noise nuisance stemming from operation of the processing plant 	This will impact on the biodiversity of the receiving environment	Operational Phase	• Low - Medium	Control & Remedy: Proper housekeeping and implementation of an emergency response plan and waste management plan and Proper site management.	• Low
		 Potential contamination of environment due to improper waste management 	This will impact on the biodiversity of the receiving environment	Operational Phase	• Low - Medium	Control & Remedy: Proper housekeeping and implementation of an emergency response plan and waste management plan and Proper site management.	• Low
		 Overloading of trucks impacting road infrastructure 	This will impact on the biodiversity of the receiving environment	Operational Phase	• Medium	Control & Remedy: Proper housekeeping and implementation of an emergency response plan and waste management plan and Proper site management.	Low-Medium
		 Potential impact on surrounding acritical wetlands 	This will impact on the biodiversity of the receiving environment	Operational Phase	Low-Medium	Control & Remedy: Proper housekeeping and implementation of an emergency response plan and waste management plan and Proper site management.	• Low
		 Degradation of the access road 	This will impact on the biodiversity of the receiving environment	Operational Phase	• Medium	Control & Remedy: Proper housekeeping and implementation of an emergency response plan and waste management plan and Proper site management.	• Low-Medium
		 Safety risk posed by un- sloped areas 	This will impact on the biodiversity of the receiving environment	Decommissioning Phase	• Medium	Control & Remedy: Proper housekeeping and implementation of an emergency response plan and	Low - Medium

ACTIVITY	POTENTIAL IMPACT	ASPECTS AFFECTED	PHASE	SIGNIFICANCE	MITIGATION TYPE	SIGNIFICANCE
Sloping and					waste management plan and Proper site management.	
landscaping during rehabilitaition	Erosion of returned topsoil after rehabilitation	This will impact on the biodiversity of the receiving environment	Decommissioning Phase	• Medium	Control & Remedy: Proper housekeeping and implementation of an emergency response plan and waste management plan and Proper site management	• Low - Medium
	 Infestation of the reinstated areas by weeds and invader plant species 	This will impact on the biodiversity of the receiving environment	Decommissioning Phase	• Medium	Control & Remedy: Proper housekeeping and implementation of an emergency response plan and waste management plan and Proper site management	• Low - Medium
	 Potential impact associated with litter/waste left at the mining area 	This will impact on the biodiversity of the receiving environment	Decommissioning Phase	Low - Medium	Control & Remedy: Proper housekeeping and implementation of an emergency response plan and waste management plan and Proper site management	• Low
Cumulative Impacts	 Impact the broad-scale ecological processes - The loss of unprotected vegetation types on a cumulative basis from the broad area may impact the country's ability to meet its conservation targets. 	This will impact on the biodiversity of the receiving environment	Site Establishment-, Operational-, and Decommissioning Phase	• High-Medium	<u>Control & Remedy:</u> Proper housekeeping and implementation of an emergency response plan and waste management plan and Proper site management	• Medium
	Transformation of intact habitat would contribute to the fragmentation of the landscape and would potentially disrupt the connectivity of the landscape for fauna,	This will impact on the biodiversity of the receiving environment	Site Establishment-, Operational-, and Decommissioning Phase	• High- Medium	<u>Control & Remedy:</u> Proper housekeeping and implementation of an emergency response plan and waste management plan and Proper site management	• Medium

ACTIVITY	POTENTIAL IMPACT	ASPECTS AFFECTED	PHASE	SIGNIFICANCE	MITIGATION TYPE	SIGNIFICANCE
	avifauna, and flora and impair their ability to respond to environmental fluctuations.					

The supporting impact assessment conducted by the EAP must be attached as an appendix, marked Appendix G

k) Summary of specialist reports.

(This summary must be completed if any specialist reports informed the impact assessment and final site layout process and must be in the following tabular form):-

Table 27: Summary of specialist reports

LIST OF STUDIES UNDERTAKEN	RECOMMENDATIONS OF SPECIALIST REPORTS	SPECIALIST RECOMMENDATIONS THAT HAVE BEEN INCLUDED IN THE EIA REPORT	
		(Mark with X if applicable)	

The screening report for an environmental authorization, as required in terms of the 2014 NEMA EIA Regulations on the remaining extent of Portion 19 of farm Ecowa 102, Chris Hani District Municipality of the Eastern Cape Province, identified the following list of specialist assessment for inclusion in the assessment report:

- Agricultural Impact Assessment;
- Archaeological and Cultural Heritage Impact Assessment;
- Paleontology Impact Assessment;
- Terrestrial Biodiversity Impact Assessment;
- Aquatic Biodiversity Impact Assessment;
- Hydrology Assessment;
- Noise Impact Assessment;

LIST OF STUDIES UNDERTAKEN	RECOMMENDATIONS OF SPECIALIST REPORTS	SPECIALIST	REFERENCE TO APPLICABLE
		RECOMMENDATIONS THAT	SECTION OF REPORT WHERE
		HAVE BEEN INCLUDED IN	SPECIALIST RECOMMENDATIONS
		THE EIA REPORT	HAVE BEEN INCLUDED
		(Mark with X if applicable)	

- Radioactivity Impact Assessment;
- Traffic Impact Assessment;
- Geotechnical Assessment;
- Socio-economic Assessment;
- Plant Species Assessment;
- Animal Species Assessment.
- Agricultural Impact Assessment (AIA):

As mentioned earlier, geology is dominated by mudstones and sandstones of the Tarkastad Subgroup and the Molteno Formation (Karoo Supergroup) as well as intrusive dolerites of Jurassic age. The dominant soils on the sedimentary parent material are well drained, with a depth of more than 800 mm and clay content from 15–55%, representing soil forms such as Hutton, Clovelly, Griffin and Oatsdale. On the volcanic parent material (dolerite) the soils are represented by forms such as Balmoral, Shortlands and Vimy. Most common land types Ac and Fa.

As per the geological study done on the adjacent mining permit by Stellenryck Environmental Solutions Appendix M), a definite dolerite deposit is present in the area, although the exact depth thereof is unknown. From all the geological, topographical and environmental data available, the likelihood that the dolerite intrusion present is in the form of sill or a saucer shaped sheet, is high. This is supported by the topographical factors, dip of the dolerite, lateral extent (present, although limited) of the intrusion and by the 3126 Queenstown Geological Survey Sheet. Two distinctive sets of joints were observed in the study area, striking northwest-southeast and northeast-southwest respectively, with constant dihedral angles of approximately 90°, resulting in an orthogonal joint system

LIST OF STUDIES UNDERTAKEN	RECOMMENDATIONS OF SPECIALIST REPORTS	SPECIALIST RECOMMENDATIONS THAT HAVE BEEN INCLUDED IN THE EIA REPORT	
		(Mark with X if applicable)	

Archaeological and Cultural Heritage Impact Assessment (HIA) & Paleontology Impact Assessment (PIA):

According to the Archaeological Desktop study conducted on the adjacent mining permit by Stellenryck Environmental Solutions (Pty) Ltd (Appendix M3), little systematic archaeological research has been conducted within the immediate area of the proposed development. Most previous archaeological research has focused on the wider regions of the north-eastern Cape, to the west of the proposed development.

Several relevant archaeological and heritage impact assessments have been conducted in the broader region, identifying numerous Middle and Later Stone Age artifact scatters and sites. These assessments have also found evidence of Iron Age agropastoralist occupation and interaction, indicated by the presence of broken earthenware, potsherds, and associated cultural materials and settlement patterns. Should the permit holder implement the mitigation measures proposed in this document and the EMPR the impact on the Archaeological and Cultural Heritage concern of the surrounding environment is deemed to be of low significance and compatible with the current land use

• Terrestrial Biodiversity Impact Assessment (TBIA) & Animal Species Assessment (ASA):

The site-specific information is based on the Botanical Report by Stellenryck Environmental Solutions, conducted for the existing quarry operation. The new application area directly borders the existing quarry and comprises the same vegetation type and ground cover as described in the report. Consequently, all findings and recommendations from Botanical Report are applicable to the new application area and should be implemented accordingly.

Thus, as per the botanical report (Appendix M1), some individuals of Boophone disticha and Aloe maculate were present on the adjacent site. A permit with reference to the PNCO is required for some of the species identified on site. The Boophone individuals are found scattered along the North-Eastern face of the hill and the Aloes are found in a small cluster along the rocky outcrops on the North-Western crest of the hill. Attempts must be made to translocate the Boophone and Aloe species found in the area. The process should not be too complicated provided that they are transplanted to an area with similar properties.

LIST OF STUDIES UNDERTAKEN	RECOMMENDATIONS OF SPECIALIST REPORTS	SPECIALIST	REFERENCE TO APPLICABLE
		RECOMMENDATIONS THAT	SECTION OF REPORT WHERE
		HAVE BEEN INCLUDED IN	SPECIALIST RECOMMENDATIONS
		THE EIA REPORT	HAVE BEEN INCLUDED
		(Mark with X if applicable)	

Aquatic Biodiversity Impact Assessment (ABIA) & Hydrology Assessment (HA):

As mentioned earlier, the proposed mining area falls within the upper reaches of the Mbashe Sub Water Management Area that is situated in the Mzimvubu to Kieskamma Water Management Area which is managed by the Department of Water and Sanitation (DWS). The proposed mining area does not fall within 500 m from a wetland and does not necessitate a Water Use License Application.

An artificial wetland is located approximately 510 m from the proposed mining area, however this is an extension of an existing mining operation for which the finding as per the initial assessment done for the mining were that the mining site does not host any off-stream wetlands hence the proposed development will impose a zero impact on sensitive aquatic systems. The area to the northeast of the proposed mine areas hosts a wetland system, however this wetland has been completely transformed and impacted on by agricultural activities, as the wetland has been ploughed and used as cultivation areas. Should the permit holder implement the mitigation measures proposed in this document and the EMPR the impact on the hydrology of the surrounding environment is deemed to be of low significance and compatible with the current land use

• Noise Impact Assessment (NIA):

The potential impact on the noise ambiance of the receiving environment is expected to be of low significance and representative of the machinery already operational at the property. Due to the small scale of the operation a NIA is not deemed applicable.

Radioactivity Impact Assessment

A radioactivity impact assessment is not deemed necessary for the proposed mining operation that will not store any chemicals on site, perform activities of radioactive nature or generate hazardous waste of radioactive nature.

LIST OF STUDIES UNDERTAKEN	RECOMMENDATIONS OF SPECIALIST REPORTS	SPECIALIST RECOMMENDATIONS THAT HAVE BEEN INCLUDED IN THE EIA REPORT	
		(Mark with X if applicable)	HAVE BEEN INCLUDED

Traffic Impact Assessment (TIA):

The Applicant intends to use the existing access road from the R410 to the designated mining permit area and extended as the open cast mining progress and will be rehabilitated as part of the final reinstatement of the area. In light of the small scale of the proposed operation a TIA is not deemed necessary, should the Applicant implement the mitigation measures to be proposed in the EMPr.

• Geotechnical Assessment:

No reason for a geotechnical assessment could be identified as no permanent infrastructure will be established at the proposed mining area.

• Socio-economic Assessment (SEA):

The material to be sourced from the mining area will be used for the upgrading of the road infrastructure in the vicinity of the site. The proposed mine will be operated on an area of the farm with very low agricultural potential. Should any additional workers to be required on this mining activity they will be sourced from the local community. Workers will daily be transported to the site. The establishment of the mining area on the farm will also assist the property owner in the diversification of their income. Considering this a SEA is not deemed applicable to this project.

In light of the above mentioned, we propose that the no specialist studies are currently deemed applicable to the proposed mining operation.

I) Environmental impact statement

i) Summary of the key findings of the environmental impact assessment;

The key findings of the environmental impact assessment entail the following:

Project Proposal

The Applicant, Ecowa Quarry (Pty) Ltd, applied for environmental authorisation (EA) and a mining permit to mine aggregate on the remaining extent of Portion 19 of farm Ecowa 102, Chris Hani District Municipality of the Eastern Cape Province. The mining method will make use of blasting to loosen the hard rock; the material will then be loaded and hauled to the crushing plant where it will be screened to various sized stockpiles. The aggregate will be stockpiled until it is transported from site using tipper trucks. All mining related activities will be contained within the approved mining permit boundaries. The proposed mining area is approximately 5 ha in extent and the applicant, intents to win material from the area for at least 2 years with a possible extension of another 3 years. The aggregate to be removed from the quarry will be used for construction industry in the vicinity. The proposed quarry will contribute to the upgrading / maintenance of road infrastructure, renewable energy projects and building contracts in and around the Eliot/ Khowa area.

Topography

As mentioned earlier, the natural topography of the proposed excavated area can be described as Moderately rolling and mountainous, much incised by river gorges of drier vegetation types and by forest, and covered in forb-rich grassland dominated by short bunch grasses including *Themeda triandra and Tristachya leucothrix*. The elevation loss from the proposed mining footprint to the town of Elliot to be 95.7 m over 2.93 km.

Visual Characteristics

The viewshed analysis showed that the visual impact of the proposed aggregate mining operation will be of low significance. Upon closure, the quarry will be sculpted into gentle undulations, creating a minor landscape feature with a series of slopes and benches. Although the proposed mining area will be visible within a ± 10 km radius, the visual impact will decrease as the distance between the development and the observer increases. The small scale of the proposed operation, combined with mining within an existing excavation area, contributes to its low visual significance. If the Applicant

successfully rehabilitates the mining area upon closure, no additional residual visual impact is expected. Given the impracticality of importing large volumes of fill material to restore the quarry to its original topography, the rehabilitation plan focuses on rendering the quarry safe and minimising its visual impact. The site must be rehabilitated to reduce the visual impact on the aesthetic value of the area to the minimum, ensuring that it blends seamlessly with the surrounding landscape.

Air and Noise Quality

The proposed activity will contribute the emissions mechanical mining equipment to the receiving environment for the duration of the operational phase. Should the permit holder implement the mitigation measures proposed in this document and the EMPR the impact on the air quality of the surrounding environment is deemed to be of low significance and compatible with the current land use. The potential impact on the noise ambiance of the receiving environment is expected to be of low significance and representative of the traffic of the surrounding area.

Geology and Soil

Geology is dominated by mudstones and sandstones of the Tarkastad Subgroup and the Molteno Formation (Karoo Supergroup) as well as intrusive dolerites of Jurassic age. The dominant soils on the sedimentary parent material are well drained, with a depth of more than 800 mm and clay content from 15–55%, representing soil forms such as Hutton, Clovelly, Griffin and Oatsdale. On the volcanic parent material (dolerite) the soils are represented by forms such as Balmoral, Shortlands and Vimy. Most common land types Ac and Fa.

As per the geological study done on the adjacent mining permit by Stellenryck Environmental Solutions (Appendix M), a definite dolerite deposit is present in the area, although the exact depth thereof is unknown. From all the geological, topographical and environmental data available, the likelihood that the dolerite intrusion present is in the form of sill or a saucer shaped sheet, is high. This is supported by the topographical factors, dip of the dolerite, lateral extent (present, although limited) of the intrusion and by the 3126 Queenstown Geological Survey Sheet. Two distinctive sets of joints were observed in the study area, striking northwest-southeast and northeast-southwest respectively, with constant dihedral angles of approximately 90°, resulting in an orthogonal joint system.

<u>Hydrology</u>

The proposed mining area falls within the upper reaches of the Mbashe Sub Water Management Area that is situated in the Mzimvubu to Kieskamma Water Management Area which is managed by the Department of Water and Sanitation (DWS). The proposed mining area does not fall within 500 m from a water resource which does not necessitate a Water Use License Application. Should the permit holder implement the mitigation measures proposed in this document and the EMPR the impact on the hydrology of the surrounding environment is deemed to be of low significance and compatible with the current land use.

Mining, Biodiversity and Groundcover

The Mining and Biodiversity Guideline, compiled by the South African Mining and Biodiversity Forum (SAMBF) provides the mining sector with a practical, user-friendly manual for integrating biodiversity considerations into planning processes and managing biodiversity during the developmental and operational phases of a mine, from exploration through to closure.

When the mining footprint is layered over the Mining and Biodiversity Map, as shown in the figure below, the area falls over an area of high risk for mining therefore the risk is seen to be significant. The Mining and Biodiversity Guideline's describes areas of high-risk biodiversity importance as: "Critically endangered and endangered ecosystems." The guideline notes that environmental screening, the EIA and specialists should focus on confirming the presence and significance of biodiversity features and provide a site-specific basis on which to apply the mitigation hierarchy to inform regulatory decision-making.

<u>Fauna</u>

According to Zoological Report (Appendix M1) done on the adjacent quarry, two endangered bird species, the Cape vulture (Gyps coprotheres) and the Grey crowned crane (Balearica regulorum), inhabit the area. The Cape vulture, classified as Endangered by the IUCN Red Data List and NEMBA (TOPS), faces threats from food supply shortages, contamination (poisoning), electrocution on power lines, habitat loss, and unsustainable harvesting for traditional and medicinal uses.

Various small mammals and reptiles occur are likely to on the property. The fauna at the site will not be impacted by the proposed mining activities as they will be able to move away or through the site, without being harmed. Workers should be educated and managed to ensure that no fauna at the site is harmed. If the mining permission is

approved, the farm owner will be contacted before the start of any activities to ensure the safety of the workers and the animals on the site. Workers will be informed and managed to ensure that no fauna at the site is harmed. No poaching or hunting of animals will be allowed. All construction vehicles must adhere to a low-speed limit (<40km/h) to avoid collisions with susceptible species such as snakes and tortoises. Trenches and deep excavations should not be left open for extended periods of time as fauna may fall in and become trapped in them. Trenches which are exposed should contain soil ramps allowing fauna to escape the trench.

Cultural and Heritage Environment

According to the Archaeological Desktop study conducted on the adjacent mining permit by Stellenryck Environmental Solutions (Pty) Ltd (Appendix M3), little systematic archaeological research has been conducted within the immediate area of the proposed development. Most previous archaeological research has focused on the wider regions of the north-eastern Cape, to the west of the proposed development.

Several relevant archaeological and heritage impact assessments have been conducted in the broader region, identifying numerous Middle and Later Stone Age artifact scatters and sites. These assessments have also found evidence of Iron Age agropastoralist occupation and interaction, indicated by the presence of broken earthenware, potsherds, and associated cultural materials and settlement patterns.

Site Specific Infrastructure

The following is located within proximity:

- An existing quarry is located south east of the site.
- Farm house approximately 500 m away
- Andrew's abattoir is located approximately 800m from the proposed quarry
- The R410 $-\pm$ 1.2km towards the west side of the site.

During the environmental impact assessment process, the feasibility of the proposed site was assessed to identify fatal flaws that are deemed as severe as to prevent the activity continuing or warrant a site or project alternative. The outcome of the assessment showed that should the mitigation measures and monitoring programmes proposed in this document be implemented, no fatal flaws could be identified that prevents the activity continuing.

ii) Final Site Map

Provide a map at an appropriate scale which superimposes the proposed overall activity and its associated structure and infrastructure on the environmental sensitivities of the preferred site indicating any areas that should be avoided, including buffers. Attach as Appendix.

See the map indicating site activities attached as Appendix C.

iii) Summary of the positive and negative impacts and risks of the proposed activity and identified alternatives;

The positive impacts associated with the project include:

- Possible work opportunities to local residents.
- Return of the mining area to its previous state upon closure of the project; and
- Diversification of the land use of the property.

Table 28:Potential negative impacts with a low-medium or higher significance/risk.

POTENTIAL IMPACT		SIGNIFICANCE (AFTER MITIGATION)		
3	Alteration of the agricultural sense of place	• Low-Medium		
3	Visual intrusion because of site establishment.	ວ Low-Medium		
3	Potential impact on fauna within the footprint area	З Low		
3	Potential impact on vegetation and listed and/or protected plant species.	τ Low - Medium		
3	Dust nuisance due to site establishment.	σ Low		
3	Potential impact on archaeological/ paleontological artefacts	ວ Low – Medium		
3	Visual intrusion caused by mining activities	ິວ Low – Medium		
3	Loss of stockpiled topsoil during mining and stockpiling	З Low		
3	Dust nuisance as a result of the disturbance of soil.	З Low		
3	Noise nuisance generated by earthmoving machinery.	ິວ Low-Medium		
I	Infestation of the topsoil heaps and mining area with weeds or invader plant species	τ Low		
3	Potential impact on local fauna due to disturbance and loss of available habitat.	ິ Low - Medium		
3	Potential erosion of denuded areas.	σ Low		

POTENTIAL IMPACT		SIGNIFICANCE (AFTER MITIGATION)
3	Loss of stockpiled material due to ineffective storm water control.	ວ Low – Medium
3	Potential contamination of footprint area and surface runoff as a result of hydrocarbon spillages	τ Low
3	Health and safety risk posed by blasting activities.	ວ Low - Medium
3	Dust nuisance caused by blasting activities.	ວ Low – Medium
3	Noise nuisance as a result of blasting.	ວ Low – Medium
3	Visual intrusion as a result of excavation and from loading and vehicles transporting the material.	্য Low – Medium
3	Dust nuisance due to excavation and from loading and vehicles transporting the material.	Э Low
3	Noise nuisance as a result of the mining activities.	σ Low
3	Unsafe working environment for employees.	ິ Low-Medium
3	Soil contamination from hydrocarbon spills and/or littering.	ື Low-Medium
3	Potential impact on areas of palaeontological concern.	σ Low
3	Potential impact on surrounding acritical wetlands	ι Low
3	Facilitation of erosion due to mining activities.	ິວ Low-Medium
3	Dust nuisance generated at the processing plant.	σ Low

POTENTIAL IMPACT		SIGNIFICANCE (AFTER MITIGATION)	
3	Noise nuisance stemming from operation of the processing plant.	उ Low	
3	Visual intrusion as a result of operation of the processing plant.	ຽ Low-Medium	
3	Potential contamination of environment due to improper waste management.	ι Low	
3	Overloading of trucks impacting road infrastructure	ິວ Low-Medium	
3	Degradation of the access road	ວັ Low-Medium	
3	Safety risk posed by un-sloped areas	ວ Low-Medium	
3	Erosion of returned topsoil after rehabilitation	ວັ Low-Medium	
3	Infestation of the reinstated areas by weeds and invader plant species	ვ Low-Medium	
3	Potential impact associated with litter/waste left at the mining area	ຽ Low-Medium	
3	Impact the broad-scale ecological processes - The loss of unprotected vegetation types on a cumulative basis from the broad area may impact the country's ability to meet its conservation targets.	ℑ 🗆 Low	
5	Transformation of intact habitat would contribute to the fragmentation of the landscape and would potentially disrupt the connectivity of the landscape for fauna, avifauna, and flora and impair their ability to respond to environmental fluctuations.	ℑ □ Low	

m) Proposed impact management objectives and the impact management outcomes for inclusion in the EMPr;

Based on the assessment and where applicable the recommendations from specialist reports, the recording of proposed impact management objectives, and the impact management outcomes for the development for inclusion in the EMPr as well as for inclusion as condition of authorisation.

MANAGEMENT OBJECTIVES	ROLE	MANAGEMENT ACTION	MANAGEMENT OUTCOME
TOPOGRAPHY Landscaping of Mining Area	Site Manager to ensure compliance with the guidelines as stipulated in the EMPR. Compliance to be monitored by the Environmental Control Officer.	 overburden. Dump rocks and coarse material removed from the excavation into the excavation. 	Effectively restoring the mined area to allow the return of land use to agricultural purposes.

Table 29: Proposed impact management objectives and the impact management outcomes for inclusion in the EMPR

MANAGEMENT OBJECTIVES	ROLE	MANAGEMENT ACTION	MANAGEMENT OUTCOME
		 consultation with a qualified specialist with experience in the area as it might not apply. If required by the Regional Manager (DMRE) the soil must be analysed and any deleterious effects on the soil arising from the mining operation must be corrected and the area be seeded with a vegetation seed mix to his/her specification. On completion of operations, deal with all structures or objects in accordance with section 44 of the Mineral and Petroleum Resources Development Act, 2002 (Act 28 of 2002). On completion of mining operations, scarify the surface of all plant-, stockpiling-, and/or office areas, if compacted due to hauling and dumping operations, to a depth of at least 200mm and graded it to an even surface condition. Where applicable/possible return topsoil to its original depth over the area. 	
VISUAL CHARACTERISTICS Visual mitigation	Site Manager to ensure compliance with the guidelines as stipulated in the EMPR. Compliance to be monitored by the Environmental Control Officer.	kept in good condition at all times.Store mining equipment in a dedicated area when not in use.	 Minimise the impact of the mining operations on the visual characteristics of the receiving environment during the operational phase and minimise the residual impact after closure.

MANAGEMENT OBJECTIVES	ROLE	MANAGEMENT ACTION	MANAGEMENT OUTCOME
AIR AND NOISE QUALITY Dust Mitigation	Site Manager to ensure compliance with the guidelines as stipulated in the EMPR. Compliance to be monitored by the Environmental Control Officer.	 Control the liberation of dust into the surrounding environment by the use of; inter alia, water spraying and/or other dust-allaying agents. Ensure continuous assessment of all dust suppression equipment to confirm its effectiveness in addressing dust suppression. Limit speed on the haul roads to 40 km/h on the access road to prevent the generation of excess dust. Minimise areas devoid of vegetation, and only remove vegetation immediately prior to mining. Install water sprayers at the crusher plant to alleviate dust generation from the conveyor belts. Minimise fines, blowing from the drop end of the crusher plant by attaching strips of used conveyor belts to the conveyor's end. Weekly remove compacted dust from the crusher plant to eliminate the dust source. Flatten loads to prevent spillage during transportation on public roads. Ensure dust generating activities comply with the National Dust Control Regulations, GN No R827 promulgated in terms of NEM:AQA, 2004 and ASTM D1739 (SANS 1137:2012). Implement best practice measures during the stripping of topsoil, excavation, and transporting of material from site to minimize potential dust impacts. 	Dust prevention measures are applied to minimise the impact.
AIR AND NOISE QUALITY Noise Mitigation	Site Manager to ensure compliance with the guidelines as stipulated in the EMPR.	 Ensure that employees and staff conduct themselves in an acceptable manner while on site. No loud music may be permitted at the mining area. 	• Prevent unnecessary noise to the environment by ensuring that noise from development activity is mitigated.

MANAGEMENT OBJECTIVES	ROLE	MANAGEMENT ACTION	MANAGEMENT OUTCOME
	Compliance to be monitored by the Environmental Control Officer.	 Ensure that all project related vehicles are equipped with silencers and maintained in a road worthy condition in terms of the National Road Traffic Act, 1996. Plan the type, duration and timing of the blasting procedures with due cognizance of other land users and structures in the vicinity. Notify the surrounding landowners in writing prior to each blasting occasion. Contract a qualified occupational hygienist to quarterly monitor and report on the personal noise exposure of the employees working at the mine. Monitoring must be in accordance with SANS 10083:2004 (Edition 5) sampling method as well as NEM: AQA 2004, SANS 10103:2008. Implement best practice measures to minimise potential noise impacts. 	
GEOLOGY AND SOIL Topsoil Handling	Site Manager to ensure compliance with the guidelines as stipulated in the EMPR. Compliance to be monitored by the Environmental Control Officer.	 mining. Carefully manage and conserve the topsoil throughout the stockpiling and rehabilitation process. 	Adequate fertile topsoil is available to rehabilitate the mined area.

MANAGEMENT OBJECTIVES	ROLE	MANAGEMENT ACTION	MANAGEMENT OUTCOME
		 plants (weeds or a cover crop) on the stockpiles will help to prevent erosion. Ensure that topsoil heaps do not exceed 1.5 m in order to preserve micro-organisms within the topsoil, which can be lost due to compaction and lack of oxygen. Keep temporary topsoil stockpiles free of invasive plant species. Vegetate the topsoil heaps to be stored longer than 6 months with an indigenous grass seed mix if vegetation does not naturally germinate within the first growth season. Divert storm- and runoff water around the stockpile area to prevent erosion. Spread the topsoil evenly, to a depth of 300 mm, over the rehabilitated area upon closure of the site. Strive to re-instate topsoil at a time of the year when vegetation cover can be established as quickly as possible afterwards, to that erosion of returned topsoil is minimized. The best time of year is at the end of the rainy season. Plant a cover crop immediately after spreading topsoil to stabilise the soil and protect it from erosion. Fertilise the cover crop for optimum production. Rehabilitation extends until the first cover crop is well established. Control run-off water with temporary banks, where necessary, to prevent accumulation of run-off causing down-slope erosion. Monitor the rehabilitated area for erosion, and appropriately stabilize if erosion do occur, for at least 12 months after reinstatement. 	

MANAGEMENT OBJECTIVES	ROLE	MANAGEMENT ACTION	MANAGEMENT OUTCOME
HYDROLOGY Erosion Control and Storm Water Management	Site Manager to ensure compliance with the guidelines as stipulated in the EMPR. Compliance to be monitored by the Environmental Control Officer.	 Limit clearing of vegetation to the proposed mining footprint and associated infrastructure. Ensure no clearing takes place outside the minimum required footprint. Divert stormwater around the topsoil heaps and mining areas to prevent erosion. Protect stockpiles from erosion and store it on flat areas surrounded by appropriate berms where possible. Ensure that adequate slope protection is provided when mining within steep slopes. Control the outflow of run-off water from the mining excavation to prevent down-slope erosion, by constructing temporary banks and ditches that will direct run-off water (if needed). These must be in place at any points where overflow out of the excavation might occur. Regularly monitor roads and other disturbed areas within the project for erosion and ensure problem areas receive follow-up monitoring to assess the success of the remediation. Rectify erosion problems within the mining area because of the mining activities immediately (within 48 hours) and monitored thereafter to ensure that it does not re-occur. Use silt/sediment traps/barriers where there is a danger of topsoil or material stockpiles eroding and entering downstream drainage lines and other sensitive areas. Regularly maintain and clear the sediment/silt barriers to ensure effective drainage of the areas. 	Impact on the environment caused by stormwater discharge is avoided and erosion is managed.

MANAGEMENT OBJECTIVES	ROLE	MANAGEMENT ACTION	MANAGEMENT OUTCOME
		 Conduct activity in terms of the Best Practice Guidelines for small-scale mining as developed by DWS. Restrict polluting activities including storage of mining fleet, equipment wash down facilities and vehicle maintenance yards to the workshop areas and ensure it takes place on impermeable hard standing surfaces, which formally drain to a dirty water drainage system at the site. Contain all fuels and chemicals stored or used on site in fit for purpose containers and store within designated storage areas. Ensure the designated storage areas are situated on an impermeable surface with a perimeter bund and a drainage sump. Size the volume of the bund and sump to contain at least 110% of the total volume of the fuel and chemicals being stored within the designated storage area. Ensure that the storage areas have a roof to prevent inflow of rainwater, which would require the sump to be emptied more frequently. 	
TERRESTRIAL BIODIVERSITY, CONSERVATION AREAS 	Site Manager to ensure compliance with the guidelines as stipulated in the EMPR. Compliance to be monitored by the Environmental Control Officer.	 The mining boundaries must be clearly demarcated, and all operations must be contained to the approved mining area. The area outside the mining boundaries must be declared a no-go area, and all staff must be educated accordingly. For threatened species that may not be destroyed, it is recommended that professional search and rescue service providers be used to remove such plants and to use them either for later rehabilitation work or other conservation projects. 	• Vegetation clearing is restricted to the authorised development footprint of the mine.

MANAGEMENT OBJECTIVES	ROLE	MANAGEMENT ACTION	MANAGEMENT OUTCOME
		 Permits must be kept on-site and in the possession of the flora search and rescue team at all times. Blanket clearing of vegetation must be limited to the proposed footprint and associated infrastructure. No clearing outside of the minimum required footprint to take place. Clearing of vegetation should be minimized and avoided where possible. Areas of indigenous vegetation, even secondary communities outside of the direct project footprint, should under no circumstances be fragmented or disturbed further. The on-site ECO must provide supervision and oversight of vegetation clearing activities and other activities which may cause damage to the environment, especially during the site establishment phase, when the majority of vegetation clearing is taking place. All vehicles must remain on demarcated roads and no unnecessary driving in the veld outside these areas may be allowed. No plant species, whether native or exotic, should be brought into, ore removed from, the project area, to prevent the spread of exotic or invasive species or the illegal collection of plants. 	

MANAGEMENT OBJECTIVES	ROLE	MANAGEMENT ACTION	MANAGEMENT OUTCOME
		 No plants may be translocated or otherwise uprooted or disturbed for rehabilitation or other purposes without express permission from the ECO and without the relevant permits. No fires must be allowed on-site. If deemed necessary by the ECO, a firebreak must be made around the periphery of the site in autumn every year. Vegetated areas inside the break should be burned (upon recommendation of the ECO) on a biennial basis if deemed necessary. The relevant veld burning legislation must be adhered to. The following mitigation measures were provided by the terrestrial biodiversity specialist (Appendix M2): Demarcate work areas during the construction phase to avoid affecting outside areas. Use physical barriers e.g., safety tape, not painted lines, and use signage. Prior to vegetation clearing activities, the area to be cleared should be walked on foot by 1-2 individuals to create a disturbance in order for fauna to move off. Sites should be disturbed only prior to the area having to be cleared. Any fauna threatened by the construction activities should be removed safely by an appropriately qualified environmental officer or removal specialist. 	

MANAGEMENT OBJECTIVES	ROLE	MANAGEMENT ACTION	MANAGEMENT OUTCOME
		 All construction vehicles should adhere to a speed limit of maximum 30 km/h to avoid collisions. All construction and maintenance motor vehicle operators should undergo an environmental induction that includes instruction on the need to comply with speed limits, to respect all forms of wildlife. Speed limits must still be enforced to ensure that road killings, dust and erosion is limited. Appropriate speed control measures and signs must be erected. Schedule activities and operations during least sensitive period; Construction and driving on roads at night should be restricted in order to reduce or prevent wildlife 	
		road mortalities which occur more frequently during this period	
		 Outside lighting should be designed and limited to minimise impacts on fauna. All outside lighting should be directed away from any sensitive areas. Fluorescent and mercury vapor lighting should be avoided, and sodium vapor (green/red) lights should be used wherever possible. 	
		 Minimise vegetation clearing to the minimum required. Areas should be cleared and disturbed on a needs basis only, as opposed to clearing and disturbing a number of sites simultaneously. 	

MANAGEMENT OBJECTIVES	ROLE	MANAGEMENT ACTION	MANAGEMENT OUTCOME
		 Provide all personnel and contractors to undergo Environmental Awareness Training to all personnel and contractors. A signed register of attendance must be kept for proof. Discussions The training must include. 	
		 The timing between clearing of an area and subsequent development must be minimized to avoid fauna from re-entering the site to be disturbed. 	
		 Any holes/deep excavations must be done in a progressive manner on a needs basis only. No holes/excavations may be left open overnight. In the event holes/excavations are required to remain open overnight, these areas must be covered to prevent fauna falling into these areas and subsequently inspected prior to backfilling. 	
		 Where possible, work should be restricted to one area at a time and be systematic. This is to reduce the number and extent of on-site activities, allowing fauna to move off as the Project progresses. This will give the smaller birds, mammals and reptiles a chance to weather the disturbance in an undisturbed zone close to their natural territories. 	
		 No construction activity is to occur at night. 	
		 Wildlife-permeable fencing with holes large enough for mongoose and other smaller 	

MANAGEMENT OBJECTIVES	ROLE	MANAGEMENT ACTION	MANAGEMENT OUTCOME
		 mammals should be installed, the holes must not be placed in the fence where it is next to a major road as this will increase road killings in the area. It should be made an offence for any staff to /take bring any plant species into/out of any portion of the PAOI. No plant species whether indigenous or exotic should be brought into/taken from the PAOI, to prevent the spread of exotic or invasive species or the illegal collection of plants. Bring plant species into/out of the PAOI should only be allowed for rehabilitation purposes. A Rehabilitation Plan must be implemented. Access roads should have run-off control features which redirect water flow and dissipate any energy in the water which may pose an erosion risk. All erosion observed should be rectified as soon as possible, using the appropriate erosion control structures and revegetation techniques. There should be follow-up rehabilitation and revegetation of any remaining denuded areas with local indigenous perennial grass, shrubs and trees 	
TERRESTRIAL BIODIVERSITY, CONSERVATION	Site Manager to ensure compliance with the guidelines as stipulated in the EMPR.	 Implement an invasive plant species management plan to control all invasive plant species on site in terms of NEM:BA, 2004 and CARA, 1983. Do 	 Mining area is kept free of invasive plant species.

MANAGEMENT OBJECTIVES	ROLE	MANAGEMENT ACTION	MANAGEMENT OUTCOME
AREAS AND GROUNDCOVER Management of invasive plant species.	Compliance to be monitored by the Environmental Control Officer.	 weed/alien ongoing clearing on throughout the life of the mining activities. Do not allow planting or importing of any alien species to the site for landscaping, rehabilitation or any other purpose. Keep all stockpiles (topsoil & overburden) free of invasive plant species. Control declared invader or exotic species on the rehabilitated areas. The following mitigation measures were provided by the Botanical Report done by Stellenryck Environmental Solutions (Appendix M1): The mining area will be reclaimed to a grass cover used for grazing. The nature of the soil on site and the post mining land use would require a seed mixture that includes palatable and less palatable species to facilitate in protection against wind and soil erosion. Disturbed areas can be re-vegetated with a grass cover by seeding with an appropriate mixture of: <i>Eragrostis curvula</i> <i>Eragrostis curvula</i> <i>Digitaria trichalaenoides</i> <i>Panicum maximum</i> <i>Chloris Gayana – Soil stabilizer</i> <i>Themeda triandra – Fire resistant</i> <i>Hyparrhenia hirta – Less palatable and stabilise soil.</i> 	

MANAGEMENT OBJECTIVES	ROLE	MANAGEMENT ACTION	MANAGEMENT OUTCOME
		 Heteropogon contortus – Less palatable and hardy grass that can grow in poor soil Trachypogon spicatus – Protection against soil erosion None of these grasses poses any threat to proliferation. Seeding would take place when the phases are rehabilitated or in the spring from August to October and in autumn from March to middle April at an application rate of 7kg/ha each of the species mentioned. If the seeding application was unsuccessful the area should be treated with additional seed applications during the rain season. It is recommended that some tree species be planted on the benches in the excavation during the rehabilitation process. Individual tree species can be planted with distances no less than 5-10m apart. The following species are found in the indigenous forests in the Transkei and will provide unique ecosystem functions: Euphorbia grandidens Buxus macowanni Coddia rudis Ptaeroxylon obliquum Nuxia floribunda All of the above species can be obtained with some effort. For every tree a hole (0,5 x 0,5 x 0,5m) must be prepared by digging out some of the soil and filling it with a 75:25 mixture of good topsoil and compost and very light application 	

MANAGEMENT OBJECTIVES	ROLE	MANAGEMENT ACTION	MANAGEMENT OUTCOME
		 2:3:2. Before the plant is introduced the soil mixture must be watered well. Once planted, and the remainder of the soil introduced, the trees must be watered again and be repeated at least evert week for 2 months. Specimens of at least 1m high should be used to expedite the mitigation of visual impact. All topsoil that is available should be collected and properly stockpile to be used for the vegetation/ rehabilitation of the mining area after completion. The topsoil will include seeds of the ground cover and herbaceous species normally found in the area. Due to the presence of the invasive species and alien species the top soil would also contain some of these seeds and it is thus very important to routinely check the area during and after the rehabilitation of the mine for these species and to immediately remove any new plants that should establish. To counteract the rapid erosion that occurs in this region vegetation cover should be established as soon as possible. 	
FAUNA Protection of fauna	Site Manager to ensure compliance with the guidelines as stipulated in the EMPR. Compliance to be monitored by the Environmental Control Officer.	 Site access should be controlled and no unauthorised persons should be allowed onto the site. Any fauna directly threatened by the associated activities should be removed to a safe location by a site manager. The collection/trapping, hunting, or poisoning of any animals at the site is strictly forbidden. Signs must be put up to enforce this. Personnel should not be allowed to wander off demarcated areas. Fires must not be allowed on site. 	Disturbance to fauna is minimised.

MANAGEMENT OBJECTIVES	ROLE	MANAGEMENT ACTION	MANAGEMENT OUTCOME
		 All hazardous materials should be stored in the appropriate manner to prevent contamination of the site. Any accidental chemical, fuel, and oil spills that occur at the site should be cleaned up in the appropriate manner as related to the nature of the spill. All construction and maintenance motor vehicle operators should undergo an environmental induction that includes instruction on the need to comply with speed limits, to respect all forms of wildlife. All vehicles should adhere to a low-speed limit (40 km/h) to avoid collisions with susceptible species. Construction vehicles must be limited to a minimal footprint on site (no movement outside of the earmarked footprint). All personnel must undergo environmental induction regarding fauna management and in particular awareness about not harming or collecting species such as snakes, tortoises and owls which are often persecuted out of superstition. Workers must be instructed to report any animals that may be trapped in the working area. Ensure that cables and connections are insulated successfully to reduce electrocution risk. No litter, food or other foreign material may be thrown or left around the site. 	

MANAGEMENT OBJECTIVES	ROLE	MANAGEMENT ACTION	MANAGEMENT OUTCOME
		The following mitigation measures were provided	
		by the Zoological Report done by Stellenryck	
		Environmental Solutions (Appendix M2):	
		\circ Attention must be given to fools and	
		slow-moving animals that might occur on	
		the mining area. Before the topsoil is	
		removed in a certain phase someone	
		must walk through the site to ensure that	
		there are no animals that could be	
		harmed by the excavator. Reptiles that	
		occur in the proposed mine area should	
		be chased away and tortoises should be	
		appropriately captured and relocated to	
		abutting areas.	
		 Some birds species might build a nest of 	
		grass and twigs on the ground or	
		construct a nest between grass turfs.	
		Some of these nests may contain chicks	
		or eggs therefore care must be taken to	
		carefully relocate the nest to areas	
		outside the mine area before mining	
		commence or if possible to relocate	
		chicks or eggs to bird sanctuaries.	

MANAGEMENT OBJECTIVES	ROLE	MANAGEMENT ACTION	MANAGEMENT OUTCOME
	ROLE	 Some animals take shelter and live in Burrows. Borrowing animals are able to detect prey items using seismic cues and therefore these animals would be able to use the vibrations of vehicles and excavators to realize their potential vulnerability and relocate to other areas away from danger by using the long burrow systems, however care must be taken not with these burrowing animals when the excavator is used and the proposed mine area. The Drakensberg Foothill moist grassland visitation at the area may provide shelter for small animals or nesting opportunities for some species 	MANAGEMENT OUTCOME
		 and therefore care must be taken to not have any impact on animals that has taken refuge in the vegetation. It is crucial that no animal species that enters the mining area will be harmed in any way. Animals that may be injured for mining activities should be relocated carefully to a secure area outside the 	

MANAGEMENT OBJECTIVES	ROLE	MANAGEMENT ACTION	MANAGEMENT OUTCOME
		mine area. This must be discussed with	
		employees on site	
		 Animals entering or residing in the mine 	
		era should not be disturbed. No capturing	
		hunting or poaching of animals will be	
		allowed inside or outside the mine area.	
		Employees caught interfering with	
		animals must be removed from the mine	
		site by the owner or manager	
		immediately. This aspect to be included	
		in the environmental awareness	
		program.	
		\circ No trespassing on the landowners	
		property may occur and employee	
		access must be restricted to the	
		approved mine areas.	
		 No person may carry out a restricted 	
		activity in terms of the list of Threatened	
		or Protected species (TOPS) regulations	
		i.e. killing, catching, hunting by any	
		method or device including searching,	
		injuring with intent to hunt, catch or kill	
		any such specimen involving a TOPS	
		specimen without a TOPS permit. The	
		applicant will take full responsibility for	
·		1	100

MANAGEMENT OBJECTIVES	ROLE	MANAGEMENT ACTION	MANAGEMENT OUTCOME
		any animals that is provided to be killed	
		by a member of quarry's staff. The	
		applicant will implement environmental	
		awareness program and ensure all	
		employees are coherent and the above	
		regard who stop	
		\circ An expert who holds a competency	
		certificate to handle dangers and	
		venomous reptiles should be contracted	
		to remove any animals that may cause	
		harm to employees at the mine site.	
		 Communication channels must be set up 	
		between the abattoir and the explosive	
		personnel with regards to when blasting	
		will take place so that no food is placed	
		out at the restaurant to attract the	
		vultures on that day.	
		\circ Veld Fires should be prevented by not	
		allowing open fires or smoking near the	
		mine area. If need be fires should be kept	
		in an enclosed area on a hard surface.	
		Fires are critical in grassland vegetation	
		especially in winter and could be	
		detrimental for wild and indigenous	
		fauna. Therefore, a fire break should be	
			101

MANAGEMENT OBJECTIVES	ROLE	MANAGEMENT ACTION	MANAGEMENT OUTCOME
		created around the quarry area and Fire	
		Fighting protocol should be compiled. A	
		fire extinguisher should be kept at the	
		quarry at all times.	
		\circ The quarry area should be fenced due to	
		the dangers of the high production	
		phases to ensure that it does not hold	
		any threat to animals including cattle and	
		other livestock.	
		 Proper housekeeping with emphasis on 	
		waste management should be applied.	
		Plastic and wire could be lethal to cattle	
		and other animals and should therefore	
		be controlled. Household waste disposal	
		will be through depositing waste in	
		strategically positioned containers fitter	
		with scavenger proof lids.	
		 Quarry staff will not poison scavengers or 	
		varmints.	
		\circ Electrical wires should be isolated to	
		prevent any animals from being shocked.	
		\circ Fuel transport to drainage lines and the	
		river will be prevented so as to not have	
		an effect on aquatic species. Therefore,	
		fuel control protocols will be in place.	
L			405

MANAGEMENT OBJECTIVES	ROLE	MANAGEMENT ACTION	MANAGEMENT OUTCOME
CULTURAL AND HERITAGE ENVIRONMENT Archaeological, heritage and palaeontological aspects.	compliance with the guidelines as stipulated in the EMPR. Compliance to be monitored by	5 1 1	Impact to cultural/heritage resources is avoided or at least minimised.

MANAGEMENT OBJECTIVES	ROLE	MANAGEMENT ACTION	MANAGEMENT OUTCOME
		 The senior on-site Manager must inform the ECO of the chance find and its immediate impact on operations. The ECO must then contact a professional archaeologist for an assessment of the finds who must notify the ECPHRA. 	
LAND USE Loss of agricultural land for duration of mining.	Site Manager to ensure compliance with the guidelines as stipulated in the EMPR. Compliance to be monitored by the Environmental Control Officer.	 If needed, sign mined-out/rehabilitated areas back to agricultural use once the cover crop stabilised. 	 Mining has the least possible impact on the operation of the property.
EXISTING INFRASTRUCTURE Management of the access road.	Site Manager to ensure compliance with the guidelines as stipulated in the EMPR. Compliance to be monitored by the Environmental Control Officer.	 erosion. Restrict vehicular movement to the existing access road to prevent crisscrossing of tracks through undisturbed and inactive areas. 	• The access road remains accessible to the landowner and lawful occupiers during the operational phase, and upon closure, the road is returned in a better, or at least the same state as received by the permit holder.
GENERAL Waste management	Site Manager to ensure compliance with the guidelines as stipulated in the EMPR.	 Ensure regular vehicle maintenance, repairs and services only take place at the workshop and service area. Ensure drip trays are present if emergency repairs are needed on equipment not able to move to 	 Wastes are appropriately handled and safely disposed of at recognised waste facilities.

MANAGEMENT OBJECTIVES	ROLE	MANAGEMENT ACTION	MANAGEMENT OUTCOME
	Compliance to be monitored by the Environmental Control Officer.	 the workshop. Dispose all waste products in a closed container/bin to be removed from the emergency service area (same day) to the workshop to ensure proper disposal. Treat this as hazardous waste and dispose of it at a registered hazardous waste handling facility, alternatively arrange collection by a registered hazardous waste handling contractor. File safe disposal certificates for auditing purposes. If a diesel bowser is used on site, always equip it with a drip tray. Use drip trays during each and every refuelling event. The nozzle of the bowser needs to rest in a sleeve to prevent dripping after refuelling. Ensure drip trays are cleaned after each use. Do not allow dirty drip trays to be used on site. Dispose of dirty rags used to clean the drip trays as hazardous waste into a designated bin at the workshop, where it is incorporated into the hazardous waste removal system. Collect any effluents containing oil, grease or other industrial substances in a suitable receptacle and remove it from the site, either for resale or for appropriate disposal at a recognized facility. File proof. Obtain an oil spill kit and train the employees in the emergency procedures to follow when a spill occurs as well as the application of the spill kit. Clean spills immediately, within two hours of occurrence, to the satisfaction of the Regional Manager (DMRE) by removing the spillage together with the polluted soil and containing it in a designated hazardous waste bin until it is disposed of at a recognised facility. File proof. 	

MANAGEMENT OBJECTIVES	ROLE	MANAGEMENT ACTION	MANAGEMENT OUTCOME
		 Ensure suitable covered receptacles are always available and conveniently placed for the disposal of general waste. Store non-biodegradable refuse such as glass bottles, plastic bags, metal scrap, etc., in a container with a closable lid at a collecting point to be collected at least once a month and disposed of at a recognized landfill site. Take specific precautions to prevent refuse from being dumped on or in the vicinity of the mine area. File proof of disposal. Handle biodegradable refuse as indicated above. Encourage re-use or recycling of waste products. Do not bury or burn waste on the site. Provide ablution facilities in the form of a chemical toilet/s. Anchor the chemical toilet (to prevent blowing/falling over) and arrange that it is serviced at least once a week for the duration of the mining activities by a registered liquid waste handling contractor. File the safe disposal certificates. Ensure that the use of any temporary, chemical toilet facilities do not cause any pollution to water sources or pose a health hazard. In addition, ensure that no form of secondary pollution arise from the disposal of refuse or sewage from the temporary, chemical toilets. Address any pollution problems arising from the above immediately. Do not discharge water containing waste into the natural environment. Implement measures to contain the wastewater and safely dispose thereof. Report any significant spillage of chemicals, fuels etc. during the lifespan of the mining activities to the 	

MANAGEMENT OBJECTIVES	ROLE	MANAGEMENT ACTION	MANAGEMENT OUTCOME
		 Department of Water and Sanitation and other relevant authorities. Implement the use of waste registers to keep record of the waste generated and removed from the mining area. 	
GENERAL Storage/handling of hazardous substances/chemicals.	Site Manager to ensure compliance with the guidelines as stipulated in the EMPR. Compliance to be monitored by the Environmental Control Officer.	 prevent offsite migration of any spilled product. Ensure that the floor of the storage area is impermeable to prevent seepage of spilled products into the ground or ground water. 	The chemical/hazardous substances used on site are stored according to specifications without contaminating the receiving environment.

MANAGEMENT OBJECTIVES	ROLE	MANAGEMENT ACTION	MANAGEMENT OUTCOME
		 itself for malfunctions or leakages. Inspect the bund area at least weekly and remove any accumulated rainwater and hand it as contaminated water. Check all valves and outlets to ensure that its intact and closed securely. Ensure that the bund base slope towards an oil sump of sufficient size. Do not allow contaminated water to mix with clean water, and contain it until it is collected by a registered hazardous waste handling contractor or disposed of at a registered hazardous waste handling facility. Use drip trays under all stationary equipment or vehicles. Place used drip trays within a bunded area and do not store on the bare soil. Discard the wastewater originating from the cleaning of drip trays into the oil sump. 	
GENERAL Management of health and safety risks	Site Manager to ensure compliance with the guidelines as stipulated in the EMPR. Compliance to be monitored by the Environmental Control Officer.	as required by law.Locate sanitary facilities within 100 m from any point of work.	Employees work in a healthy and safe environment.

MANAGEMENT OBJECTIVES	ROLE	MANAGEMENT ACTION	MANAGEMENT OUTCOME
		 Give audible warning of a pending blast at least 3 minutes in advance of the blast. Limit fly rock and collect and remove flyrock and rock spill that falls beyond the working area. 	

n) Aspects for inclusion as conditions of Authorisation.

Any aspects which must be made conditions of the Environmental Authorisation

The management objectives listed in this report under Part A(1)(m) Proposed impact management objectives and the impact management outcomes for inclusion in the EMPR above should be considered for inclusion in the environmental authorisation.

o) Description of any assumptions, uncertainties and gaps in knowledge. (Which relate to the assessment and mitigation measures proposed)

The assumptions made in this document which relate to the assessment and mitigation measures proposed, stem from site specific information gathered from site inspections, desktop studies as well as the specialist study. No uncertainty regarding the proposed project or the receiving environment could be identified.

P) Reasoned opinion as to whether the proposed activity should or should not be authorised

i) Reasons why the activity should be authorised or not.

Should the mitigation measures and monitoring programmes proposed in this document be implemented on site, no fatal flaws could be identified that were deemed as severe as to prevent the activity continuing.

ii) Conditions that must be included in the authorisation

The management objectives listed in this report under Part A(1)(m) Proposed impact management objectives and the impact management outcomes for inclusion in the EMPR should be considered for inclusion in the environmental authorisation.

q) Period for which the Environmental Authorisation is required.

The Applicant requests the Environmental Authorisation to be valid for a five-year period to correspond with the validity of the mining permit.

r) Undertaking

Confirm that the undertaking required to meet the requirements of this section is provided at the end of the EMPr and is applicable to both the Basic assessment report and the Environmental Management Programme report.

The undertaking required to meet the requirements of this section is provided at the end of the EMPR and is applicable to both the Basic Assessment Report and the Environmental Management Programme report.

s) Financial Provision

State the amount that is required to both manage and rehabilitate the environment in respect of rehabilitation.

i) Explain how the aforesaid amount was derived

The annual amount required to manage and rehabilitate the environment was estimated to be R 508 500. Please see the explanation as to how this amount was derived at attached as Appendix H – Financial and Technical Competence Report.

ii) Confirm that this amount can be provided from operating expenditure.

(Confirm that the amount is anticipated to be an operating cost and is provided for as such in the Mining Work Programme, Financial and Technical Competence Report or Prospecting Work Programme as the case may be).

Ecowa Quarry (Pty) Ltd will be responsible for the financial and technical aspects of the proposed mining project. The operating expenditure is provided for as such in the Financial and Technical Competence Report attached as Appendix H to this report.

t) Specific Information required by the competent Authority

i) Compliance with the provisions of sections 24(4)(a) and (b) read with section 24 (3)(a) and (7) of the National Environmental Management Act (Act 107 of 1998). The EIA report must include the: -

(1) Impact on the socio-economic conditions of any directly affected person.

(Provide the results of investigation, assessment, and evaluation of the impact of the mining, bulk sampling or alluvial diamond prospecting on any directly affected person including the landowner, lawful occupier, or, where applicable, potential beneficiaries of any land restitution claim, attach the investigation report as an Appendix)

The following potential impacts were identified that may impact on socio-economic conditions of directly affected persons:

• Visual intrusion associated with the proposed mining activities:

The viewshed analysis showed that the visual impact of the proposed aggregate mining operation will be of low significance. Upon closure, the quarry will be sculpted into gentle undulations, creating a minor landscape feature with a series of slopes and benches. Although the proposed mining area will be visible within a ±10 km radius, the visual impact will decrease as the distance between the development and the observer increases. The small scale of the proposed operation, combined with mining within an existing excavation area, contributes to its low visual significance. If the Applicant successfully rehabilitates the mining area upon closure, no additional residual visual impact is expected. Given the impracticality of importing large volumes of fill material to restore the quarry to its original topography, the rehabilitation

plan focuses on rendering the quarry safe and minimising its visual impact. The site must be rehabilitated to reduce the visual impact on the aesthetic value of the area to the minimum, ensuring that it blends seamlessly with the surrounding landscape.

• Dust nuisance caused as a result of the proposed mining activities:

The proposed activity will contribute the emissions mechanical mining equipment to the receiving environment for the duration of the operational phase. Should the permit holder implement the mitigation measures proposed in this document and the EMPR the impact on the air quality of the surrounding environment is deemed to be of low significance and compatible with the current land use.

• Noise nuisance as a result of mining activities:

The potential impact on the noise ambiance of the receiving environment is expected to be of low significance and representative of the traffic of the surrounding area. The distance of the proposed mining area from residential infrastructure further lessens the potential noise impact.

• Employment opportunities and socio-economic impact:

The operation will contribute to the local economy in the area, both directly and through the multiplier effect that its continued presence will create.

Equipment and supplies will be purchased locally, and wages are spent at local businesses, generating both jobs and income in the area. Although the employees are not resident on the site, they will be from the surrounding community.

• Compliance Management:

Should the MP application be approved, compliance with the mitigation measures and conditions approved as part of the EMPR and the Environmental Authorisation (EA) will be compulsory to the Permit Holder as both the EMPR and EA are legally binding documents. In terms of Section 34 of the NEMA EIA Regulations, 2014 (as amended 2017) the holder of an EA must: "(a) ensure that the compliance with the conditions of the environmental authorisation and the EMPR, and where applicable the closure plan, I audited; and (b) submit an environmental audit report to the relevant competent authority". The regulations further stipulate that the environmental audit report (EAR) must be prepared by an independent person with the relevant environmental auditing expertise; provide verifiable findings on the level of performance against and compliance with the provisions of the requisite EA, EMP and Closure Plan, and the ability

of the measures contained in the EMPR and Closure Plan to sufficiently provide for the avoidance, management and mitigation of environmental impacts associated with the undertaking. Within 7 days of the date of submission of an EAR to the competent authority (DMRE) the holder of the EA must notify all potential and registered I&AP's of the submission of that report, and make such report immediately available to anyone on request, and on a publicly accessible website.

(2) Impact on any national estate referred to in section 3(2) of the National Heritage Resources Act.

(Provide the results of investigation, assessment, and evaluation of the impact of the mining, bulk sampling or alluvial diamond prospecting on any national estate referred to in section 3(2) of the National Heritage Resources Act, 1999 (Act No 25 of 1999) with the exception of the national estate contemplated in section 3(2)(i)(vi) and (vii) of the Act, attach the investigation report as Appendix 2.19.2 and confirm that the applicable mitigation is reflected in 2.5.3; 2.11.6 and 2.12 herein).

As per the geological study done on the adjacent mining permit by Stellenryck Environmental Solutions, a definite dolerite deposit is present in the area, although the exact depth thereof is unknown. From all the geological, topographical and environmental data available, the likelihood that the dolerite intrusion present is in the form of sill or a saucer shaped sheet, is high. This is supported by the topographical factors, dip of the dolerite, lateral extent (present, although limited) of the intrusion and by the 3126 Queenstown Geological Survey Sheet. Two distinctive sets of joints were observed in the study area, striking northwest-southeast and northeast-southwest respectively, with constant dihedral angles of approximately 90°, resulting in an orthogonal joint system.

u) Other matters required in terms of section 24(4)(a) and (b) of the Act.

(the EAP managing the application must provide the competent authority with detailed, written proof of an investigation as required by section 24(4)(b)(i) of the Act and motivation if no reasonable or feasible alternatives, as contemplated in sub-regulation 22(2)(h), exist. The EAP must attach such motivation as Appendix 4)

Site Alternative 1 (S1) (Preferred Alternative and only site alternative): The Applicant, applied for a 5 ha mining permit to mine stone aggregate/ gravel on the remaining extent of Portion 19 of farm Ecowa 102, Chris Hani District Municipality of the Eastern Cape Province The proposed mining area is over an undisturbed and inactive area of the farm.

The proposed area was deemed as the preferred area due to the location of the mineral reserve which is situated over an undisturbed and inactive area of the farm.

An alternative layout for the quarry, has been assessed in the pre application phase – Site Alternative 2 but not found viable as explained below.

Site Alternative 2 (S2) was assessed for the proposed mining but found not environmentally and practically suitable. Site alternative 1, was deemed the only viable site alternative as this is the only area that will be viable for the applicant due to the presence of the mineral reserve. Although the position of Site Alternative 2 will still allow the development of the quarry on the property, it is believed that the impact associated with this site alternative is of higher significance without the need or motivation justifying it.

The no-go alternative entails no change to the status quo and is therefore a real alternative that needs to be considered. The aggregate to be mined will be sold to the building, road rehabilitation/maintenance and associated construction industry, if however, the no-go alternative is implemented the Applicant could not utilise the mineral resource on this property and the construction industry of Elliot will not benefit from diversification of gravel sources which will escalating product costs.

PART B

ENVIRONMENTAL MANAGEMENT PROGRAMME REPORT

1. DRAFT ENVIRONMENTAL MANAGEMENT PROGRAMME.

a) Details of the EAP,

(Confirm that the requirements for the provision of the details and expertise of the EAP are already included in Part A, section 1(a) herein as required).

The details and expertise of Zoë Norval and Sonette Smit of Greenmined Environmental that acts as EAPs on this project has been included in Part A Section 1(a) as well as Appendix K as required.

b) Description of the Aspects of the Activity

(Confirm that the requirements to describe the aspects of the activity that are covered by the draft environmental management programme is already included in PART A, section (1)(h) herein as required).

The aspects of the activity that are covered by the draft environmental management programme has been described and included in Part A, section (1)(h).

c) Composite Map

(Provide a map (Attached as an Appendix) at an appropriate scale which superimposes the proposed activity, its associated structures, and infrastructure on the environmental sensitivities of the preferred site, indicating any areas that any areas that should be avoided, including buffers)

As mentioned under Part A, section (1)(I)(ii) this map has been compiled and is attached as Appendix C to this document.

d) Description of impact management objectives including management statements

i) Determination of closure objectives.

(Ensure that the closure objectives are informed by the type of environment described in 2.4 herein)

The primary objective, at the end of the mine's life, is to obtain a closure certificate at minimum cost and in as short a time period as possible whilst still complying with the requirements of the Minerals and Petroleum Resources Development Act (Act No. 28 of 2002) [MPRDA]. To realise this, the following main objectives must be achieved:

- Remove all temporary infrastructure and waste from the mine as per the requirements of this EMPR and of the Provincial Department of Minerals and Resources.
- Shape and contour disturbed areas in compliance with the EMPR.

- Ensure that permanent changes in topography (due to mining) are sustainable and do not cause erosion or the uncontrolled damming of surface water.
- Securing all excavations.
- Use the topsoil effectively to promote the re-establishment of vegetation.
- Ensure that all rehabilitated areas are stable and self-sustaining in terms of vegetation cover.
- Eradicate all weeds/invader plant species by intensive management of the mining area.

The site-specific closure objectives are discussed in the attached Closure Plan (Appendix L), however, a summary of the closure objectives for the proposed mine were included below.

The reinstatement of the processing area will be required during the decommissioning phase by removing the stored materials, site infrastructure/equipment, and altered footprints. The rehabilitation option is to transform the quarry into a modest landscape feature because it is impracticable to import significant volumes of fill to return the quarry area to its original topography. To accomplish this, a succession of erratic benches will be built along the quarry sides, with the top edges of each bench being blasted away to create scree slopes below, therefore lowering the overall face angle. If vegetation does not organically form in the area within six months of the replacement of the topsoil, the benches will be top-dressed with topsoil and planted with a suitable grass mix.

The decommissioning activities will therefore consist of the following:

- Sloping and landscaping the quarry pit;
- Removing all stockpiled material;
- Removing all mining machinery and equipment from site;
- Landscaping all disturbed areas and replacing the topsoil;
- Vegetating the reinstated area; and
- Controlling/monitoring the invasive plant species.

The future land use of the proposed area will revert back to its previous state. The current state of the area is undisturbed and inactive area. Upon replacement of the topsoil, the area around the excavation will once again return to the previous state, and the planting of the cover crop (to protect the topsoil) will tie in with the rehabilitation.

The applicant will comply with the minimum closure objectives as prescribed by the DMRE and detailed below:

<u>Rehabilitation of the excavated area:</u>

The excavated area must serve as a final depositing area for the placement of overburden. Rocks and coarse material removed from the excavation must be dumped into the excavation.

No waste may be permitted to be deposited in the excavations.

Once overburden, rocks and coarse natural materials has been added to the excavation and it was profiled with acceptable contours and erosion control measures, the topsoil previously stored must be returned to its original depth over the area.

The area must be fertilized if necessary to allow vegetation to establish rapidly. The site shall be seeded with a local or adapted indigenous seed mix in order to propagate the locally or regionally occurring flora, should natural vegetation not reestablish within 6 months from closure of the site.

If a reasonable assessment indicates that the re-establishment of vegetation is unacceptably slow, the Regional Manager may require that the soil be analysed and any deleterious effects on the soil arising from the mining operation be corrected and the area be seeded with a vegetation seed mix to his or her specification.

• Rehabilitation of plant, office and service areas:

Coarse natural material used for the construction of ramps must be removed and dumped into the excavations.

Stockpiles must be removed during the decommissioning phase, the area ripped and the topsoil returned to its original depth to provide a growth medium.

On completion of operations, all structures or objects shall be dealt with in accordance with section 44 of the Mineral and Petroleum Resources Development Act, 2002 (Act 28 of 2002):

 Where sites have been rendered devoid of vegetation/grass or where soils have been compacted owing to traffic, the surface shall be scarified or ripped.

- Areas containing French drains shall be compacted and covered with a final layer of topsoil to a height of 10 cm above the surrounding ground surface.
- The site shall be seeded with a vegetation seed mix adapted to reflect the local indigenous flora.

Photographs of the plant, office and service areas, before and during the mining operation and after rehabilitation, shall be taken at selected fixed points and kept on record for the information of the DMRE Regional Manager.

On completion of mining operations, the surface of these areas, if compacted due to hauling and dumping operations, shall be scarified to a depth of at least 200mm and graded to an even surface condition. Where applicable/possible topsoil needs to be returned to its original depth over the area.

The area shall then be fertilized if necessary to allow vegetation to establish rapidly. The site shall be seeded with a local, adapted indigenous seed mix.

If a reasonable assessment indicates that the re-establishment of vegetation is unacceptably slow, the DMRE Regional Manager may require that the soil be analysed and any deleterious effects on the soil arising from the mining operation be corrected and the area be seeded with a seed mix to his or her specification.

• Final rehabilitation:

Rehabilitation of the surface area shall entail landscaping, levelling, top dressing, land preparation, seeding (if required) and maintenance, and invasive plant species clearing.

All mining equipment, and other items used during the mining period must be removed from the site (section 44 of the MPRDA).

Waste material of any description, including receptacles, scrap, rubble and tyres, must be removed entirely from the mining area and disposed of at a recognized landfill facility. It will not be permitted to be buried or burned on the site.

The management of invasive plant species must be done in a sporadic manner during the life of the mining activities. Species regarded as Category 1a and 1b invasive species in terms of NEM:BA (National Environmental Management: Biodiversity Act 10 of 2004 and regulations applicable thereto) will be eradicated from the site.

Final rehabilitation shall be completed within a period specified by the Regional Manager.

Once the mining area was rehabilitated the permit holder is required to submit a closure application to the Department of Mineral Resources and Energy in accordance with section 43(4) of the MPRDA, 2002 that states: "An application for a closure certificate must be made to the Regional Manager in whose region the land in question is situated within 180 days of the occurrence of the lapsing, abandonment, cancellation, cessation, relinquishment or completion contemplated in subsection (3) and must be accompanied by the prescribed environmental risk report". The Closure Application will be submitted in terms of Regulation 62 of the MPRDA, 2002, and Government Notice 940 of NEMA, 1998 (as amended).

ii) Volume and rate of water use required for the operation

As no washing is proposed for this project, the applicant will exclusively use water for dust suppression purposes on the access road when needed. Approximately 30 000 litre water/day will be needed during the dry months. The water will be bought and transported to the mining area in a water truck that will moisten the problem area.

iii) Has a water use licence has been applied for?

iv) As mentioned earlier, the proposed mining area falls within the upper reaches of the Mbashe Sub Water Management Area that is situated in the Mzimvubu to Kieskamma Water Management Area which is managed by the Department of Water and Sanitation (DWS). The proposed mining area does not fall within 500 m from a wetland and does not necessitate a Water Use License Application.

v) Impacts to be mitigated in their respective phases

Table 30: Impact to be mitigated in their respective phases

ACTIVITIES	PHASE	SIZE AND SCALE OF	MITIGATION MEASURES	COMPLIANCE WITH STANDARDS	TIME PERIOD FOR IMPLEMENTATION
(as listed in 2.11.1)	of operation in which activity will take place. State; Planning and design, Pre- Construction, Operational, Rehabilitation, Closure, Post closure	SCALE OF DISTURBANCE (volumes, tonnages and hectares or m ²)	(describe how each of the recommendations herein will remedy the cause of pollution or degradation and migration of pollutants)	(A description of how each of the recommendations herein will comply with any prescribed environmental management standards or practices that have been identified by Competent Authorities)	Describe the time period when the measures in the environmental management programme must be implemented. Measures must be implemented when required. With regard to Rehabilitation specifically this must take place at the earliest opportunity. With regard to Rehabilitation, therefore state either – Upon cessation of the individual activity or Upon the cessation of mining, bulk sampling or alluvial diamond prospecting as the case may be.
Demarcation of site with visible beacons.	Site Establishment phase	4.9 ha	Demarcation of the site will ensure that all employees are aware of the boundaries of the mining area, and that work stay within the approved area.	 Mining of aggregate is only allowed within the boundaries of the approved area. MPRDA, 2008 NEMA, 1998 	Beacons need to be in place throughout the life of the activity.
Site establishment and infrastructure development.	Site Establishment & Operational Phase	4.9 ha	Loss of agricultural land for duration of mining: Due to the area being adjacent to an existing quarry, the agricultural potential of the area is considered to be low.	Use of agricultural land must be managed in accordance with the: • CARA, 1983 Closure Plan (Appendix L)	Throughout the site establishment-, and operational phases.

	ACTIVITIES	PHASE	SIZE AND SCALE OF DISTURBANCE	MITIGATION MEASURES	COMPLIANCE WITH STANDARDS	TIME PERIOD FOR IMPLEMENTATION
•	Site establishment and stockpiling of topsoil and overburden	Site Establishment & Operational Phase	4.9 ha	 Visual Mitigation The site must have a neat appearance and be kept in good condition at all times. Mining must be contained to the boundaries of the permitted area. Mining equipment must be stored neatly in dedicated areas when not in use. The permit holder must limit vegetation removal (if applicable) and stripping of topsoil may only be done immediately prior to the use of a specific area. The excavation must be contained in within the approved footprint of the permitted area. Upon closure the mining area must be rehabilitated and levelled to remove the visual impact on the aesthetic value of the area. 	 Management of the mining area must be in accordance with the: MPRDA, 2008 NEMA, 1998 	Throughout the site establishment-, and operational phase.
•	Site establishment and infrastructure development. Cumulative Impacts	Site Establishment phase	4.9 ha	 Management of vegetation removal: The mining boundaries must be clearly demarcated, and all operations must be contained to the approved mining area. The area outside the mining boundaries must be declared a no-go area, and all staff must be educated accordingly. A pre-construction environmental induction must be provided for all staff to ensure compliance with basic environmental principles. This includes awareness of no littering, appropriate handling of pollution and chemical spills, avoiding fire hazards, minimising wildlife interactions, and remaining within demarcated construction areas. Bush-clearance may only commence once the recommendations of the specialist (precommencement walkthrough) have been implemented. 	Natural vegetated areas must be managed in accordance with the: • NEM:BA 2004 • Eastern Cape Biodiversity Plan	Throughout the site establishment phase.

ACTIVITIES	PHASE	SIZE AND SCALE OF DISTURBANCE	MITIGATION MEASURES	COMPLIANCE WITH STANDARDS	TIME PERIOD FOR IMPLEMENTATION
			 Cleared vegetation to be retained at any time may not be burned, but can be mulched and stockpiled. Ideally the heaps can be covered with stockpiled topsoil and the material be retained for future site rehabilitation purposes. Clearing of vegetation should be minimized and avoided where possible. Areas of indigenous vegetation, even secondary communities outside of the direct project footprint, should under no circumstances be fragmented or disturbed further. The on-site ECO must provide supervision and oversight of vegetation clearing activities and other activities which may cause damage to the environment, especially during the site establishment phase, when the majority of vegetation clearing is taking place. All vehicles must remain on demarcated roads and no unnecessary driving in the veld outside these areas may be allowed. No plant species, whether native or exotic, should be brought into, ore removed from, the project area, to prevent the spread of exotic or invasive species or the illegal collection of plants. No plants may be translocated or otherwise uprooted or disturbed for rehabilitation or other purposes without express permission from the ECO and without the relevant permits. No fires must be allowed on-site. The following mitigation measures were provided by the Botanical Report done by Stellenryck Environmental Solutions (Appendix M2): The mining area will be reclaimed to a grass cover used for grazing. The nature 		

ACTIVITIES	PHASE	SIZE AND SCALE OF DISTURBANCE	MITIGATION MEASURES	COMPLIANCE WITH STANDARDS	TIME PERIOD FOR IMPLEMENTATION
			of the soil on site and the post mining		
			land use would require a seed mixture		
			that includes palatable and less		
			palatable species to facilitate in		
			protection against wind and soil erosion.		
			Disturbed areas can be re-vegetated		
			with a grass cover by seeding with an		
			appropriate mixture of:		
			 Eragrostis curvula 		
			 Eragrostis chloromelas 		
			 Cynodon dactylon 		
			 Sporobolus africanus 		
			 Digitaria trichalaenoides 		
			 Panicum maximum 		
			 Chloris Gayana – Soil stabilizer 		
			 Themeda triandra – Fire 		
			resistant		
			■ Hyparrhenia hirta – Less		
			palatable and drought resistant		
			and protects and stabilise soil.		
			 Heteropogon contortus – Less 		
			palatable and hardy grass that		
			can grow in poor soil		
			 Trachypogon spicatus – 		
			Protection against soil erosion		
			 None of these grasses poses any threat 		
			to proliferation. Seeding would take		

ACTIVITIES	PHASE	SIZE AND SCALE OF DISTURBANCE	MITIGATION MEASURES	COMPLIANCE WITH STANDARDS	TIME PERIOD FOR IMPLEMENTATION
			place when the phases are rehabilitated		
			or in the spring from August to October		
			and in autumn from March to middle		
			April at an application rate of 7kg/ha		
			each of the species mentioned. If the		
			seeding application was unsuccessful		
			the area should be treated with		
			additional seed applications during the		
			rain season.		
			 It is recommended that some tree 		
			species be planted on the benches in the		
			excavation during the rehabilitation		
			process. Individual tree species can be		
			planted with distances no less than 5-		
			10m apart.		
			 The following species are found in the 		
			indigenous forests in the Transkei and		
			will provide unique ecosystem functions:		
			 Euphorbia grandidens 		
			 Buxus macowanni 		
			 Capparis tomentosa 		
			 Coddia rudis 		
			 Ptaeroxylon obliquum 		
			 Nuxia floribunda 		
			 All of the above species can be obtained 		
			with some effort. For every tree a hole		
			(0,5 x 0,5 x 0,5m) must be prepared by		

ACTIVITIES	PHASE	SIZE AND SCALE OF DISTURBANCE	MITIGATION MEASURES	COMPLIANCE WITH STANDARDS	TIME PERIOD FOR IMPLEMENTATION
			digging out some of the soil and filling it		
			with a 75:25 mixture of good topsoil and		
			compost and very light application 2:3:2.		
			Before the plant is introduced the soil		
			mixture must be watered well. Once		
			planted, and the remainder of the soil		
			introduced, the trees must be watered		
			again and be repeated at least evert		
			week for 2 months. Specimens of at		
			least 1m high should be used to expedite		
			the mitigation of visual impact.		
			 All topsoil that is available should be 		
			collected and properly stockpile to be		
			used for the vegetation/ rehabilitation of		
			the mining area after completion. The		
			topsoil will include seeds of the ground		
			cover and herbaceous species normally		
			found in the area. Due to the presence		
			of the invasive species and alien species		
			the top soil would also contain some of		
			these seeds and it is thus very important		
			to routinely check the area during and		
			after the rehabilitation of the mine for		
			these species and to immediately		
			remove any new plants that should		
			establish. To counteract the rapid		
			erosion that occurs in this region		

ACTIVITIES	PHASE	SIZE AND SCALE OF DISTURBANCE	MITIGATION MEASURES	COMPLIANCE WITH STANDARDS	TIME PERIOD FOR IMPLEMENTATION
			vegetation cover should be established		
			as soon as possible.		
 Site establishment. Sloping and landscaping upon closure of the mining area. 	Site Establishment- and Decommissioning phase	±4.9 ha	 Topsoil Management: The upper 300 mm of the soil must be stripped and stockpiled. Topsoil is a valuable and essential resource for rehabilitation and it must therefore be managed carefully to conserve and maintain it throughout the stockpiling and rehabilitation processes. Topsoil stripping, stockpiling and re-spreading must be done in a systematic way. The mining plan must be such that topsoil is stockpiled for the minimum possible time. The topsoil must be placed on a levelled area, within the mining footprint. No topsoil may be stockpiled in undisturbed and inactive areas. Topsoil stockpiles must be protected against losses by water and wind erosion. Stockpiles must be positioned so as not to be vulnerable to erosion by wind and water. The establishment of plants (weeds or a cover crop) on the stockpiles will help to prevent erosion. Topsoil heaps may not exceed 1.5 m to preserve micro-organisms within the topsoil, which can be lost due to compaction and lack of oxygen. The temporary topsoil stockpiles must be diverted around the mining area to prevent erosion. The stockpiled topsoil must be evenly spread, to a depth of 300 mm, over the rehabilitated area upon closure of the site. The permit holder must strive to re-instate topsoil to its previous natural state and at a time of year 	Topsoil must be managed in accordance with the: • CARA, 1983 • NEM:BA, 2004 • MPRDA, 2008	Throughout the site establishment-, operational, and decommissioning phase.

ACTIVITIES	PHASE	SIZE AND SCALE OF DISTURBANCE	MITIGATION MEASURES	COMPLIANCE WITH STANDARDS	TIME PERIOD FOR IMPLEMENTATION
			 when vegetation cover can be established as quickly as possible afterwards, so that erosion of returned topsoil by both rain and wind, before vegetation is established, is minimized. The best time of year is at the end of the rainy season, when there is moisture in the soil for vegetation establishment and the risk of heavy rainfall events is minimal. The rehabilitated area must be monitored for erosion, and appropriately stabilized if any erosion occurs for at least 12 months after reinstatement. 		
 Site establishment. Screening, stockpile, and transporting material from site. Sloping and landscaping upon closure of the mining area. 	Site Establishment-, Operational- and Decommissioning phase	±0.9 ha	 Management of Invader Plant Species: An invasive plant species management plan (Appendix I) must be implemented at the site to ensure the management and control of all species regarded as Category 1a and 1b invasive species in terms of NEM:BA (National Environmental Management: Biodiversity Act 10 of 2004 and regulations applicable thereto). Weed/alien clearing must be done on an ongoing basis throughout the life of the mining activities. All stockpiles (topsoil) must be kept free of invasive plant species. Management must take responsibility to control declared invader or exotic species on the rehabilitated areas. The following control methods can be used: The plants can be uprooted, felled or cut off and can be destroyed completely. The plants can be treated chemically by a registered pest control officer (PCO) through the use of an herbicide recommended for use by the PCO in accordance with the directions for the use of such an herbicide. 	Invader plants must be managed in accordance with the: • CARA, 1983 • NEM:BA 2004 • Invasive Plant Species Management Plan (Appendix I)	Throughout the site establishment-, operational, and decommissioning phase.

ACTIVITIES	PHASE	SIZE AND SCALE OF DISTURBANCE	MITIGATION MEASURES	COMPLIANCE WITH STANDARDS	TIME PERIOD FOR IMPLEMENTATION
 Site establishment. Mining of aggregate 	Site Establishment- and Operational phase	4.9 ha	 Protection of fauna Site access should be controlled and no unauthorised persons should be allowed onto the site. Any fauna directly threatened by the associated activities should be removed to a safe location by a site manager. The collection/trapping, hunting, or poisoning of any animals at the site is strictly forbidden. Signs must be put up to enforce this. Personnel should not be allowed to wander off demarcated areas. Fires must not be allowed on site. All hazardous materials should be stored in the appropriate manner to prevent contamination of the site. Any accidental chemical, fuel, and oil spills that occur at the site should be cleaned up in the appropriate manner as related to the nature of the spill. All construction and maintenance motor vehicle operators should undergo an environmental induction that includes instruction on the need to comply with speed limits, to respect all forms of wildlife. All vehicles should adhere to a low speed limit (40 km/h) to avoid collisions with susceptible species. Construction vehicles must be limited to a minimal footprint on site (no movement outside of the earmarked footprint). All personnel must undergo environmental induction regarding fauna management and in particular awareness about not harming or collecting species such as snakes, tortoises and owls which are often persecuted out of superstition. 	Fauna must be managed in accordance with the: • NEM:BA 2004	Throughout the site establishment-, and operational phase.

ACTIVITIES	PHASE	SIZE AND SCALE OF DISTURBANCE	MITIGATION MEASURES	COMPLIANCE WITH STANDARDS	TIME PERIOD FOR IMPLEMENTATION
			 Workers must be instructed to report any animals that may be trapped in the working area. Ensure that cables and connections are insulated successfully to reduce electrocution risk. Use environmentally friendly chemical products. No litter, food or other foreign material may be thrown or left around the site. The following mitigation measures were provided by the Zoological Report done by Stellenryck Environmental Solutions (Appendix M2): Attention must be given to fools and slowmoving animals that might occur on the mining area. Before the topsoil is removed in a certain phase someone must walk through the site to ensure that there are no animals that could be harmed by the excavator. Reptiles that occur in the proposed mine area should be chased away and tortoises should be appropriately captured and relocated to abutting areas. Some birds species might build a nest of grass and twigs on the ground or construct a nest between grass turfs. Some of these nests may contain chicks or eggs therefore care must be taken to carefully relocate the nest to areas outside the mine area before mining commence or if possible to relocate chicks or eggs to bird sanctuaries. Some animals take shelter and live in Burrows. Borrowing animals would be able to use the vibrations of vehicles and excavators to realize their potential vulnerability and relocate to other areas away from danger by using the long burrow systems, however care 		
					102

must be taken not with these burrowing animals when the excavator is used and the proposed mine area. The Drakensberg Foothill moist grassland visitation at the area may provide shelter for small_animals_or_pesting_opportunities_for	ACTIVITIES	PHASE	SIZE AND SCALE OF DISTURBANCE	MITIGATION MEASURES	COMPLIANCE WITH STANDARDS	TIME PERIOD FOR IMPLEMENTATION
 a finite admitted of the second state of the second state				 animals when the excavator is used and the proposed mine area. The Drakensberg Foothill moist grassland visitation at the area may provide shelter for small animals or nesting opportunities for some species and therefore care must be taken to not have any impact on animals that has taken refuge in the vegetation. It is crucial that no animal species that enters the mining area will be harmed in any way. Animals that may be injured for mining activities should be relocated carefully to a secure area outside the mine area. This must be discussed with employees on site Animals entering or residing in the mine era should not be disturbed. No capturing hunting or poaching of animals will be allowed inside or outside the mine area. Employees caught interfering with animals must be removed from the mine site by the owner or manager immediately. This aspect to be included in the environmental awareness program. No trespassing on the landowners property may occur and employee access must be restricted to the approved mine areas. No person may carry out a restricted activity in terms of the list of Threatened or Protected species (TOPS) regulations i.e. killing, catching, hunting by any method or device including searching, injuring with intent to hunt, catch or kill any such specimen involving a TOPS specimen without a TOPS permit. The applicant will take full responsibility for any animals that is provided 		

ACTIVITIES	PHASE SIZE AND SCALE OF DISTURBANCE	MITIGATION MEASURES	COMPLIANCE WITH STANDARDS	TIME PERIOD FOR IMPLEMENTATION
		 applicant will implement environmental awareness program and ensure all employees are coherent and the above regard who stop An expert who holds a competency certificate to handle dangers and venomous reptiles should be contracted to remove any animals that may cause harm to employees at the mine site. Communication channels must be set up between the abattoir and the explosive personnel with regards to when blasting will take place so that no food is placed out at the restaurant to attract the vultures on that day. Veld Fires should be prevented by not allowing open fires or smoking near the mine area. If need be, fires should be kept in an enclosed area on a hard surface. Fires are critical in grassland vegetation especially in winter and could be detrimental for wild and indigenous fauna. Therefore, a fire break should be created around the quarry area and Fire Fighting protocol should be compiled. A fire extinguisher should be kept at the quarry at all times. The quarry area should be fenced due to the dangers of the high production phases to ensure that it does not hold any threat to animals including cattle and other livestock. Proper housekeeping with emphasis on waste management should be applied. Plastic and wire could be lethal to cattle and other animals and should therefore be controlled. Household waste disposal will be through depositing waste in strategically 		

ACTIVITIES	PHASE	SIZE AND SCALE OF DISTURBANCE	MITIGATION MEASURES	COMPLIANCE WITH STANDARDS	TIME PERIOD FOR IMPLEMENTATION
			 positioned containers fitter with scavenger proof lids. Quarry staff will not poison scavengers or varmints. Electrical wires should be isolated to prevent any animals from being shocked. Fuel transport to drainage lines and the river will be prevented so as to not have an effect on aquatic species. Therefore, fuel control protocols will be in place. 		
 Site establishment and infrastructure development. Excavation, loading and hauling to the processing plant. 	Site Establishment, & Operational Phase.	4.9 ha	 Archaeological, Heritage and Palaeontological Aspects: All mining must be confined to the development footprint area. If during the pre-construction phase, construction, operations or closure phases of this project, any person employed by the developer, one of its subsidiaries, contractors and subcontractors, or service provider, finds any artefact of cultural significance or heritage site, this person must cease work at the site of the find and report this find to their immediate supervisor, and through their supervisor to the senior on-site manager. It is the responsibility of the senior on-site Manager to make an initial assessment of the extent of the find and confirm the extent of the work stoppage in that area. The senior on-site Manager must inform the ECO of the chance find and its immediate impact on operations. The ECO must then contact a professional archaeologist for an assessment of the finds who must notify the EWC. 	Cultural/heritage aspects on site must be managed in accordance with the: NHRA, 1999	Throughout the site establishment-, and operational phases.

ACTIVITIES	PHASE	SIZE AND SCALE OF DISTURBANCE	MITIGATION MEASURES	COMPLIANCE WITH STANDARDS	TIME PERIOD FOR IMPLEMENTATION
			Work may only continue once the go-ahead was issued by SAHRA.		
 Stripping and stockpiling of topsoil and/or overburden. Drilling and blasting. Excavation, loading and hauling to the processing plant. Processing, stockpiling and transporting of material. 	Site Establishment-, Operational Phase	±0.9 ha	 Fugitive Dust Emission Mitigation: The liberation of dust into the surrounding environment must be effectively controlled by the use of, inter alia, straw, water spraying and/or environmentally friendly dust-allaying agents that contains no PCB's (e.g. DAS products). The site manager must ensure continuous assessment of all dust suppression equipment to confirm its effectiveness in addressing dust suppression. Speed on the haul roads must be limited to 20 km/h and 40 km/h on the access road to prevent the generation of excess dust. Areas devoid of vegetation, which could act as a dust source, must be minimized and vegetation removal may only be done immediately prior to mining. The crusher plant must have operational water sprayers to alleviate dust generation from the conveyor belts. Fines, blowing from the drop end of the crusher plant, can be minimized by attaching strips of used conveyor belts to the conveyor's end. Compacted dust must weekly be removed from the crusher plant to eliminate the dust source. Loads must be flattened to prevent spillage during transportation on public roads. 	Dust generation must be managed in accordance with the: • NEM:AQA. 2004 Regulation 6(1) • National Dust Control Regulations, GN No R827 • ASTM D1739 (SANS 1137:2012)	Throughout the site establishment-, operational, and decommissioning phase.

	ACTIVITIES	PHASE	SIZE AND SCALE OF DISTURBANCE	MITIGATION MEASURES	COMPLIANCE WITH STANDARDS	TIME PERIOD FOR IMPLEMENTATION
				 Weather conditions must be taken into consideration upon commencement of daily operations. Limiting operations during very windy periods would reduce airborne dust and resulting impacts. All dust generating activities shall comply with the National Dust Control Regulations, GN No R827 promulgated in terms of NEM:AQA (Act 39 of 2004) and ASTM D1739 (SANS 1137:2012). Best practice measures shall be implemented during the stripping of topsoil, excavation, and transporting of material from site to minimize potential dust impacts. 		
•	Site establishment. Mining of	Site Establishment-, Operational-, and Decommissioning Phase	4.9 ha	 Noise Handling: The permit holder must ensure that employees and staff conduct themselves in an acceptable manner while on site. 	 Noise generation must be managed in accordance with the: NEM:AQA. 2004 Regulation 6(1) 	Throughout the site establishment-, operational-, and decommissioning phase.
	aggregate			 No loud music may be permitted at the mining area. 	• NRTA, 1996	
•	Crushing, screening, stockpiling and transporting material from site. Sloping and landscaping			 All mining vehicles must be equipped with silencers and maintained in a road worthy condition in terms of the National Road Traffic Act, 1996 (Act No 93 of 1996). Best practice measures shall be implemented in order to minimize potential noise impacts. A qualified occupational hygienist must be contracted to quarterly monitor and report on the personal noise exposure of the employees working of the mino. The manifering must be done 		
	upon closure of the mining area.			working at the mine. The monitoring must be done in accordance with the SANS 10083:2004 (Edition 5) sampling method as well as NEM:AQA, 2004, SANS 10103:2008.		

	ACTIVITIES	PHASE	SIZE AND SCALE OF DISTURBANCE	MITIGATION MEASURES	COMPLIANCE WITH STANDARDS	TIME PERIOD FOR IMPLEMENTATION
•	Stripping and stockpiling of topsoil and/or overburden. Excavation, loading and hauling to the processing plant. Processing, stockpiling and transporting of material. Sloping and landscaping during rehabilitation phase.	Site Establishment-, Operational-, and Decommissioning Phase	4.9 ha	 Waste Management: Regular vehicle maintenance, repairs and services may only take place in a demarcated service area of the permit holder. If emergency repairs are needed on equipment not able to move to the workshop / service area, drip trays must be present. All waste products must be disposed of in a 200-litre closed container/bin to be removed from the emergency service area to the workshop in order to ensure proper disposal. Ablution facilities must be provided in the form of a chemical toilet. The chemical toilet must be placed outside the 1:100-year floodline of any open water resource, and must be serviced at least once every two weeks for the duration of the mining activities. The use of any temporary, chemical toilet facilities may not cause any pollution to water sources or pose a health hazard. In addition, no form of secondary pollution problems arising from the above are to be addressed immediately by the permit holder. If a diesel bowser is used on site, it must be equipped with a drip tray at all times. Drip trays must be used during each and every refuelling event. The nozzle of the bowser needs to rest in a sleeve to prevent dripping after refuelling. Site management must ensure drip trays are cleaned after each use. No dirty drip trays may be used on site. A spill kit must be available on-site which can be operated by trained employees for the adhoc 	 Mining related waste must be managed in accordance with the: NWA, 1998 NEM:WA, 2008 NEM:WA, 2008: National norms and standards for the storage of waste (GN 926) NEMA, 1998 (Section 30) 	Throughout the site establishment-, operational-, and decommissioning phase.

ACTIVITIES	PHASE	SIZE AND SCALE OF DISTURBANCE	MITIGATION MEASURES	COMPLIANCE WITH STANDARDS	TIME PERIOD FOR IMPLEMENTATION
 Stripping and stockpiling of topsoil and overburden. 	Operational Phase	4.9 ha	 Erosion Control and Storm Water Management: Clearing of vegetation must be limited to the proposed mining footprint and associated infrastructure. No clearing outside of the minimum required footprint to take place. 	 Storm water must be managed in accordance with the: CARA, 1983 NEMA, 1998 NWA, 1998 	Throughout the operational phase.

ACTIVITIES	PHASE	SIZE AND SCALE OF DISTURBANCE	MITIGATION MEASURES	COMPLIANCE WITH STANDARDS	TIME PERIOD FOR IMPLEMENTATION
 Excavation, loading and hauling to the processing plant. Sloping and 			 Stormwater must be diverted around the topsoil heaps and mining areas to prevent erosion. Stockpiles must be protected from erosion, stored on flat areas where possible, and be surrounded by appropriate berms. When mining within steep slopes, it must be 		
landscaping during rehabilitation.			 ensured that adequate slope protection is provided. During mining, the outflow of run-off water from the mining excavation must be controlled to prevent down-slope erosion. This must be done by way of the construction of temporary banks and ditches that will direct run-off water (if needed). These must be in place at any points where overflow out of the excavation might occur. Roads and other disturbed areas within the project area must be regularly monitored for erosion and problem areas must receive follow-up monitoring to assess the success of the 		
			 remediation. Any erosion problems within the mining area because of the mining activities observed must be rectified immediately (within 48 hours) and monitored thereafter to ensure that it does not reoccur. Mining must be conducted only in accordance with the Best Practice Guideline for small scale mining that relates to storm water management, erosion and sediment control and waste management, developed by the Department of Water and Sanitation (DWS), and any other conditions which that Department may impose: Clean water (e.g. rainwater) must be kept clean and be routed to a natural watercourse by a system separate from the dirty water 		

ACTIVITIES	ACTIVITIES PHASE SIZE AND SCALE OF DISTURBANCE		MITIGATION MEASURES	COMPLIANCE WITH STANDARDS	TIME PERIOD FOR IMPLEMENTATION
			 system. You must prevent clean water from running or spilling into dirty water systems. Dirty water must be collected and contained in a system separate from the clean water system. Dirty water must be prevented from spilling or seeping into clean water systems. A storm water management plan must apply for the entire life cycle of the mining activity and over different hydrological cycles (rainfall patterns). The statutory requirements of various regulatory agencies and the interests of stakeholders must be considered and incorporated into a storm water management plan. Polluting activities including storage of mining fleet, equipment wash down facilities and vehicle maintenance yards must be undertaken on impermeable hard standing surfaces, which are formally drained to a dirty water drainage system at the site. All fuels and chemicals stored or used on site must be contained within fit for purpose containers and stored within designated storage areas. In order to prevent pollution of the surrounding environment during an accidental spillage, the designated storage areas must be situated on an impermeable surface and must feature a perimeter bund and a drainage sump. The volume of the bund and sump must be sized to contain at least 110% of the total volume of the fuel and chemicals being storage areas must feature 		

	ACTIVITIES	PHASE	SIZE AND SCALE OF DISTURBANCE	MITIGATION MEASURES	COMPLIANCE WITH STANDARDS	TIME PERIOD FOR IMPLEMENTATION
				a roof to prevent inflow of rainwater, which would require the sump to be emptied more frequently.		
•	Crushing, screening, stockpiling and transporting material from site.	Operational Phase	±0.9 ha	 Access Road Mitigation: Storm water must be diverted around the access road to prevent erosion. Vehicular movement must be restricted to the existing access road to prevent crisscrossing of tracks through undisturbed and inactive areas. Rutting and erosion of the access road caused as a direct result of the mining activities must be repaired by the permit holder. Overloading of the truck must be prevented, and proof of load weights must be filed for auditing purposes. 	The access road must be managed in accordance with the: • NRTA, 1996	Throughout the operational phase.
•	Drilling and blasting. Excavation, loading and hauling to the processing plant. Sloping and landscaping during rehabilitation phase.	Site Establishment-, Operational-, and Decommissioning phase	4.9 ha	 Management of health and safety risks: Workers must have access to the correct personal protection equipment (PPE) as required by law. Sanitary facilities must be located within 100 m from any point of work. All operations must comply with the Mine Health and Safety Act, 1996 (Act No 29 of 1996). The type, duration and timing of the blasting procedures must be planned with due cognizance of other land users and structures in the vicinity. The surrounding landowners must be informed in writing ahead of each blasting event. 	Health and safety aspects must be managed in accordance with the: • MHSA, 1996 • OHSA, 1993 • OHSAS, 18001	Throughout the site establishment-, operational and decommissioning phase.

ACTIVITIES	PHASE	SIZE AND SCALE OF DISTURBANCE	MITIGATION MEASURES	COMPLIANCE WITH STANDARDS	TIME PERIOD FOR IMPLEMENTATION
			 The compliance of ground vibration and airblast levels must be monitored to USBM standards with each blasting event. A vibro recorder must be used to record all blasts. Audible warning of a pending blast must be given at least 3 minutes in advance of the blast. Measures to limit flyrock must be taken. All flyrock (of diameter 150 mm and larger) which falls beyond the working area, together with the rock spill must be collected and removed. 		
• Site establishment and infrastructure development.	Site Establishment, & Operational Phase.	±500 m²	 Storage/Handling of Hazardous Substances/Chemicals: Chemical storage areas must be placed on level ground to prevent offsite migration of any spilled product. The floor of the storage area must be impermeable to prevent seepage of spilled products into the ground or ground water. Access to the chemicals/substances must be controlled and require prior notification of an appropriate staff member. A Hazardous Substances Register must be maintained, and Safety Data Sheets (SDS) must be kept current for all chemicals used on site. Any fuel/used oil tanks must have secondary containment in the form of an impermeable bund wall and base within which the tanks sit, raised above the floor, on plinths. The bund capacity must be sufficient to contain 110% of the tank's maximum capacity. The distance and height of the bund wall relative to that of the tank must also be taken into consideration to ensure that any spillage does not result in hydrocarbons/other 	Chemicals/hazardous substances must be stored in accordance with the: • HSA,1973 • NWA, 1998 • NEM:WA, 2008	Throughout the site establishment-, and operational phases.

ACTIVITIES	PHASE	SIZE AND SCALE OF DISTURBANCE	MITIGATION MEASURES	COMPLIANCE WITH STANDARDS	TIME PERIOD FOR IMPLEMENTATION
			 substances spouting beyond the confines of the bund. The site manager must establish a formal inspection routine to check all equipment in the bund area, as well as the bund area itself for malfunctions or leakages. The bund area must be inspected at least weekly and any accumulated rainwater removed and handled as contaminated water. All valves and outlets must be checked to ensure that its intact and closed securely. The bund base must slope towards an oil sump of sufficient size. Contaminated water may not be allowed to mix with clean water, and must be contained until it is collected by a registered hazardous waste handling contractor or disposed of at a registered hazardous waste handling tacility. Drip trays must be used underneath all stationary equipment or vehicles. Used drip trays must be placed within a bunded area and are not be stored on bare soil. The waste water originating from the cleaning of drip trays must be discarded into the oil sump. 		
• Sloping and landscaping during rehabilitation phase.	Decommissioning Phase	4.9 ha	 Rehabilitation/landscaping of mining area: The excavated area must serve as a final depositing area for the placement of overburden. Rocks and coarse material removed from the excavation must be dumped into the excavation. Coarse natural material used for the construction of ramps must be removed and dumped into the excavations. Stockpiles must be removed during the decommissioning phase, the area ripped and the 	 Rehabilitation of the mining area must be in accordance with the: CARA, 1983 NEM:BA, 2004 MPRDA, 2002 Closure Plan (Appendix L) 	Throughout the decommissioning phase.Kla

ACTIVITIES	PHASE	SIZE AND SCALE OF DISTURBANCE	MITIGATION MEASURES	COMPLIANCE WITH STANDARDS	TIME PERIOD FOR IMPLEMENTATION
			 topsoil returned to its original depth to provide a growth medium. No waste may be permitted to be deposited in the excavations. Once overburden, rocks and coarse natural materials have been added to the excavation and it was profiled with acceptable contours and erosion control measures, the topsoil previously stored must be returned to its original depth over the area. If a reasonable assessment indicates that the reestablishment of vegetation is unacceptably slow, the Regional Manager may require that the soil be analysed and any deleterious effects on the soil arising from the mining operation be corrected and the area be seeded with a vegetation seed mix to his or her specification. On completion of operations, all structures or objects shall be dealt with in accordance with section 44 of the Mineral and Petroleum Resources Development Act, 2002 (Act 28 of 2002). On completion of mining operations, the surface of all plant-, stockpiling-, and/or office areas, if compacted due to hauling and dumping operations, shall be scarified to a depth of at least 200mm and graded to an even surface condition. Where applicable/possible topsoil needs to be returned to its original depth over the area. 		

e) Impact Management Outcomes

(A description of impact management outcomes, identifying the standard of impact management required for the aspects contemplated in paragraph ();

ACTIVITY	POTENTIAL IMPACT	ASPECTS AFFECTED	PHASE	MITIGATION TYPE	STANDARD TO BE ACHIEVED
whether listed or not listed (E.g. Excavations, blasting, stockpiles, discard dumps or dams, Loading, hauling and transport, Water supply dams and boreholes, accommodation, offices, ablution, stores, workshops, processing plant, storm water control, berms, roads, pipelines, power lines, conveyors, etcetcetc.)	(e.g. dust, noise, drainage surface disturbance, fly rock, surface water contamination, groundwater contamination, air pollution etcetc)		In which impact is anticipated (e.g. Construction, commissioning, operational Decommissioning, closure, post-closure))	 (modify, remedy, control, or stop) through (e.g. noise control measures, storm-water control, dust control, rehabilitation, design measures, blasting controls, avoidance, relocation, alternative activity etcetc) E.g. Modify through alternative method. Control through noise control Control through management and monitoring Remedy through rehabilitation. 	(Impact avoided, noise levels, dust levels, rehabilitation standards, end use objectives) etc.
Demarcation of site with visible beacons.	 No impact could be identified other than the beacons being outside the boundaries of the approved mining area. 	N/A	Site Establishment phase	Control through management and monitoring.	 Mining of aggregate is only allowed within the boundaries of the approved area. MPRDA, 2008 NEMA, 1998
 Site establishment and infrastructure development. Stripping and stockpiling of topsoil and overburden. 	 Visual intrusion as a result of site establishment. 	The visual impact may affect the aesthetics of the landscape.	Site Establishment & Operational Phase	Control: Implementing proper housekeeping.	Management of the mining area must be in accordance with the: • MPRDA, 2008 • NEMA, 1998
 Site establishment and infrastructure development. 	 Loss of agricultural land for duration of mining. 	The impact may affect the agricultural opportunities of the property.	Site Establishment & Operational Phase	Should the proposed project be approved, the operation will temporarily interrupt the agricultural activities of the footprint area, only to be reversed upon the closure of the mine. The impact could be controlled through progressive rehabilitation.	Use of agricultural land must be managed in accordance with the: • CARA, 1983 Closure Plan (Appendix L)

ACTIVITY	POTENTIAL IMPACT	ASPECTS AFFECTED	PHASE	MITIGATION TYPE	STANDARD TO BE ACHIEVED
 Stripping and stockpiling of topsoil and overburden. Excavation, loading and hauling to the processing plant. Sloping and landscaping during rehabilitation. 	topsoil during mining and stockpiling.	Loss of topsoil will affect the rehabilitation success upon closure of the mine.	Site Establishment-, Operational and Decommissioning Phase	<u>Control & Remedy:</u> Proper housekeeping and storm water management.	Topsoil must be managed in accordance with the: • CARA, 1983 • NEM:BA, 2004 • MPRDA, 2008
 Site establishment Screening, stockpile, and transporting material from site. Sloping and landscaping upon closure of the mining area. 	 Infestation of the topsoil heaps and mining area with invader plant species. Infestation of denuded areas with invader plant species Infestation of the reinstated area with invader plant species. 	This will impact on the biodiversity of the receiving environment.	Site Establishment-, Operational- and Decommissioning phase	<u>Control:</u> Implementing soil- and storm water management.	 Invader plants must be managed in accordance with the: CARA, 1983 NEM:BA 2004 Invasive Plant Species Management Plan (Appendix I)
 Site establishment and infrastructure development. Stripping and stockpiling of topsoil and overburden. 	 Potential impact on fauna within the footprint area. 	This will impact on the biodiversity of the receiving environment.	Site Establishment- and Operational phase	<u>Control & Stop:</u> Implementing good management practices.	 Fauna must be managed in accordance with the: NEM:BA 2004 Any water related matters must be managed in accordance with the: NWA, 1998 WUL conditions

ΑCTIVITY	POTENTIAL IMPACT	ASPECTS AFFECTED	PHASE	MITIGATION TYPE	STANDARD TO BE ACHIEVED
 Stripping and stockpiling of topsoil and/or overburden. Drilling and blasting. Excavation, loading and hauling to the processing plant. Processing, stockpiling and transporting of material. 	 Dust nuisance as a result of the mining activities. Dust nuisance as a result of the mining activities. 	Increased dust generation will impact on the air quality of the receiving environment.	Site Establishment- and Operational Phase	<u>Control:</u> Dust suppression methods and proper housekeeping.	 Dust generation must be managed in accordance with the: NEM:AQA. 2004 Regulation 6(1) National Dust Control Regulations, GN No R827 ASTM D1739 (SANS 1137:2012)
 Stripping and stockpiling of topsoil and/or overburden. Drilling and blasting. Excavation, loading and hauling to the processing plant. Processing, stockpiling and transporting of material. 	generated by earthmoving machinery.	Should noise levels become excessive it may have an impact on the noise ambiance of the receiving environment.	Site Establishment-, Operational-, and Decommissioning Phase	<u>Control:</u> Noise suppression methods and proper housekeeping.	Noise generation on site must be managed in accordance with the: • NEM:AQA, 2004 Regulation 6(1) • NRTA, 1996
 Mining of aggregate . Screening, stockpile, and transporting material from site. Sloping and landscaping upon closure of the mining area. 	 Soil contamination from hydrocarbon spills. Potential impact assocaited with littering and hydrocarbon spills. 	Contamination of the footprint area will negatively impact the soil, surface runoff and potentially the groundwater. It will also incur additional costs to the permit holder.	Site Establishment-, Operational-, and Decommissioning Phase	<u>Control & Remedy:</u> Proper housekeeping and implementation of an emergency response plan and waste management plan.	 Mining related waste must be managed in accordance with the: NWA, 1998 NEM:WA, 2008 NEM:WA, 2008: National norms and standards for the storage of waste (GN 926) NEMA, 1998 (Section 30)

ACTIVITY	POTENTIAL IMPACT	ASPECTS AFFECTED	PHASE	MITIGATION TYPE	STANDARD TO BE ACHIEVED
	 Potential impact associated with litter left at the mining area. 				
 Site establishment and infrastructure development. Excavation, loading and hauling to the processing plant. 	 Potential impact on area/infrastructure of heritage or cultural concern. 	This could impact on the cultural and heritage legacy of the receiving environment.	Operational Phase	<u>Control & Stop:</u> Implementing good management practices, as well as the chance-find protocol.	Cultural/heritage aspects must be managed in accordance with the: • NHRA, 1999
 Drilling and blasting. Excavation, loading and hauling to the processing plant. Sloping and landscaping during rehabilitation phase. 	 Health and safety risk posed by blasting activities. Unsafe working environment for employees. Safety risk posed by un-sloped areas. 	An unsafe working environment affects the labour force, as well as pose a threat to animals and humans that may enter the mining footprint.	Operational-, and Decommissioning Phase	<u>Stop & Control:</u> Adherance to the blasting rules and regulations, demarcation of the mining area and proper housekeeping.	Health and safety aspects on site must be managed in accordance with the: • MHSA, 1996 • OHSA, 1993 • OHSAS 18001 USBM standards
 Screening, stockpile, and transporting material from site. 	 Overloading of trucks having an impact on the public roads. 	Overloading will negatively affect the roads in the vicinity of the mining area.	Operational Phase	Control: Proper site management.	Load weights must be managed in accordance with the: • NRTA, 1996

f) Impact Management Actions

(A description of impact management actions, identifying the manner in which the impact management objectives and outcomes in paragraph (c) and (d) will be achieved)

Table 22. Im	noot Managaman	Actiona
	pact Managemen	ACTIONS

ACTIVITY	POTENTIAL IMPACT	MITIGATION TYPE	TIME PERIOD FOR IMPLEMENTATION	COMPLIANCE WITH STANDARDS
whether listed or not listed (E.g. Excavations, blasting, stockpiles, discard dumps or dams, Loading, hauling and transport, Water supply dams and boreholes, accommodation, offices, ablution, stores, workshops, processing plant, storm water control, berms, roads, pipelines, power lines, conveyors, etcetc)	(e.g. dust, noise, drainage surface disturbance, fly rock, surface water contamination, groundwater contamination, air pollution etcetc)	 (modify, remedy, control, or stop) through (e.g. noise control measures, storm-water control, dust control, rehabilitation, design measures, blasting controls, avoidance, relocation, alternative activity etc etc.) E.g. Modify through alternative method. Control through noise control Control through management and monitoring Remedy through rehabilitation. 	Describe the time period when the measures in the environmental management programme must be implemented Measures must be implemented when required. With regard to Rehabilitation specifically this must take place at the earliest opportunity. With regard to Rehabilitation, therefore state either: Upon cessation of the individual activity Or. Upon the cessation of mining bulk sampling or alluvial diamond prospecting as the case may be.	recommendations in 2.11.6 read with
 Demarcation of site with visible beacons. 	 No impact could be identified other than the beacons being outside the boundaries of the approved mining area. 	Demarcation of the site will ensure that all employees are aware of the boundaries of the mining area, and that work stay within the approved area.	Beacons need to be in place throughout the life of the activity.	 Mining of aggregate is only allowed within the boundaries of the approved area. MPRDA, 2008 NEMA, 1998
Site establishment	 Visual intrusion as a result of site establishment. 	 <u>Visual Mitigation</u> Mining must be contained to the boundaries of the permitted area. 	Throughout the site establishment-, and operational phase.	Management of the mining area must be in accordance with the: • MPRDA, 2008

ACTIVITY	POTENTIAL IMPACT	MITIGATION TYPE	TIME PERIOD FOR IMPLEMENTATION	COMPLIANCE WITH STANDARDS
		 The site must have a neat appearance and be always kept in good condition. The permit holder must limit vegetation removal (if applicable) and stripping of topsoil may only be done immediately prior to the use of a specific area. Upon closure the mining area must be rehabilitated and levelled to remove the visual impact on the aesthetic value of the area. Management of vegetation removal The mining boundaries must be clearly demarcated, and all operations must be contained to the approved mining area. The area outside the mining boundaries must be declared a no-go area, and all staff must be educated accordingly. A pre-construction environmental induction must be provided for all staff to ensure compliance with basic environmental principles. This includes awareness of no littering, appropriate handling of pollution and chemical spills, avoiding fire hazards, minimising wildlife interactions, and remaining within demarcated construction areas. Cleared vegetation to be retained at any time may not be burned, but can be mulched and stockpiled. Ideally the heaps can be covered with stockpiled topsoil and the material be retained for future site rehabilitation purposes. Clearing of vegetation should be minimized and avoided where possible. 		• NEMA, 1998

ACTIVITY	POTENTIAL IMPACT	MITIGATION TYPE	TIME PERIOD FOR	COMPLIANCE WITH STANDARDS
			IMPLEMENTATION	
		 Areas of indigenous vegetation, even secondary communities outside of the direct project footprint, should under no circumstances be fragmented or disturbed further. The on-site ECO must provide supervision and oversight of vegetation clearing activities and other activities which may cause damage to the environment, especially during the site establishment phase, when the majority of vegetation clearing is taking place. All vehicles must remain on demarcated roads and no unnecessary driving in the veld outside these areas may be allowed. No plant species, whether native or exotic, should be brought into, ore removed from, the project area, to prevent the spread of exotic or invasive species or the illegal collection of plants. No plants may be translocated or otherwise uprooted or disturbed for rehabilitation or other purposes without express permission from the ECO and without the relevant permits. No fires must be allowed on-site. If deemed necessary by the ECO, a firebreak must be made around the periphery of the site in autumn every year. Vegetated areas inside the break should be burned (upon recommendation of the ECO) on a biennial basis if deemed necessary. 		
		The relevant veld burning legislation must be		
		adhered to.		
		• The following mitigation measures were		
		provided by the Botanical Report done by		

ACTIVITY	POTENTIAL IMPACT	MITIGATION TYPE	TIME PERIOD FOR	COMPLIANCE WITH STANDARDS
		Stellenryck Environmental Solutions		
		(Appendix M2):		
		The mining area will be reclaimed		
		to a grass cover used for grazing.		
		The nature of the soil on site and		
		the post mining land use would		
		require a seed mixture that		
		includes palatable and less		
		palatable species to facilitate in		
		protection against wind and soil		
		erosion. Disturbed areas can be re-		
		vegetated with a grass cover by		
		seeding with an appropriate		
		mixture of:		
		 Eragrostis curvula 		
		 Eragrostis chloromelas 		
		 Cynodon dactylon 		
		 Sporobolus africanus 		
		 Digitaria trichalaenoides 		
		 Panicum maximum 		
		 Chloris Gayana – Soil stabilizer 		
		 Themeda triandra – Fire resistant 		
		 Hyparrhenia hirta – Less palatable 		
		and drought resistant and protects		
		and stabilise soil.		
		 Heteropogon contortus – Less 		
		palatable and hardy grass that can		
		grow in poor soil		
		 Trachypogon spicatus – Protection 		
		against soil erosion		
		 None of these grasses poses any 		
		threat to proliferation. Seeding		
		would take place when the phases		
		are rehabilitated or in the spring		
		from August to October and in		
		autumn from March to middle April		
		at an application rate of 7kg/ha		

ACTIVITY	POTENTIAL IMPACT	MITIGATION TYPE	TIME PERIOD FOR	COMPLIANCE WITH STANDARDS
			IMPLEMENTATION	
		each of the species mentioned. If		
		the seeding application was		
		unsuccessful the area should be		
		treated with additional seed		
		applications during the rain		
		season.		
		 It is recommended that some tree 		
		species be planted on the benches		
		in the excavation during the		
		rehabilitation process. Individual		
		tree species can be planted with		
		distances no less than 5-10m		
		apart.		
		 The following species are found in 		
		the indigenous forests in the		
		Transkei and will provide unique		
		ecosystem functions:		
		 Euphorbia grandidens 		
		Buxus macowanni		
		Capparis tomentosa		
		Coddia rudis		
		Ptaeroxylon obliquum		
		Nuxia floribunda		
		 All of the above species can be abtained with some effort. For 		
		obtained with some effort. For		
		every tree a hole (0,5 x 0,5 x 0,5m)		
		must be prepared by digging out		
		some of the soil and filling it with a 75:25 mixture of good topsoil and		
		compost and very light application		
		2:3:2. Before the plant is introduced		
		the soil mixture must be watered		
		well. Once planted, and the		
		remainder of the soil introduced,		
		the trees must be watered again		
		and be repeated at least evert		
		week for 2 months. Specimens of		
		week tor 2 months. Specifiens of	1	

ACTIVITY	POTENTIAL IMPACT	MITIGATION TYPE	TIME PERIOD FOR IMPLEMENTATION	COMPLIANCE WITH STANDARDS
		 at least 1m high should be used to expedite the mitigation of visual impact. All topsoil that is available should be collected and properly stockpile to be used for the vegetation/ rehabilitation of the mining area after completion. The topsoil will include seeds of the ground cover and herbaceous species normally found in the area. Due to the presence of the invasive species and alien species the top soil would also contain some of these seeds and it is thus very important to routinely check the area during and after the rehabilitation of the mine for these species and to immediately remove any new plants that should establish. To counteract the rapid erosion that occurs in this region vegetation cover should be established as soon as possible. 		
 Site establishment Crushing, screening, stockpiling and transporting material from site. Sloping and landscaping upon closure of the mining area. 	 Loss of topsoil and fertility during mining and stockpiling Loss of stockpiled material due to ineffective storm water control. Erosion of returned topsoil after rehabilitation 	 Topsoil Management: The upper 300 mm of the soil must be stripped and stockpiled. Topsoil is a valuable and essential resource for rehabilitation and it must therefore be managed carefully to conserve and maintain it throughout the stockpiling and rehabilitation processes. Topsoil stripping, stockpiling and respreading must be done in a systematic 	Throughout the site establishment-, operational, and decommissioning phase.	Topsoil must be managed in accordance with the: • CARA, 1983 • NEM:BA, 2004 • MPRDA, 2008

 Construction of site access road Loss of the unnamed tributary due to access road. Loss of the unnamed tributary due access road. Way. The mining plan must be such that topsoil is stockpiled for the minimum possible time. The topsoil must be placed on a levelled area, within the mining footprint. No topsoil may be stockpiled in undisturbed and inactive areas. Topsoil stockpiles must be protected against losses by water and wind erosion. Stockpiles must be protected against losses by water and wind erosion. Stockpiles must be protected against losses by water and wind erosion. Stockpiles must be protected against losses by water and wind erosion. Stockpiles must be protected against losses by water and wind erosion. Stockpiles must be protected against losses by water and wind erosion. Stockpiles must be protected against losses by water and wind erosion. Stockpiles must be protected against losses by water and wind erosion. Stockpiles must be compaction and lack of oxygen. Topsoil heaps may not exceed 1.5 m to preserve micro-organisms within the topsoil, which can be lost due to compaction and lack of oxygen. The temporary topsoil stockpiles must be kept free of invasive plant species. Storm- and rundf water must be diverted around the mining area to prevent erosion. The stockpiled topsoil must be evenly spread, to a depth of 300 mm, over the rehabilited area upon closure of the site. The parmit holder must strie to re-instate topsoil to its previous natural state at a time 	AC	TIVITY	POTENTIAL IMPACT	MITIGATION TYPE	TIME PERIOD FOR	COMPLIANCE WITH STANDARDS
 Construction of site access road Loss of the unnamed tributary due to extension/construction access road. The topsoil in us to placed on a levelled area, within the mining footprint. No topsoil may be stockpiled in undisturbed and inactive areas. Topsoil stockpiles must be protected against losses by water and wind erosion. Stockpiles must be positioned so as not to be vulnerable to erosion by wind and water. The establishment of plants (weeds or a cover crop) on the stockpiles must be plants (weeds or a cover crop) on the stockpiles must be positioned so as topsoil is stockpiles must be positioned so as not to be vulnerable to erosion by wind and water. The establishment of plants (weeds or a cover crop) on the stockpiles must be positioned so as not be vulnerable to erosion by wind and water. The establishment of plants (weeds or a cover crop) on the stockpiles must be positioned so as topsoil is stockpiles must be plants (weeds or a cover crop) on the stockpiles must be diverted lack of oxygen. Topsoil heaps may not exceed 1.5 m to preserve micro-organisms within the topsoil, which can be lost due to compaction and lack of oxygen. The temporary topsoil stockpiles must be kept free of invasive plant species. Storm- and runoff water must be diverted around the mining area to prevent erosion. The stockpiled topsoil must be evenly spread, to a depth of 300 mm, over the rehabilitated area upon closure of the site. The permit holder must strive to re-instate 					IMPLEMENTATION	
 Construction of site access road Loss of the unnamed tributary due to extension/construction access road. The topscoil inus to placed on a levelled area, within the mining footprint. No topscoil may be stockpiled in undisturbed and inactive areas. Topsoil stockpiles must be protected against losses by water and wind erosion. Stockpiles must be positioned so as not to be vulnerable to erosion by wind and water. The establishment of plants (weeds or a cover crop) on the stockpiles must be polated sor a cover crop) on the stockpiles must be positioned so as topscole to compare the point (weeds or a cover crop) on the stockpiles must be positioned so as topscole to compare the point (weeds or a cover crop) on the stockpiles must be positioned so as topscole to compare the point (weeds or a cover crop) on the stockpiles must be positioned so as topscole to compare the point (weeds or a cover crop) on the stockpiles must be diverted lack of oxygen. Topsoil heaps may not exceed 1.5 m to preserve micro-organisms within the topsoil, which can be lost due to compaction and lack of oxygen. The temporary topsoil stockpiles must be kept free of invasive plant species. Storm- and runoff water must be diverted around the mining area to prevent erosion. The stockpiled topsoil must be evenly spread, to a depth of 300 mm, over the rehabilitated area upon closure of the site. The permit holder must strive to re-instate 						
of year when vegetation cover can be established as quickly as possible afterwards, so that erosion of returned topsoil by both rain and wind, before	•	Construction of site access	Loss of the unnamed tributary due to extension/construction of	 way. The mining plan must be such that topsoil is stockpiled for the minimum possible time. The topsoil must be placed on a levelled area, within the mining footprint. No topsoil may be stockpiled in undisturbed and inactive areas. Topsoil stockpiles must be protected against losses by water and wind erosion. Stockpiles must be positioned so as not to be vulnerable to erosion by wind and water. The establishment of plants (weeds or a cover crop) on the stockpiles will help to prevent erosion. Topsoil heaps may not exceed 1.5 m to preserve micro-organisms within the topsoil, which can be lost due to compaction and lack of oxygen. The temporary topsoil stockpiles must be kept free of invasive plant species. Storm- and runoff water must be diverted around the mining area to prevent erosion. The stockpiled topsoil must be evenly spread, to a depth of 300 mm, over the rehabilitated area upon closure of the site. The permit holder must strive to re-instate topsoil to its previous natural state at a time of year when vegetation cover can be established as quickly as possible afterwards, so that erosion of returned 		

ACTIVITY	POTENTIAL IMPACT	MITIGATION TYPE	TIME PERIOD FOR IMPLEMENTATION	COMPLIANCE WITH STANDARDS
		 vegetation establishment and the risk of heavy rainfall events is minimal. The rehabilitated area must be monitored for erosion, and appropriately stabilized if any erosion occurs for at least 12 months after reinstatement. Control: Implementing the WUL conditions and specifications. 		
 Site establishment Screening, stockpile, and transporting material from site. Sloping and landscaping upon closure of the mining area. Construction of site access road 	 Infestation of the topsoil heaps and mining area with invader plant species. Infestation of denuded areas with invader plant species Infestation of the reinstated area with invader plant species. 	 Management of Invader Plant Species: An invasive plant species management plan (Appendix I) must be implemented at the site to ensure the management and control of all species regarded as Category 1a and 1b invasive species in terms of NEM:BA (National Environmental Management: Biodiversity Act 10 of 2004 and regulations applicable thereto). Weed/alien clearing must be done on an ongoing basis throughout the life of the mining activities. All stockpiles (topsoil) must be kept free of invasive plant species. Management must take responsibility to control declared invader or exotic species on the rehabilitated areas. The following control methods can be used: The plants can be treated chemically by a registered pest control officer (PCO) using an herbicide recommended for use by the PCO in accordance with the directions for the use of such an herbicide. 	Throughout the site establishment-, operational, and decommissioning phase.	Invader plants must be managed in accordance with the: • CARA, 1983 • NEM:BA 2004 • Invasive Plant Species Management Plan (Appendix I)

ACTIVITY	POTENTIAL IMPACT	MITIGATION TYPE	TIME PERIOD FOR IMPLEMENTATION	COMPLIANCE WITH STANDARDS
 Site establishment. Mining of aggregate. 	Potential impact on fauna within the footprint area.	 Protection of Fauna: The site manager must ensure no fauna is caught, killed, harmed, sold or played with. Workers must be instructed to report any animals that may be trapped in the working area. No snares may be set or nests raided for eggs or young. The following mitigation measures were provided by the Zoological Report done by Stellenryck Environmental Solutions (Appendix M2): Attention must be given to fools and slow moving animals that might occur on the mining area. Before the topsoil is removed in a certain phase someone must walk through the site to ensure that there are no animals that could be harmed by the excavator. Reptiles that occur in the proposed mine area should be chased away and tortoises should be appropriately captured and relocated to abutting areas. Some birds species might build a nest of grass and twigs on the ground or construct a nest between grass turfs. Some of these nests may contain chicks or eggs therefore care must be taken to carefully relocate the nest to areas outside the mine area before mining commence or if possible to 	Throughout the site establishment-, and operational phase.	Fauna must be managed in accordance with the: • NEM:BA 2004

ACTIVITY	POTENTIAL IMPACT	MITIGATION TYPE	TIME PERIOD FOR IMPLEMENTATION	COMPLIANCE WITH STANDARDS
		relocate chicks or eggs to bird		
		sanctuaries.		
		 Some animals take shelter and live 		
		in Burrows. Borrowing animals are		
		able to detect prey items using		
		seismic cues and therefore these		
		animals would be able to use the		
		vibrations of vehicles and		
		excavators to realize their potential		
		vulnerability and relocate to other		
		areas away from danger by using		
		the long burrow systems, however		
		care must be taken not with these		
		burrowing animals when the		
		excavator is used and the		
		proposed mine area.		
		 The Drakensberg Foothill moist 		
		grassland visitation at the area may		
		provide shelter for small animals or		
		nesting opportunities for some		
		species and therefore care must be		
		taken to not have any impact on		
		animals that has taken refuge in the		
		vegetation.		
		 It is crucial that no animal species 		
		that enters the mining area will be		
		harmed in any way. Animals that		
l		may be injured for mining activities		
		should be relocated carefully to a		
		secure area outside the mine area.		
		This must be discussed with		
		employees on site		
		 Animals entering or residing in the 		
		mine era should not be disturbed.		
		No capturing hunting or poaching		
		of animals will be allowed inside or		
		outside the mine area. Employees		
			1	

ACTIVITY	POTENTIAL IMPACT	MITIGATION TYPE	TIME PERIOD FOR	COMPLIANCE WITH STANDARDS
			IMPLEMENTATION	
		caught interfering with animals		
		must be removed from the mine		
		site by the owner or manager		
		immediately. This aspect to be		
		included in the environmental		
		awareness program.		
		 No trespassing on the land owners 		
		property may occur and employee		
		access must be restricted to the		
		approved mine areas.		
		 No person may carry out a 		
		restricted activity in terms of the list		
		of Threatened or Protected species		
		(TOPS) regulations i.e. killing,		
		catching, hunting by any method or		
		device including searching, injuring		
		with intent to hunt, catch or kill any		
		such specimen involving a TOPS		
		specimen without a TOPS permit.		
		The applicant will take full		
		responsibility for any animals that is		
		provided to be killed by a member		
		of quarry's staff. The applicant will		
		implement environmental		
		awareness program and ensure all		
		employees are coherent and the		
		above regard who stop		
		 An expert who holds a competency 		
		certificate to handle dangers and		
		venomous reptiles should be		
		contracted to remove any animals		
		that may cause harm to employees		
		at the mine site.		
		 Communication channels must be 		
		set up between the abattoir and the		
		explosive personnel with regards to		
		when blasting will take place so		
			1	

ACTIVITY	POTENTIAL IMPACT	MITIGATION TYPE	TIME PERIOD FOR IMPLEMENTATION	COMPLIANCE WITH STANDARDS
		that no food is placed out at the		
		restaurant to attract the vultures on		
		that day.		
		 Veld Fires should be prevented by 		
		not allowing open fires or smoking		
		near the mine area. If need be fires		
		should be kept in an enclosed area		
		on a hard surface. Fires are critical		
		in grassland vegetation especially		
		in winter and could be detrimental		
		for wild and indigenous fauna.		
		Therefore a fire break should be		
		created around the quarry area and		
		Fire Fighting protocol should be		
		compiled. A fire extinguisher		
		should be kept at the quarry at all		
		times.		
		 The quarry area should be fenced 		
		due to the dangers of the high		
		production phases to ensure that it		
		does not hold any threat to animals		
		including cattle and other livestock.		
		 Proper housekeeping with 		
		emphasis on waste management		
		should be applied. Plastic and wire		
		could be lethal to cattle and other		
		animals and should therefore be		
		controlled. Household waste		
		disposal will be through depositing		
		waste in strategically positioned		
		containers fitter with scavenger		
		proof lids.		
		 Quarry staff will not poison 		
		scavengers or varmints.		
		 Electrical wires should be isolated 		
		to prevent any animals from being		
		shocked.		

ACTIVITY	POTENTIAL IMPACT	MITIGATION TYPE	TIME PERIOD FOR IMPLEMENTATION	COMPLIANCE WITH STANDARDS
		 Fuel transport to drainage lines and the river will be prevented so as to not have an effect on aquatic species. Therefore fuel control protocols will be in place 		
 Site establishment Screening, stockpile, and transporting material from site. Construction of site access road 		 Fugitive Dust Emission Mitigation: The liberation of dust into the surrounding environment must be effectively controlled by the use of, inter alia, straw, water spraying and/or environmentally friendly dust-allaying agents that contains no PCB's (e.g. DAS products). The site manager must ensure continuous assessment of all dust suppression equipment to confirm its effectiveness in addressing dust suppression. Speed on the access road must be limited to 40 km/h to prevent the generation of excess dust. Areas devoid of vegetation, which could act as a dust source, must be minimized and vegetation removal may only be done immediately prior to mining. Loads must be flattened and covered to ensure that minimal spillage of material takes place during transportation, also preventing windblown dust. Weather conditions must be taken into consideration upon commencement of daily operations. Limiting operations during very windy periods would reduce airborne dust and resulting impacts. All dust generating activities shall comply with the National Dust Control Regulations, GN No R827 promulgated in terms of 	Throughout the site establishment-, operational, and decommissioning phase.	Dust generation must be managed in accordance with the: • NEM:AQA. 2004 Regulation 6(1) • National Dust Control Regulations, GN No R827 • ASTM D1739 (SANS 1137:2012)

AC	CTIVITY	POTENTIAL IMPACT	MITIGATION TYPE	TIME PERIOD FOR IMPLEMENTATION	COMPLIANCE WITH STANDARDS
			 NEM:AQA (Act 39 of 2004) and ASTM D1739 (SANS 1137:2012). Best practice measures shall be implemented during the stripping of topsoil, loading, and transporting of the aggregate from site to minimize potential dust impacts. 		
•	Site establishment Mining of aggregate Screening, stockpile, and transporting material from site. Sloping and landscaping upon closure of the mining area.	 Noise nuisance as a result of the mining activities. Noise nuisance as a result of the decomissiononig activities. 	 Noise Handling: The permit holder must ensure that employees and staff conduct themselves in an acceptable manner while on site. No loud music may be permitted at the mining area. All mining vehicles must be equipped with silencers and maintained in a road worthy condition in terms of the National Road Traffic Act, 1996 (Act No 93 of 1996). Best practice measures shall be implemented in order to minimize potential noise impacts. A qualified occupational hygienist must be contracted to quarterly monitor and report on the personal noise exposure of the employees working at the mine. The monitoring must be done in accordance with the SANS 10083:2004 (Edition 5) sampling method as well as NEM:AQA, 2004, SANS 10103:2008. 	Throughout the site establishment-, operational-, and decommissioning phase.	 Noise generation must be managed in accordance with the: NEM:AQA. 2004 Regulation 6(1) NRTA, 1996
•	Mining of aggregate. Screening, stockpile, and transporting material from site.	 Soil contamination from hydrocarbon spills. Potential impact assocaited with littering and hydrocarbon spills. 	 Waste Management: Regular vehicle maintenance, repairs and services may only take place in a demarcated service area of the permit holder. If emergency repairs are needed on equipment not able to move to the workshop / service area, drip trays must be present. All 	Throughout the site establishment-, operational-, and decommissioning phase.	 Mining related waste must be managed in accordance with the: NWA, 1998 NEM:WA, 2008 NEM:WA, 2008: National norms and standards for the storage of waste (GN 926)

ACTIVITY	POTENTIAL IMPACT	MITIGATION TYPE	TIME PERIOD FOR	COMPLIANCE WITH STANDARDS
			IMPLEMENTATION	
		waste products must be disposed of in a 200		• NEMA, 1998 (Section 30)
• Sloping and landscaping	• Potential impact associated with	litre closed container/bin to be removed from		
upon closure of the mining	litter left at the mining area.	the emergency service area to the workshop		
area.		in order to ensure proper disposal.		
		• Ablution facilities must be provided in the		
		form of a chemical toilet. The chemical toilet		
		must be placed outside the 1:100 year		
		floodline of any open water resource, and		
		must be serviced at least once every two		
		weeks for the duration of the mining		
		activities.		
		• The use of any temporary, chemical toilet		
		facilities may not cause any pollution to		
		water sources or pose a health hazard. In		
		addition, no form of secondary pollution		
		should arise from the disposal of refuse or		
		sewage from the temporary, chemical		
		toilets. Any pollution problems arising from		
		the above are to be addressed immediately		
		by the permit holder.		
		• If a diesel bowser is used on site, it must be		
		equipped with a drip tray at all times. Drip		
		trays must be used during each and every		
		refuelling event. The nozzle of the bowser		
		needs to rest in a sleeve to prevent dripping		
		after refuelling.		
		Site management must ensure drip trays are alegned after each use. No dirty drip trays		
		cleaned after each use. No dirty drip trays		
		may be used on site.		
		 A spill kit must be available on-site which can be operated by trained employees for 		
		can be operated by trained employees for the adhoc remediation of minor chemical		
		and hydrocarbon spillages.		
		 Any effluents containing oil, grease or other 		
		 Any endents containing oil, grease of other industrial substances must be collected in a 		
		suitable receptacle and removed from the		
		suitable receptacle and removed from the		

ACTIVITY	POTENTIAL IMPACT	MITIGATION TYPE	TIME PERIOD FOR IMPLEMENTATION	COMPLIANCE WITH STANDARDS
		 site, either for resale or for appropriate disposal at a recognized facility. Should spillage occur, such as oil or diesel leaking from a burst pipe, the contaminated soil must, within the first hour of occurrence, be collected in a suitable receptacle and removed from the site, either for resale or for appropriate disposal at a recognized facility. Proof must be filed. A waste management plan must be compiled by site management and implemented on site. The plan must focus on the waste hierarchy of the NEM:WA. General waste must be contained in marked, sealable, refuse bins placed at a designated area, to be removed when filled to capacity to a recognised general waste landfill site. No waste may be buried or burned on the site. It is important that any significant spillage of chemicals, fuels etc. during the lifespan of the mining activities is reported to the Department of Water and Sanitation and other relevant authorities. 		

ACTIVITY	POTENTIAL IMPACT	MITIGATION TYPE	TIME PERIOD FOR IMPLEMENTATION	COMPLIANCE WITH STANDARDS
• Mining of aggregate.	Potential impact on area/infrastructure of heritage or cultural concern.	 Archaeological, Heritage and Palaeontological Aspects: All mining must be confined to the development footprint area. If during the pre-construction phase, construction, operations or closure phases of this project, any person employed by the developer, one of its subsidiaries, contractors and subcontractors, or service provider, finds any artefact of cultural significance or heritage site, this person must cease work at the site of the find and report this find to their immediate supervisor, and through their supervisor to the senior on-site manager. It is the responsibility of the senior on-site Manager to make an initial assessment of the extent of the find, and confirm the extent of the work stoppage in that area. The senior on-site Manager must inform the ECO of the chance find and its immediate impact on operations. The ECO must then contact a professional archaeologist for an assessment of the finds who must notify ECPHRA. Work may only continue once the go-ahead was issued by SAHRA. 	Throughout the operational phase.	Cultural/heritage aspects must be managed in accordance with the: • NHRA, 1999
• Crushing, screening, stockpiling and transporting material from site.	Loss of stockpiled material due to ineffective storm water control.	 Storm Water Mitigation: Storm water must be diverted around the topsoil heaps and mining area to prevent erosion. 	Throughout the operational phase.	Storm water must be managed in accordance with the: • CARA, 1983 • NEMA, 1998

ACTIVITY	POTENTIAL IMPACT	MITIGATION TYPE	TIME PERIOD FOR IMPLEMENTATION	COMPLIANCE WITH STANDARDS
Mining of aggregate		 Mining must be conducted only in accordance with the Best Practice Guideline for small scale mining that relates to storm water management, erosion and sediment control and waste management, developed by the Department of Water and Sanitation (DWS), and any other conditions which that Department may impose: Clean water (e.g. rainwater) must be kept clean and be routed to a natural watercourse by a system separate from the dirty water system. You must prevent clean water from running or spilling into dirty water systems. Dirty water must be collected and contained in a system separate from the clean water system. Dirty water must be prevented from spilling or seeping into clean water systems. 		• NWA, 1998
• Screening, stockpile, and transporting material from site.	 Deterioration of the access road to the mining area. Overloading of trucks having an impact on the public roads. 	 Access Road Mitigation: Storm water must be diverted around the access road to prevent erosion. Vehicular movement must be restricted to the existing access road to prevent crisscrossing of tracks through undisturbed and inactive areas. Rutting and erosion of the access road caused as a direct result of the mining activities must be repaired by the permit holder. Overloading of the truck must be prevented, and proof of load weights must be filed for auditing purposes. 	Throughout the operational phase.	The access road must be managed in accordance with the: • NRTA, 1996

ACTIVITY	POTENTIAL IMPACT	MITIGATION TYPE	TIME PERIOD FOR IMPLEMENTATION	COMPLIANCE WITH STANDARDS
 Site establishment. Mining of aggregate Crushing, screening, stockpiling and transporting material from site. Sloping and landscaping upon closure of the mining area. 		 Management of Health and Safety Risks: Adequate ablution facilities and water for human consumption must daily be available on site. Workers must have access to the correct personal protection equipment (PPE) as required by law. All operations must comply with the Mine Health and Safety Act, 1996 (Act No 29 of 1996). 	Throughout the site establishment-, operational and decommissioning phase.	 Health and safety aspects must be managed in accordance with the: MHSA, 1996 OHSA, 1993 OHSAS, 18001

i) Financial Provision

- (1) Determination of the amount of Financial Provision.
 - (a) Describe the closure objectives and the extent to which they have been aligned to the baseline environment described under the Regulation.

The decommissioning phase will entail the reinstatement of the processing area by removing the mining machinery from the site. Removal of the crushing and screening plant, containers, weighbridge and chemical toilet from the mining area, removal/levelling of all stockpiled material and the landscaping of the mining area to allow the replacement of stockpiled topsoil.

The reinstated area will be vegetated and invasive plant species will be controlled during a 12 months' aftercare period to address germination of problem plants in the area. The Applicant will comply with the minimum closure objectives as prescribed by DMRE.

(b) Confirm specifically that the environmental objectives in relation to closure have been consulted with landowner and interested and affected parties.

This report, the Draft Basic Assessment Report, includes all the environmental objectives in relation to closure and will be made available for perusal by the landowner, registered I&AP's and stakeholders over a 30-days commenting period. Comments received during this period will be included in the FBAR.

(c) Provide a rehabilitation plan that describes and shows the scale and aerial extent of the main mining activities, including the anticipated mining area at the time of closure.

The requested rehabilitation plan is attached as Appendix E.

(d) Explain why it can be confirmed that the rehabilitation plan is compatible with the closure objectives.

The decommissioning phase will entail the final rehabilitation of the mining site. Final landscaping, levelling and top dressing will be done. The rehabilitation of the mining area as indicated on the rehabilitation plan attached as Appendix E will comply with the minimum closure objectives as prescribed by DMRE and detailed below, and therefore is deemed to be compatible:

• Rehabilitation of the Excavated Area:

Implementing the following mitigation actions will lower the danger of unsloped and unrehabilitated sites posing a safety risk to be Low:

- The excavated area must serve as a final depositing area for the placement of overburden.
- Rocks and coarse material removed from the excavation must be dumped into the excavation.
- \circ $\,$ No waste may be permitted to be deposited in the excavations.
- Once overburden, rocks and coarse natural materials have been added to the excavation and it was profiled with acceptable contours and erosion control measures, the topsoil previously stored must be returned to its original depth over the area.
- If necessary, the area can be fertilized to hasten the establishment of flora. Should the site's natural vegetation not grow back within six months of its closure to spread the naturally existent flora in the area, the site could be seeded with a local or adapted indigenous seed mix. This area is seen to have low agricultural potential due to the rocky surface therefore the use of seed mixes should only be done after consultation with a qualified specialist with experience in the area as it might not apply.
- Where re-vegetation work will be done on the disturbed areas, only suitable crops, or locally indigenous, endemic vegetation must be used, and no "alien Plant" species are allowed.
- If a reasonable assessment indicates that the re-establishment of vegetation is unacceptably slow, the Regional Manager may require that the soil be analysed and any deleterious effects on the soil arising from the mining operation be corrected and the area be seeded with a vegetation seed mix to his or her specification.
- Rehabilitation of the Mining area:

Stockpiles will be removed during the decommissioning phase, the area ripped and the topsoil returned to its original depth to provide a growth medium. On completion of operations, all structures or objects shall be dealt with in accordance with section 44 of the Mineral and Petroleum Resources Development Act, 2002 (Act 28 of 2002):

- Where sites have been rendered devoid of vegetation/grass or where soils have been compacted owing to traffic, the surface shall be scarified or ripped.
- The site shall be seeded with a vegetation seed mix adapted to reflect the local indigenous flora.
- Photographs of the office sites and workshop, before and during the mining operation and after rehabilitation, shall be taken at selected fixed points and kept on record for the information of the Regional Manager.
- On completion of mining operations, the surface of these areas, if compacted due to hauling and dumping operations, shall be scarified and graded to an even surface condition. Where applicable / possible topsoil needs to be returned to its original depth over the area.
- Prior to replacing the topsoil, the material that was removed from these areas will be replaced in the same order as it originally occurred. The area shall then be fertilized if necessary to allow vegetation to establish rapidly. The site shall be seeded with a local, adapted indigenous seed mix.
- If a reasonable assessment indicates that the re-establishment of vegetation is unacceptably slow, the Regional Manager may require that the soil be analysed and any deleterious effects on the soil arising from the mining operation be corrected and the area be seeded with a seed mix to his or her specification.
- Final Rehabilitation:

Final rehabilitation of the surface area shall entail landscaping, levelling, maintenance, and clearing of invasive plant species. All equipment, plant and other items used during the mining period will be removed from site (section 44 of the MPRDA, 2002). Waste material of any description will be removed entirely from the mining area and disposed of at a recognized landfill facility. It will not be permitted to be buried or burned on the site. The management of invasive plant species will be done in a sporadic manner during the life of the mining activities. Species regarded as Category 1a and 1b invasive species in terms of NEM:BA (National Environmental Management: Biodiversity Act 10 of 2004 and regulations

applicable thereto) will be eradicated from the site. Final rehabilitation shall be completed within a period specified by the Regional Manager.

(e) Calculate and state the quantum of the financial provision required to manage and rehabilitate the environment in accordance with the applicable guideline.

The calculation of the quantum for financial provision was according to Section B of the working manual.

Mine type and saleable mineral by-product

According to Tables B.12, B.13 and B.14

Mine type	Aggregate
Saleable mineral by-product	None

Risk ranking

According to Tables B.12, B.13 and B.14

Primary risk ranking (either Table B.12 or B.13)	C (Low risk).
Revised risk ranking (B.14)	N/A

Environmental sensitivity of the mine area

According to Table B.4

Environmental sensitivity of the mine area	Low
--	-----

Level of information

According to Step 4.2:

Level of information available	Limited
--------------------------------	---------

Identify closure components.

According to Table B.5 and site-specific conditions

Component No.	No. Main description		Applicability of closure components (Circle Yes or No)	
1	Dismantling of processing plant and related structures (including overland conveyors and power lines)	-	NO	
2(A)	Demolition of steel buildings and structures	-	NO	
2(B)	Demolition of reinforced concrete buildings and structures	-	NO	
3	Rehabilitation of access roads	-	NO	
4(A)	Demolition and rehabilitation of electrified railway lines	-	NO	
4(B)	Demolition and rehabilitation of non-electrified railway lines	-	NO	
5	Demolition of housing and facilities	-	NO	
6	Opencast rehabilitation including final voids and ramps	YES		
7	Sealing of shafts, adits and inclines	-	NO	
8(A)	Rehabilitation of overburden and spoils	-	NO	
8(B)	Rehabilitation of processing waste deposits and evaporation ponds (basic, salt-producing)	-	NO	
8(C)	Rehabilitation of processing waste deposits and evaporation ponds (acidic, metal-rich)	-	NO	
9	Rehabilitation of subsided areas	-	NO	
10	General surface rehabilitation, including grassing of all denuded areas	YES	-	
11	River diversions	-	NO	
12	Fencing	-	NO	
13	Water management (Separating clean and dirty water, managing polluted water and managing the impact on groundwater)	-	NO	
14	2 to 3 years of maintenance and aftercare	YES		

Unit rates for closure components

According to Table B.6 master rates and multiplication factors for applicable closure components.

Component No.	Main description	Master rate	Multiplication factor
1	Dismantling of processing plant and related structures (including overland conveyors and power lines)	-	-
2(A)	Demolition of steel buildings and structures	-	-
2(B)	Demolition of reinforced concrete buildings and structures	-	-
3	Rehabilitation of access roads	-	-
4(A)	Demolition and rehabilitation of electrified railway lines	-	-
4(B)	Demolition and rehabilitation of non-electrified railway lines	-	-
5	Demolition of housing and facilities	-	-
6	Opencast rehabilitation including final voids and ramps	319 431	0.04
7	Sealing of shafts, adits and inclines	-	-
8(A)	Rehabilitation of overburden and spoils	-	-
8(B)	Rehabilitation of processing waste deposits and evaporation ponds (basic, salt-producing)	-	-
8(C)	Rehabilitation of processing waste deposits and evaporation ponds (acidic, metal-rich)		-
9	Rehabilitation of subsided areas	-	-
10	General surface rehabilitation, including grassing of all denuded areas		1.1
11	River diversions	-	-

Component No.	Main description	Master rate	Multiplication factor
12	Fencing	-	-
13	Water management (Separating clean and dirty water, managing polluted water and managing the impact on groundwater)	-	-
14	2 to 3 years of maintenance and aftercare	22 450	1.1

Determine weighting factors

According to Tables B.7 and B.8

Weighting factor 1: Nature of terrain/accessibility	1.1 (Undulating)
Weighting factor 2: Proximity to urban area where goods and services are to be supplied	1.05

Calculation of closure costs

Table B.10 Template for Level 2: "Rules-based" assessment of the quantum for financial provision

Table 33: Calculation of closure cost

CALCULATION OF THE QUANTUM							
Mine:	Ecowa Quarry (Pty) Ltd			Location:			
Evaluators:	Z Norval			Date:	21 June 2024		
No	Description	Unit	A Quantity	B Master rate	C Multiplication factor	D Weighting factor 1	E=A *B*C*D Amount (Rand)
			Step 4.5	Step 4.3	Step 4.3	Step 4.4	
	Dismontling of processing plant and related structures (including						
1	Dismantling of processing plant and related structures (including overland conveyors and power lines)	m²	0	22	1.00	1.1	R 0,00
2(A)	Demolition of steel buildings and structures	m²	0	305	1.00	1.1	R 0,00
2(B)	Demolition of reinforced concrete buildings and structures	m²	0	449	1.00	1.1	R 0,00
3	Rehabilitation of access roads	m²	0	55	1.00	1.1	R 0,00
4(A)	Demolition and rehabilitation of electrified railway lines	m	0	529	1.00	1.1	R 0,00
4(B)	Demolition and rehabilitations of non-electrified railway lines	m	0	289	1.00	1.1	R 0,00
5	Demolition of housing and/or administration facilities	m²	0	609	1.00	1.1	R 0,00
6	Opencast rehabilitation including final voids and ramps	ha	2	319431	0.04	1.1	R 28,109.93
7	Sealing of shaft, audits and inclines	m ³	0	164	1.00	1.1	R 0,00
8(A)	Rehabilitation of overburden and spoils	ha	0	212954	1.00	1.1	R 0,00
8(B)	Rehabilitation of processing waste deposits and evaporation ponds (basic, salt-producing waste)	ha	0	265230	1.00	1.1	R 0,00
8(C)	Rehabilitation of processing waste deposits and evaporation ponds (acidic, metal-rich waste)	ha	0	770354	0.51	1.1	R 0,00
9	Rehabilitation of subsided areas	ha	0	178317	1.00	1.1	R 0,00
10	General surface rehabilitation	ha	0.9	168695	1.00	1.1	R 167,008.05
10	River diversions	ha	0:0	168695	1.00	1.1	R 0,00

12	Fencing	m	0	192	1.00	1.1	R 0,00
13	Water Management	ha	0	64143	0.17	1.1	R 0,00
14	2 to 3 years of maintenance and aftercare	ha	2.9	22450	1.00	1.1	R 71,615.50
15(A)	Specialists study	Sum	0				R 0,00
15(B)	Specialists study	Sum	0				R 0,00
Sum of items 1	Sum of items 1 to 15 above				R 266,733.48		
Multiply Sum of 1-15 by Weighting factor 2 (Step 4.4)R13,336.67Sub Total 1			R 280,070.15				

1	Preliminary and General	6% of Subtotal 1 if Subtotal 1 <r100 000="" 000.00<="" th=""><th>R 16,804.21</th></r100>	R 16,804.21
		12% of Subtotal 1 if Subtotal 1 >R100 000 000.00	-
2	Contingency	10.0% of Subtotal 1	R 28,007.02
	•	Sub Total 2	
		(Subtotal 1 plus management and contingency)	R 324,881.38
		Vat (15%)	R 48,732.21
		GRAND TOTAL	
		(Subtotal 3 plus VAT)	R 373,613.58

The amount that will be necessary for the rehabilitation of damages caused by the operation, both sudden closures during the normal operation of the project and at final, planned closure gives a sum total of **R 373,613.58**

(f) Confirm that the financial provision will be provided as determined.

Herewith I, the person, whose name is stated below confirm that I am the person authorised to act as representative of the Applicant in terms of the resolution submitted with the application. I herewith confirm that the company will provide the amount that will be determined by the Regional Manager in accordance with the prescribed guidelines.

Mechanisms for monitoring compliance with and performance assessment against the environmental management programme and reporting thereon, including

- g) Monitoring of Impact Management Actions
- h) Monitoring and reporting frequency
- i) Responsible persons
- j) Time period for implementing impact management actions
- k) Mechanisms for monitoring compliance

S	OURCE ACTIVITY	IMPACTS REQUIRING MONITORING PROGRAMMES	FUNCTIONAL REQUIREMENTS FOR MONITORING	ROLES AND RESPONSIBILITIES (FOR THE EXECUTION OF THE MONITORING PROGRAMMES)	MONITORING AND REPORTING FREQUENCY AND TIME PERIODS FOR IMPLEMENTING IMPACT MANAGEMENT ACTIONS
•	Demarcation of site with visible beacons	Maintenance of beacons	• Visible beacons need to be placed at the corners of the mining area.	 <u>Role:</u> Site Manager to ensure day-to-day compliance with the guidelines as stipulated in the EMPR. Compliance to be monitored by the independent Environmental Control Officer during the annual environmental audit. <u>Responsibility:</u> Ensure beacons are in place throughout the life of the mine. 	 Daily compliance monitoring by site management.
•	Site establishment	 Visual Characteristics: Visual intrusion as a result of site establishment. 	 Minimize the visual impact of the activity on the surrounding environment through proper site management 	 <u>Role:</u> Site Manager to ensure day-to-day compliance with the guidelines as stipulated in the EMPR. 	Applicable throughout site establishment-, operational-, and decommissioning phases.Daily compliance monitoring by site management.

Table 34: Mechanisms for monitoring compliance with and performance assessment against the EMPR and reporting thereon.

SOURCE ACTIVITY	IMPACTS REQUIRING MONITORING PROGRAMMES	FUNCTIONAL REQUIREMENTS FOR MONITORING	ROLES AND RESPONSIBILITIES (FOR THE EXECUTION OF THE MONITORING PROGRAMMES)	MONITORING AND REPORTING FREQUENCY AND TIME PERIODS FOR IMPLEMENTING IMPACT MANAGEMENT ACTIONS
		and implementing good housekeeping practices.	 Compliance to be monitored by the independent Environmental Control Officer during the annual environmental audit. 	 Annual compliance monitoring of site by an Environmental Control Officer.
			 <u>Responsibility:</u> Contain mining to the boundaries of the permitted area. Ensure that the site have a neat appearance and is always kept in good condition. Limit vegetation removal, and only strip topsoil immediately prior to the use of a specific area. Rehabilitate and level the site upon closure to ensure that the visual impact on the aesthetic value of the area is kept to a minimum. 	
 Site establishment Crushing, screening, stockpiling and transporting material from site. Sloping and 	 <u>Geology and Soil:</u> Loss of topsoil and fertility during mining and stockpiling Loss of stockpiled material due to ineffective storm 	 Earthmoving equipment to reinstate mined-out areas. Cover crop to be established on reinstated areas. 	 <u>Role:</u> Site Manager to ensure day-to-day compliance with the guidelines as stipulated in the EMPR. Compliance to be monitored by the independent Environmental Control Officer during the annual environmental audit. 	 Applicable throughout site establishment-, operational-, and decommissioning phases. Daily compliance monitoring by site management. Annual compliance monitoring of site by an Environmental Control Officer.
landscaping upon closure of the mining area.	 Erosion of returned topsoil after rehabilitation . 	Erosion control infrastructure (if necessary)	 <u>Responsibility:</u> Strip and stockpile the upper 300 mm of the soil. Carefully manage and conserve the topsoil throughout the stockpiling and rehabilitation process. Ensure topsoil stripping, stockpiling and respreading is done in a systematic way. Plan mining in such a way that topsoil is stockpiled for the minimum possible time. 	

SOURCE ACTIVITY	IMPACTS REQUIRING MONITORING	FUNCTIONAL REQUIREMENTS FOR	ROLES AND RESPONSIBILITIES (FOR THE EXECUTION OF THE MONITORING	MONITORING AND REPORTING FREQUENCY AND TIME PERIODS FOR IMPLEMENTING
	PROGRAMMES	MONITORING	PROGRAMMES)	IMPACT MANAGEMENT ACTIONS
			Place topsoil heaps on a levelled area within	
			the mining footprint area. Do not stockpile	
			topsoil in undisturbed and inactive areas.	
			• Protect topsoil stockpiles against losses by	
			water and wind erosion. Position stockpiles so	
			as not to be vulnerable to erosion by wind and	
			water. Establishment of plants on the	
			stockpiles will help prevent erosion.	
			Ensure that topsoil heaps do not exceed 1.5 m	
			in order to preserve micro-organisms within	
			the topsoil, which can be lost due to	
			compaction and lack of oxygen.	
			• Keep temporary stockpiles free of invasive	
			plant species.	
			• Divert storm- and runoff water around the	
			mining area to prevent erosion.	
			Spread the topsoil evenly over the	
			rehabilitated area, to a depth of 300 mm, upon	
			closure of the site.	
			• Strive to re-instate topsoil at a time of the year	
			when vegetation cover can be established as	
			quickly as possible afterwards, to that erosion	
			of returned topsoil is minimized. The best time	
			of year is at the end of the rainy season.	
			• Plant and irrigate a cover crop immediately	
			after spreading topsoil to stabilise the soil and	
			protect it from erosion. Fertilise the cover crop	
			for optimum biomass production.	
			Rehabilitation extends until the first cover crop	
			is well established.	
			Monitor the rehabilitated area for erosion, and	
			appropriately stabilize if erosion do occur, for	
			at least 12 months after reinstatement.	
	Groundoover		Pole	Applicable throughout site establishment
Site establishment	<u>Groundcover:</u>	 Designated team to cut 	Role:	Applicable throughout site establishment-,
		or pull-out invasive plant		operational-, and decommissioning phases.

SOURCE ACTIVITY	IMPACTS REQUIRING MONITORING PROGRAMMES	FUNCTIONAL REQUIREMENTS FOR MONITORING	ROLES AND RESPONSIBILITIES (FOR THE EXECUTION OF THE MONITORING PROGRAMMES)	MONITORING AND REPORTING FREQUENCY AND TIME PERIODS FOR IMPLEMENTING IMPACT MANAGEMENT ACTIONS
 Screening, stockp and transport material from site. Sloping a landscaping up closure of the min area. 	 ng heaps and mining area with invader plant species. nd Infestateion of denuded areas with invader plant 	 species that germinated on site. Herbicide application equipment. 	 Site Manager to ensure day-to-day compliance with the guidelines as stipulated in the EMPR. Compliance to be monitored by the independent Environmental Control Officer during the annual environmental audit. 	 Daily compliance monitoring by site management. Annual compliance monitoring of site by an Environmental Control Officer.
	reinstated area with invader plant species.		 Implement an invasive plant species management plan to control all invasive plant species on site in terms of NEM:BA, 2004 and CARA, 1983. Keep all stockpiles (topsoil) free of invasive plant species. Control declared invader or exotic species on the rehabilitated areas. 	
 Site establishment Mining of aggregat 		• Toolbox talks to educate employees how to handle fauna that enter the work areas.	 <u>Role:</u> Site Manager to ensure day-to-day compliance with the guidelines as stipulated in the EMPR. Compliance to be monitored by the independent Environmental Control Officer during the annual environmental audit. <u>Responsibility:</u> Ensure no fauna is caught, killed, harmed, sold or played with. Instruct workers to report any animals that may be trapped in the working area. Ensure no snares are set or nests raided for 	 Applicable throughout site establishment-, and operational phases. Daily compliance monitoring by site management. Annual compliance monitoring of site by an Environmental Control Officer.

SOURCE ACTIVITY IMPACTS MONITOR PROGRA	RING REQUIREMENTS	S FOR (FOR THE EXECUTION PROGRAMMES)	OF THE MONITORING AND TIME P	AND REPORTING FREQUENCY ERIODS FOR IMPLEMENTING AGEMENT ACTIONS
 Site establishment Screening, stockpile, Dust 		suppression such as a Role: • Site Manager to compliance with the g the EMPR. hat clearly speed on the s. • Compliance to b independent Environ during the annual en Responsibility: • Control the liberat surrounding environt alia, straw, wa environmentally frier that contains no PCE • Ensure continuous suppression equip effectiveness in addr • Limit speed on the h prevent the generation • Minimise areas devo • Flatten and cover lo and windblown dust • Take weather cond upon commencement Limit operations duri reduce airborne dust • Ensure dust generat the National Dust Co R827 promulgated 2004 and ASTM D17	Applicable the operational-, and operational-, a	nroughout site establishment-, nd decommissioning phases. mpliance monitoring by site
			to minimize potential dust	

SOURCE ACTIVITY	IMPACTS REQUIRING MONITORING PROGRAMMES	FUNCTIONAL REQUIREMENTS FOR MONITORING	ROLES AND RESPONSIBILITIES (FOR THE EXECUTION OF THE MONITORING PROGRAMMES)	MONITORING AND REPORTING FREQUENCY AND TIME PERIODS FOR IMPLEMENTING IMPACT MANAGEMENT ACTIONS
 Site establishment Mining of aggregate Screening, stockpile, and transporting material from site. Sloping and landscaping upon closure of the mining area. 	 Noise Ambiance: Noise nuisance as a result of the mining activities. Noise nuisance as a result of the decomissiononig activities. 	Silencers fitted to all project related vehicles, and the use of vehicles that are in road worthy condition in terms of the National Road Traffic Act, 1996.	 <u>Role:</u> Site Manager to ensure day-to-day compliance with the guidelines as stipulated in the EMPR. Compliance to be monitored by the independent Environmental Control Officer during the annual environmental audit. <u>Responsibility:</u> Ensure that employees and staff conduct themselves in an acceptable manner while on site. No loud music may be permitted at the mining area. Ensure that all project related vehicles are equipped with silencers and maintained in a road worthy condition in terms of the National Road Traffic Act, 1996. Implement best practice measures to minimise potential noise impacts. Contract a qualified occupational hygienist to quarterly monitor and report on the personal noise exposure of the employees working at the mine. Monitoring must be in accordance with SANS 10083:2004 (Edition 5) sampling method as well as NEM:AQA 2004, SANS 10103:2008. 	 Applicable throughout site establishment-, operational-, and decommissioning phases. Daily compliance monitoring by site management. Annual compliance monitoring of site by an Environmental Control Officer.
 Mining of aggregate Screening, stockpile, and transporting material from site. 	 Waste Management: Soil contamination from hydrocarbon spills. 	Oil spill kit.Sealed drip trays.	 <u>Role:</u> Site Manager to ensure day-to-day compliance with the guidelines as stipulated in the EMPR. 	 Applicable throughout site establishment-, operational-, and decommissioning phases. Daily compliance monitoring by site management. Annual compliance monitoring of site by an Environmental Control Officer.

SOURCE ACTIVITY	IMPACTS REQUIRING MONITORING PROGRAMMES	FUNCTIONAL REQUIREMENTS FOR MONITORING	ROLES AND RESPONSIBILITIES (FOR THE EXECUTION OF THE MONITORING PROGRAMMES)	MONITORING AND REPORTING FREQUENCY AND TIME PERIODS FOR IMPLEMENTING IMPACT MANAGEMENT ACTIONS
Sloping and landscaping upon closure of the mining area.	 Programmes Potential impact assocaited with littering and hydrocarbon spills. Potential impact associated with litter left at the mining area. 		 Compliance to be monitored by the independent Environmental Control Officer during the annual environmental audit. <u>Responsibility:</u> Ensure regular vehicle maintenance, repairs and services take place in a demarcated service area of the permit holder. If emergency repairs are needed on equipment not able to move to the workshop / service area, drip trays must be present. All waste products must be disposed of in a 200-litre closed container/bin to be removed from the emergency service area to the workshop in order to ensure proper disposal. Provide ablution facilities in the form of a chemical toilet that is placed outside the 1:100-year floodline of any open water resource. Ensure the toilet is serviced at least once every two weeks for the duration of the mining activities. Ensure that the use of any temporary, chemical toilet facilities does not cause any pollution to water sources or pose a health hazard. In addition, ensure that no form of secondary pollution arise from the disposal of refuse or sewage from the temporary, chemical toilets. Address any pollution problems arising from the above immediately. Equip the diesel bowser with a drip tray if used on site. The nozzle of the bowser must rest in a sleeve to prevent dripping after refuelling. 	IMPACT MANAGEMENT ACTIONS
			drip trays.Keep a spill kit on site.	

SOURCE ACTIVITY	IMPACTS REQUIRING MONITORING PROGRAMMES	FUNCTIONAL REQUIREMENTS FOR MONITORING	ROLES AND RESPONSIBILITIES (FOR THE EXECUTION OF THE MONITORING PROGRAMMES)	MONITORING AND REPORTING FREQUENCY AND TIME PERIODS FOR IMPLEMENTING IMPACT MANAGEMENT ACTIONS
			 Collect any effluents containing oil, grease or other industrial substances in a suitable receptacle and removed from the site, either for resale or for appropriate disposal at a recognized facility. Collect the contaminated soil from spillage that occurred, such as oil or diesel leaking from a burst pipe, within the first hour of occurrence, in a suitable receptacle and removed from the site, either for resale or for appropriate disposal at a recognized facility. File proof. Compile a waste management plan and implement it on site. The plan must focus on the waste hierarchy of the NEM:WA. Contain general waste in marked, sealable, refuse bins placed at a designated area and remove waste from the mining area to a recognised general waste landfill site. Prevent the burning or burying of waste on site. Report any significant spillage of chemicals, fuels etc. during the lifespan of the mining activities to the Department of Water and Sanitation and other relevant authorities. Park the machinery at the mining area with drip trays placed underneath stationary vehicles. 	
Mining of aggregate	 Potential impact on areas/infrastructure of heritage or cultural concern. 	• Contact number of an archaeologist that can be contacted when a discovery is made on site.	 <u>Role:</u> Site Manager to ensure day-to-day compliance with the guidelines as stipulated in the EMPR. Compliance to be monitored by the independent Environmental Control Officer during the annual environmental audit. 	 Applicable throughout site establishment-, operational-, and decommissioning phases. Daily compliance monitoring by site management. Annual compliance monitoring of site by an Environmental Control Officer.

SOURCE ACTIVITY	IMPACTS REQUIRING MONITORING PROGRAMMES	FUNCTIONAL REQUIREMENTS FOR MONITORING	ROLES AND RESPONSIBILITIES (FOR THE EXECUTION OF THE MONITORING PROGRAMMES)	MONITORING AND REPORTING FREQUENCY AND TIME PERIODS FOR IMPLEMENTING IMPACT MANAGEMENT ACTIONS
			 Responsibility: Confine all mining to the development footprint area. Implement the following change find procedure when discoveries are made on site: If during the pre-construction phase, construction, operations or closure phases of this project, any person employed by the developer, one of its subsidiaries, contractors and subcontractors, or service provider, finds any artefact of cultural significance or heritage site, this person must cease work at the site of the find and report this find to their immediate supervisor, and through their supervisor to the senior on-site manager. It is the responsibility of the senior on-site Manager to make an initial assessment of the work stoppage in that area. The senior on-site Manager will inform the ECO of the chance find and its immediate impact on operations. The ECO will then contact a professional archaeologist for an assessment of the finds who will notify SAHRA. Work may only continue once the go-ahead was issued by SAHRA. 	
 Crushing, screening, stockpiling and transporting material from site. Mining of aggregate . 	 Hydrology: Storm water management Loss of the unnamed tributary due to extension/construction of access road. 	• Storm water management structures such as berms to direct storm- and runoff water around the stockpiled topsoil area (when needed).	 <u>Role:</u> Site Manager to ensure day-to-day compliance with the guidelines as stipulated in the EMPR. Compliance to be monitored by the independent Environmental Control Officer during the annual environmental audit. 	 Applicable throughout site establishment-, operational-, and decommissioning phases. Daily compliance monitoring by site management. Annual compliance monitoring of site by an Environmental Control Officer.

SOURCE ACTIVITY	IMPACTS REQUIRING MONITORING PROGRAMMES	FUNCTIONAL REQUIREMENTS FOR MONITORING	ROLES AND RESPONSIBILITIES (FOR THE EXECUTION OF THE MONITORING PROGRAMMES)	MONITORING AND REPORTING FREQUENCY AND TIME PERIODS FOR IMPLEMENTING IMPACT MANAGEMENT ACTIONS
		Water use licence issued by the DWS.	 Adhere to the specifications of the water use licence for the duration of the mining operation. <u>Responsibility:</u> Divert storm water around the topsoil heaps to prevent erosion. Conduct activity in terms of the Best Practice Guidelines for small-scale mining as developed by DWS. 	
Screening, stockpile, and transporting material from site.	 Existing Infrastructure: Deterioration of the access road to the mining area. Overloading of trucks having an impact on the public roads. 	Grader to restore the road surface when needed.	 <u>Role:</u> Site Manager to ensure day-to-day compliance with the guidelines as stipulated in the EMPR. Compliance to be monitored by the independent Environmental Control Officer during the annual environmental audit. <u>Responsibility:</u> Divert storm water around the access road to prevent erosion. Restrict vehicular movement to the existing access road to prevent crisscrossing of tracks through undisturbed and inactive areas. Repair rutting and erosion of the access road caused as a direct result of the mining activities. Prevent the overloading of the truck, and file proof of load weights for auditing purposes. 	 Applicable throughout operational phases. Daily compliance monitoring by site management. Annual compliance monitoring of site by an Environmental Control Officer.
Site establishment.Mining of aggregate .	 Potential health and safety risks to employees. 	 Stocked first aid box. Level 1 certified first aider. 	 <u>Role:</u> Site Manager to ensure day-to-day compliance with the guidelines as stipulated in the EMPR. 	Applicable throughout operational-, and decommissioning phases.Daily compliance monitoring by site management.

SOURCE ACTIVITY	IMPACTS REQUIRING	FUNCTIONAL	ROLES AND RESPONSIBILITIES	MONITORING AND REPORTING FREQUENCY
	MONITORING	REQUIREMENTS FOR	(FOR THE EXECUTION OF THE MONITORING	AND TIME PERIODS FOR IMPLEMENTING
	PROGRAMMES	MONITORING	PROGRAMMES)	IMPACT MANAGEMENT ACTIONS
			Compliance to be monitored by the	 Annual compliance monitoring of site by an
• Crushing, screening,		All appointments in terms	independent Environmental Control Officer	Environmental Control Officer.
stockpiling and		of the Mine Health and	during the annual environmental audit.	
transporting material		Safety Act, 1996.		
from site.		-	Responsibility:	
			Ensure adequate ablution facilities and water	
Sloping and			for human consumption is daily available on	
landscaping upon			site.	
closure of the mining			• Ensure that workers have access to the	
area.			correct PPE as required by law.	
			• Manage all operations in compliance with the	
			Mine Health and Safety Act, 1996 (Act No 29	
			of 1996).	

I) Indicate the frequency of the submission of the performance assessment/environmental audit report.

The Environmental Audit Report in accordance with Appendix 7 as prescribed in Regulation 34 of the EIA Regulations, 2014 (as amended) will annually be submitted to DMRE for compliance monitoring purposes or in accordance with the time period stipulated by the Environmental Authorisation.

m) Environmental Awareness Plan

i) Manner in which the applicant intends to inform his or her employees of any environmental risk which may result from their work.

Once the Applicant received the mining permit and may commence with the proposed activity, a copy of the Environmental Management Programme will be handed to the site manager for his perusal. Issues such as the mining boundaries, fire principals and waste handling will be discussed.

An induction meeting will be held with all the site workers to inform them of the Basic Rules of Conduct regarding the environment.

ii) Manner in which risk will be dealt with in order to avoid pollution or the degradation of the environment.

The operations manager must ensure that he/she understands the EMPR document and its requirement and commitments before any mining takes place. An Environmental Control Officer needs to check compliance of the mining activity to the management programmes described in the EMPR.

The following list represents the basic steps towards environmental awareness, which all participants in this project must consider whilst carrying out their tasks.

• Site Management:

- Stay within boundaries of site do not enter adjacent properties.
- Keep tools and material properly stored.
- Smoke only in designated areas.
- Use toilets provided report full or leaking toilets.

Water Management and Erosion:

- Check that rainwater flows around work areas and are not contaminated.
- Report any erosion.
- $\circ~$ Check that dirty water is kept from clean water.

• Waste Management:

- Take care of your own waste
- Keep waste separate into labelled containers report full bins.
- o Place waste in containers and always close lid.
- o Don't burn waste.
- Pick-up any litter laying around.

Hazardous Waste Management (Petrol, Oil, Diesel, Grease)

- Never mix general waste with hazardous waste.
- Use only sealed, non-leaking containers.
- $_{\odot}\,$ Keep all containers closed and store only in approved areas.
- $\circ~$ Always put drip trays under vehicles and machinery.
- Empty drip trays after rain.
- Stop leaks and spills, if safe:
 - ✓ Keep spilled liquids moving away.
 - ✓ Immediately report the spill to the site manager/supervision.
 - ✓ Locate spill kit/supplies and use to clean-up, if safe.
 - ✓ Place spill clean-up wastes in proper containers.
 - ✓ Label containers and move to approved storage area.

• Discoveries:

- Stop work immediately.
- o Notify site manager/supervisor.
- Includes archaeological finds, cultural artefacts, contaminated water, pipes, containers, tanks and drums, any buried structures.

<u>Air Quality:</u>

- $\circ~$ Wear protection when working in very dusty areas.
- Implement dust control measures:
 - \checkmark Water all roads and work areas.

- ✓ Minimize handling of material.
- ✓ Obey speed limit and cover trucks.

Driving and Noise:

- Use only approved access roads.
- o Respect speed limits.
- Only use turn-around areas no crisscrossing through undisturbed and inactive areas.
- Avoid unnecessary loud noises.
- Report or repair noisy vehicles.

Vegetation and Animal life:

- $\circ~$ Do not remove any plants or trees without approval of the site manager.
- Do not collect fire wood.
- Do not catch, kill, harm, sell or play with any animal, reptile, bird or amphibian on site.
- Report any animal trapped in the work area.
- $\circ~$ Do not set snares or raid nests for eggs or young.

Fire Management:

- $\circ~$ Do not light any fires on site, unless contained in a drum at demarcated area.
- Put cigarette butts in a rubbish bin.
- Do not smoke near gas, paints or petrol.
- $\circ\;$ Know the position of firefighting equipment.
- Report all fires.
- o Don't burn waste or vegetation.

n) Specific information required by the Competent Authority

(Among others, confirm that the financial provision will be reviewed annually)

The Applicant undertakes to annually review and update the financial provision calculation, upon which it will be submitted to DMRE for review and approved as being sufficient to cover the environmental liability at the time and for closure of the mine at that time.

2. UNDERTAKING

I, Zoë Norval (the EAP), herewith confirms

- a) the correctness of the information provided in the reports
- b) the inclusion of comments and inputs from stakeholders and I&AP's
- c) the inclusion of inputs and recommendations from the specialist reports where relevant, **X** and

Х

Х

d) that the information provided by the EAP to interested and affected parties and any response by the EAP to comments or inputs made by interested and affected parties are correctly reflected herein



Signature of the environmental assessment practitioner:

Greenmined Environmental (Pty) Ltd

Name of Company:

24 June 2024

Date:

- I, Sonette Smit (Reviewer), herewith confirms
- e) the correctness of the information provided in the reports
- f) the inclusion of comments and inputs from stakeholders and I&AP's
- g) the inclusion of inputs and recommendations from the specialist reports where relevant, **X** and

Х

Х

h) that the information provided by the EAP to interested and affected parties and any response by the EAP to comments or inputs made by interested and affected parties are correctly reflected herein

Signature of the environmental assessment practitioner:

Greenmined Environmental (Pty) Ltd

Name of Company:

27 June 2024

Date:

-END-